Appendix G3 LAX SPECIFIC PLAN AMENDMENT STUDY

Hazardous Materials

July 2012

Prepared for:

Los Angeles World Airports One World Way Los Angeles, California 90045

Prepared by:

CDM 111 Academy, Suite 150 Irvine, CA 92617

Attachments

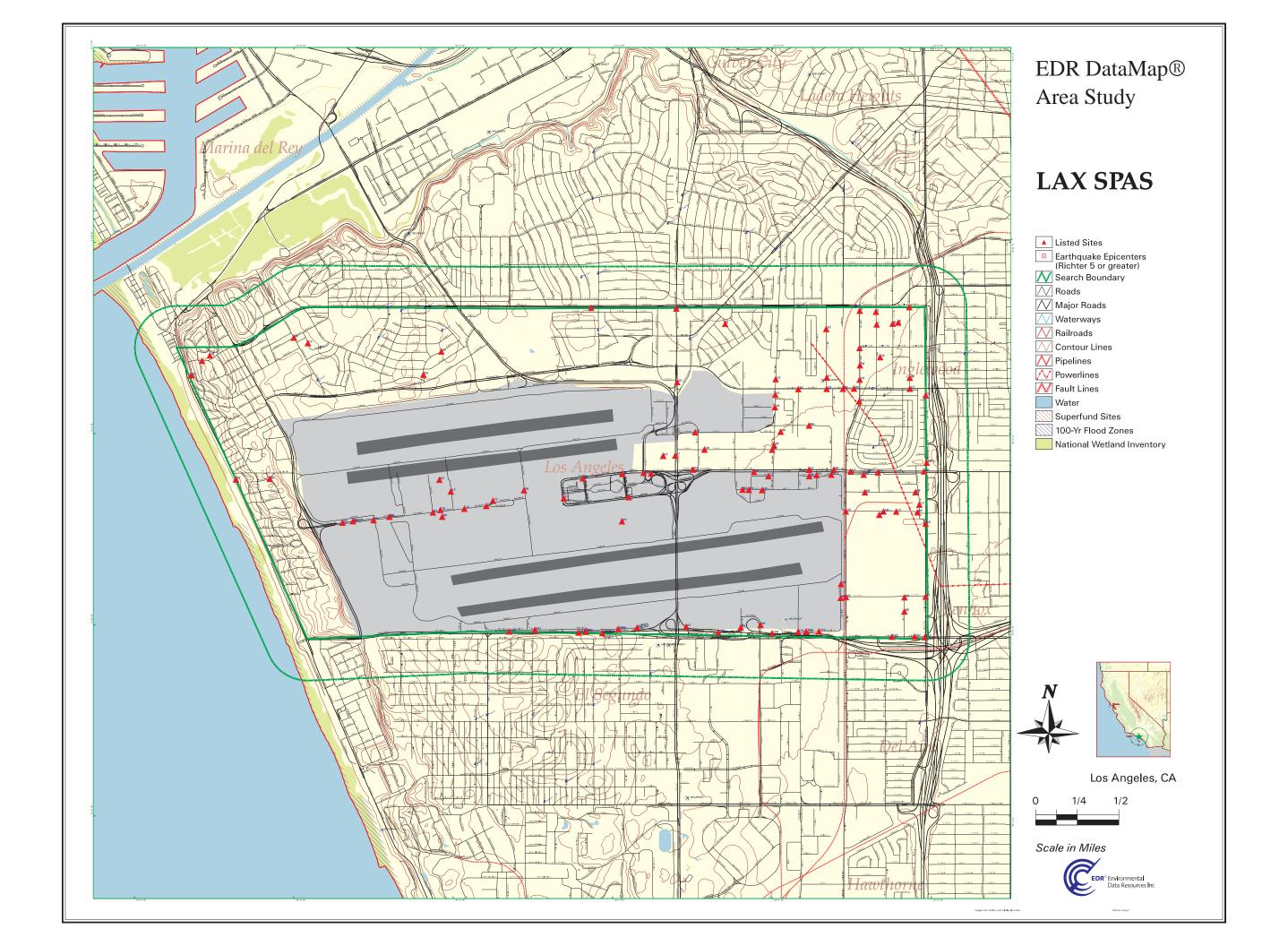
Attachment 1 EDR Report

List of Figures

Figure 1 EDR Map

Table of Contents (continued	<u>)</u>		
This page intentionally left blank.			

Figure 1 EDR Map



Attachment 1 EDR Report

LAX SPAS

Los Angeles, CA 90045

Inquiry Number: 3139641.1s August 09, 2011

EDR DataMap™ Area Study



Thank you for your business. ase contact EDR at 1-800-352-0050

Disclaimer - Copyright and Trademark Notice

Disclaimer - Copyright and Trademark Notice

This Report contains certain information obtained from a variety of public and other sources reasonably available to Environmental Data Resources, Inc. It cannot be concluded from this Report that coverage information for the target and surrounding properties does not exist from other sources. Now MARRART EXPRESSED OR MILE ID. IS MADE WINT SOURCES IN CONSECTION WITH THIS REPORT, ENVIRONMENTAL MERCHANTABILITY OR FITNESS FOR A PARTICULAR USE OR PURPOSE. ALL RISK IS ASSUMED BY THE USER. IN NO EVENT SHALL ENVIRONMENTAL DATA RESOURCES, INC. BEL LIABLE TO ANYONE, WHETHER ARISING OUT OF ERRORS OR MOSSIONS, NEGLIGENCE, ACCIDENT OR ANY OTHER CAUSE, FOR ANY LOSS OF DAMAGE, INCLIDING, WITHOUT LIMITATION, SPECIAL, INCIDENTAL, MICHESTAL MERCHANTABILITY OR FITNESS FOR A PARTICULAR USE OR PURPOSE. ALL RISK IS ASSUMED BY THE USER. IN NO EVENT SHALL EXPRESSED OR THE ANYONE WITHOUT LIMITATION, SPECIAL, INCIDENTAL MICHESTAL MICHESTAL MICHESTAL MICHESTAL WITHOUT CONTROL OF ERRORS OR MISSIONS, NEGLIGENCE, ACCIDENT OR ANY OTHER CAUSE, FOR ANY LOSS OF DAMAGE, INCLUDING, WITHOUT LIMITATION, SPECIAL, INCIDENTAL MICHESTAL MICHEST

Copyright 2006 by Environmental Data Resources, Inc. All rights reserved. Reproduction in any media or format, in whole or in part, of any report or map of Environmental Data Resources, Inc., or its affiliates, is prohibited without prior written permission. EDR and its logos (including Sandon and Sandon Map) are trademarks of Environmental Data Resources, Inc. or its affiliates. All other trademarks used herein are the property of their respective owners.

EXECUTIVE SUMMARY

TARGET PROPERTY INFORMATION

ADDRESS

LOS ANGELES, CA 90045 LOS ANGELES, CA 90045

DATABASES WITH NO MAPPED SITES

No mapped sites were found in EDR's search of available ("reasonably ascertainable ") government records within the requested search area for the following databases:

FEDERAL RECORDS

STATE AND LOCAL RECORDS

HIST Cal-Sites. Historical Calsites Database
SCH. School Property Evaluation Program
Toxic Pits. Toxic Pits Cleanup Act Sites
MCS. Military Cleanup Sites Listing
VCP. Voluntary Cleanup Program Properties

INDIAN LUST......Leaking Underground Storage Tanks on Indian Land INDIAN VCP......Voluntary Cleanup Priority Listing

SURROUNDING SITES: SEARCH RESULTS

Surrounding sites were identified

Page numbers and map identification numbers refer to the EDR Radius Map report where detailed data on individual sites can be reviewed.

Sites listed in bold italics are in multiple databases.

Unmappable (orphan) sites are not considered in the foregoing analysis.

TC3139641.1s EXECUTIVE SUMMARY 1

EXECUTIVE SUMMARY

FEDERAL RECORDS

FEDERAL RECORDS

CERCLIS: The Comprehensive Environmental Response, Compensation and Liability Information System contains data on potentially hazardous waste sites that have been reported to the USEPA by states, municipalities, private companies and private persons, pursuant to Section 103 of the Comprehensive Environmental Response, Compensation and Liability Act (CERCLA), CERCLIS contains sites which are either proposed to or on the National Priorities List (NPL) and sites which are in the screening and assessment phase for possible inclusion on the NPL.

A review of the CERCLIS list, as provided by EDR, and dated 02/25/2011 has revealed that there is 1 CERCLIS site within the searched area.

Site	Address	Map ID	Page
TRANSPORTATION SECURITY ADMINI	5757 W. CENTURY BLVD	46	138

CORRACTS: CORRACTS is a list of handlers with RCRA Corrective Action Activity. This report shows which nationally-defined corrective action core events have occurred for every handler that has had corrective action activity.

A review of the CORRACTS list, as provided by EDR, and dated 03/09/2011 has revealed that there are 3 CORRACTS sites within the searched area.

Site	Address	Map ID	Page
TTM PRINTED CIRCUIT GROUP INC	8636 AVIATION BL	4	6
RHO-CHEM CORP	425 ISIS AVE	7	20
FANSTEEL PRECISION SHEET METAL	5235 W 104TH ST	80	229

ERNS: The Emergency Response Notification System records and stores information on reported releases of oil and hazardous substances. The source of this database is the U.S. EPA.

A review of the ERNS list, as provided by EDR, and dated 04/05/2011 has revealed that there are 88 ERNS sites within the searched area.

Site	Address	Map ID	Pag
INTERSECTION / MANCHESTER AND	INTERSECTION / MANCHEST	2	4
INTERSECTION / MANCHESTER AND	INTERSECTION / MANCHEST	2	4
STATION 2365 8600 AVIATION	STATION 2365 8600 AVIAT	6	11
UNOCAL SERVICE STATION 8600 AV	UNOCAL SERVICE STATION	6	12
SERVICE STATION 2365 8600 AVIA	SERVICE STATION 2365 86	6	12
SERVICE STATION 2365 8600 AVIA	SERVICE STATION 2365 86	6	12
431 SOUTH ISIS AVE	431 SOUTH ISIS AVE	7	15
425 ISIS AVE.	425 ISIS AVE.	7	17
425 ISIS AVE	425 ISIS AVE	7	17
425 ISIS AVE	425 ISIS AVE	7	17
425 ISIS AVE	425 ISIS AVE	7	18
425 ISI AVE	425 ISI AVE	7	18
425 ISIS AVE	425 ISIS AVE	7	18
425 ISIS AVE	425 ISIS AVE	7	20
425 ISIS AVE	425 ISIS AVE	7	20
RHO CHEM	RHO CHEM	7	20
425 ISIS AVENUE	425 ISIS AVENUE	7	20

TC3139641.1s EXECUTIVE SUMMARY 2

Site	Address	Map ID	Page
8732 BLERIOT AVE	8732 BLERIOT AVE	9	41
FALMOUTH AVE & REDLANDS ST	FALMOUTH AVE & REDLANDS	11	44
7800 PASEO DEL RAY	7800 PASEO DEL RAY	12	44
7263 WEST 90TH STREET	7263 WEST 90TH STREET	14	48
640 ISIS	640 ISIS	16	50
9110 SOUTH RAYFORD DRIVE	9110 SOUTH RAYFORD DRIV	19	54
7341 VISTA DEL MAR LANE	7341 VISTA DEL MAR LANE	20	55
901 ARBOR VITAE	901 ARBOR VITAE	27	84
5630 ARBORVITAE ST 6221 W 96TH STREET	5630 ARBORVITAE ST 6221 W 96TH STREET	29 37	91 117
9775 AIRPORT BLVD	9775 AIRPORT BI VD	37	117
9851 SEPULVADA BLVD 1ST FLOOR	9851 SEPUI VADA BI VD 1ST	42	133
GATE 119 - LAX	GATE 119 - LAX	45	135
GATE 123 LAX AIRPORT	GATE 123 LAX AIRPORT	45	135
LAX AIRPORT, GATE 123	LAX AIRPORT, GATE 123	45	135
RUNWAY 25 RIGHT AT LAX	RUNWAY 25 RIGHT AT LAX	45	135
FEDERAL EXPRESS LAX HUB	FEDERAL EXPRESS LAX HUB	45	136
LAX SERVICE RD POST 2	LAX SERVICE RD POST 2	45	136
FEDERAL EXPRESS LAX HUB 5927 W	FEDERAL EXPRESS LAX HUB	45	136
AREA-10 HANGER/DELTA LAX	AREA-10 HANGER/DELTA LA	45	136
GATE 105 AT LAX TERMINAL	GATE 105 AT LAX TERMINA	45	136
EASTERN REFUELING AREA/@ LAX.	EASTERN REFUELING AREA/	45	137
TAXIWAY A2 SPOT 6 LAX	TAXIWAY A2 SPOT 6 LAX	45	137
ICC SPOT TEN LAX AIRPORT	ICC SPOT TEN LAX AIRPOR	45	137
PAC OCEAN/END LAX RUNWAY TO S.	PAC OCEAN/END LAX RUNWA	45	137
LAX AIRPORT/TAXIWAY:K-32	LAX AIRPORT/TAXIWAY:K-3	45 45	137 138
LAX, SATELLITE-3, GATE-34 10MI OFFSHORE/270 DEGREES FROM	LAX, SATELLITE-3, GATE-3 10MI OFFSHORE/270 DEGRE	45 45	138
5552 WEST CENTURY BLVD. SERVIC	5552 WEST CENTURY BLVD	45	141
1 WORLD WAY	1 WORLD WAY	47 51	164
5700 W CENTURY BLVD	5700 W. CENTURY BLVD.	53	171
5758 CENTURY BI VD	5758 CENTURY BLVD	58	176
LOS ANGELES AIRPORT, SATELLITE	LOS ANGELES AIRPORT, SA	62	183
LOS ANGELES INTERNATIONAL AIRP	LOS ANGELES INTERNATION	62	183
LOS ANGELES INTERNATIONAL AIRP	LOS ANGELES INTERNATION	62	183
FEDERAL EXPRESS HUB L.A. INTL	FEDERAL EXPRESS HUB L.A	62	183
TWA GATE 31/LOS ANGELES INTL A	TWA GATE 31/LOS ANGELES	62	183
LOS ANGLES INTERNATIONAL AIRPO	LOS ANGLES INTERNATIONA	62	184
ADJACENT TO TERMINAL 2 LA INTL	ADJACENT TO TERMINAL 2	62	184
LOS ANGELES AIRPORT	LOS ANGELES AIRPORT	62	184
LOS ANGELES INT'L AIRPORT GATE	LOS ANGELES INT'L AIRPO	62	184
LOS ANGELES INT'L AIRPORT GATE USCG SUPPORT CENTER SAN PEDRO	LOS ANGELES INT'L AIRPO USCG SUPPORT CENTER SAN	62 67	184
700 WORLD WAY LAX - TERMINAL #	700 WORLD WAY LAX - TER	71	194 198
7001 WORLD WAY LAX - TERMINAL # 7001 WORLD WAY WEST/GATE 121	7001 WORLD WAY LAX - TER 7001 WORLD WAY WEST/GAT	71	198
7001 WORLD WAY WEST/GATE 121 7001 WORLD WAY WEST	7001 WORLD WAY WEST	72	211
7001 WORLD WAY WEST	7001 WORLD WAY WEST	75	211
7001 WORLD WAY WEST	7001 WORLD WAY WEST	75	213
7001 WORLD WAY WEST (IN HANGER	7001 WORLD WAY WEST (IN	75	213
5341 W 104 TH ST	5341 W 104 TH ST	77	221
5220 W. 104 TH STREET	5220 W. 104 TH STREET	80	230
9900 LAX FUEL ROAD	9900 LAX FUEL ROAD	81	231
9900 LAX FUEL ROAD	9900 LAX FUEL ROAD	81	233
9900 LAXFUEL RD	9900 LAXFUEL RD	81	237
9900 LAXFUEL RD	9900 LAXFUEL RD	81	238
9900 LAXFUEL RD	9900 LAXFUEL RD	81	238

TC3139641.1s EXECUTIVE SUMMARY 3

EXECUTIVE SUMMARY

Site	Address	Map ID	Page
Not reported	5927 WEST IMPERIAL HIGH	96	275
Not reported	5927 WEST IMPERIAL HWY	96	275
Not reported	5927 WEST IMPERIAL HIGH	96	276
Not reported	5927 WEST IMPERIAL HIGH	96	276
Not reported	5927 W IMPERIAL HWY	96	276
Not reported	5927 WEST IMPERIAL HIGH	96	276
Not reported	5927 WEST IMPERIAL HIGH	96	276
Not reported	5927 W IMPERIAL HIGHWAY	96	277
Not reported	5927 WEST IMPERIAL HIGH	96	277
Not reported	5927 WEST IMPERIAL HIGH	96	277
Not reported	5927 WEST IMPERIAL HIGH	96	277
Not reported	5927 W IMPERIAL HIGHWA	96	277
Not reported	5927 W. IMPERIAL HIGHWA	96	278
	5927 WEST IMPERIAL HIGH	96	278
Not reported	5927 WEST IMPERIAL HIGH 5927 WEST IMPERIAL HIGH		278
Not reported		96	
Not reported	5927 WEST IMPERIAL HIGH	96	278
Not reported	5927 WEST IMPERIAL HIGH	96	278
Not reported	5927 WEST IMPERIAL HIGH	96	279
Not reported	5927 W IMPERIAL HIGHWAY	96	279
5927 W. IMPERIAL HWY	5927 W. IMPERIAL HWY	96	279
Not reported	5927 W IMPERIAL HWY	96	279
5927 W IMPERIAL HWY	5927 W IMPERIAL HWY	96	279
Not reported	5927 WEST IMPERIAL HIGH	96	280
Not reported	5927 WEST IMPERIAL HWY	96	280
Not reported	5927 W IMPERIAL HWY	96	280
Not reported	5927 W IMPERIAL HIGHWAY	96	280
Not reported	5927 WEST IMPERIAL HIGH	96	280
Not reported	5927 W IMPERIAL HIGHWAY	96	281
Not reported	5927 W IMPERIAL HWY	96	281
Not reported	5927 WEST IMPERIAL HIGH	96	281
Not reported	5927 WEST IMPERIAL HIGH	96	281
Not reported	5927 WEST IMPERIAL HIGH	96	281
	5927 WEST IMPERIAL HIGH 5927 W IMPERIAL HWY	96	281
5927 W IMPERIAL HWY			
Not reported	5927 W IMPERIAL HWY	96	282
Not reported	5927 W IMPERIAL HIGHWAY	96	282
5927 W IMPERIAL HWY	5927 W IMPERIAL HWY	96	282
Not reported	5927 IMPERIAL HWY	96	282
5927 W IMPERIAL HWY	5927 W IMPERIAL HWY	96	283
5927 W IMPERIAL HWY	5927 W IMPERIAL HWY	96	283
5927 W IMPERIAL HWY	5927 W IMPERIAL HWY	96	283
Not reported	5927 W IMPERIAL HWY	96	283
Not reported	5927 W IMPERIAL HWY	96	283
Not reported	5927 WEST IMPERIAL HWY	96	284
Not reported	5927 W IMPERIAL HIGHWAY	96	284
Not reported	5927 WEST IMPERIAL HIGH	96	284
Not reported	5927 W IMPERIAL HWY	96	284
Not reported	5927 W IMPERIAL HIGHWAY	96	284
Not reported	5927 WEST IMPERIAL HIGHWAY	96	285
			285
Not reported	5927 W IMPERIAL HIGHWAY	96	
Not reported	5927 W IMPERIAL HWY	96	285
Not reported	5927 W. IMPERIAL HWY	96	285
Not reported	5927 WEST IMPERIAL HIGH	96	285
Not reported	5927 WEST IMPERIAL HWY	96	286
Not reported	5927 W IMPERIAL HWY	96	286
Not reported	5927 WEST IMPERIAL HIGH	96	286
Not reported	5927 WEST IMPERIAL HWY	96	286

TC3139641.1s EXECUTIVE SUMMARY 5

EXECUTIVE SUMMARY

Site	Address	IMAP ID	raye
9900 LAXFUEL RD	9900 LAXFUEL RD	81	238
9900 LAXFUEL RD	9900 LAXFUEL RD	81	240
9900 LAXFUEL RD	9900 LAXFUEL RD	81	240
7300 WORLD WAY WEST	7300 WORLD WAY WEST	85	253
7300 WORLD WAY WEST	7300 WORLD WAY WEST	85	256
7401 WORLD WAY WEST	7401 WORLD WAY WEST	86	256
7401 WORLD WAY WEST	7401 WORLD WAY WEST	86	259
7401 WORLD WAY WEST	7401 WORLD WAY WEST	86	259
11101 S AVIATION BLVD	11101 S AVIATION BLVD	94	272
6555 W IMPERIAL HWY	6555 W IMPERIAL HWY	100	312
5721 W. IMPERIAL HWY	5721 W. IMPERIAL HWY	102	321
5761 W IMPERIAL HWY LAX AIRPOR	5761 W IMPERIAL HWY LAX	102	325
5761 W IMPERIAL HWY LAX AIRPOR	5761 W IMPERIAL HWY LAX	102	325
5761 WEST IMPERIAL HWY	5761 WEST IMPERIAL HWY	102	325
5811 IMPERIAL HWY	5811 IMPERIAL HWY	104	325

HMIRS: The Hazardous Materials Incident Report System contains hazardous material spill incidents reported to the Department of Transportation. The source of this database is the U.S. EPA.

A review of the HMIRS list, as provided by EDR, and dated 12/31/2010 has revealed that there are 196 HMIRS sites within the searched area.

Site	Address	Map ID	Page
Not reported	5500 WEST CENTURY BLVD	55	174
Not reported	5500 WEST CENTURY BLVD	55	174
Not reported	5500 WEST CENTURY BLVD	55	175
Not reported	5500 WEST CENTURY BLVD	55	175
Not reported	5500 W CENTURY BLVD	55	175
Not reported	5500 WEST CENTURY BLVD	55	175
Not reported	5500 W CENTURY BLVD	55	175
Not reported	5500 WEST CENTURY BLVD	55	176
Not reported	5628 W CENTURY BLVD	56	176
Not reported	5628 W CENTURY BLVD	56	176
Not reported	5932 W CENTURY BLVD	57	176
300 WORLD WAY	300 WORLD WAY	59	177
Not reported	300 WORLD WAY TERMINAL	59	178
Not reported	5950 AVION DR	65	193
Not reported	5950 AVION DR	65	193
400 WORLD WAY WEST	400 WORLD WAY WEST	70	196
400 WORLD WAY LAX	400 WORLD WAY LAX	70	196
Not reported	400 WORLD WAY	70	196
Not reported	400 WORLD WAY	70	196
400 WORLD WAY LOS ANGELES CA	400 WORLD WAY LOS ANGEL	70	197
Not reported	10501 LA CIENEGA	89	269
11001 AVIATION BLVD. LA CA	11001 AVIATION BLVD. LA	90	269
Not reported	11101 AVIATION AVE	92	270
Not reported	11221 S HINDRY AVE	95	272
Not reported	5927 WEST IMPERIAL HIGH	96	274
Not reported	5927 WEST IMPERIAL HWY	96	274
Not reported	5927 WEST IMPERIAL HIGH	96	274
Not reported	5927 IMPERIAL HWY	96	275
Not reported	5927 W IMPERIAL HWY	96	275
Not reported	5927 WEST IMPERIAL HIGH	96	275

EXECUTIVE SUMMARY

Site	Address	Map ID	Page
Not reported	5927 WEST IMPERIAL HWY	96	286
Not reported	5927 WEST IMPERIAL HIGH	96	287
Not reported	5927 IMPERIAL HWY	96	287
Not reported	5927 WEST IMPERIAL HIGH	96	287
Not reported	5927 W IMPERIAL HWY	96	287
5927 W IMPERIAL HWY	5927 W IMPERIAL HWY	96	287
5927 W IMPERIAL HWY	5927 W IMPERIAL HWY	96	288
5927 W IMPERIAL HWY	5927 W IMPERIAL HWY	96	288
Not reported	5927 WEST IMPERIAL HIGH	96	288
5927 W IMPERIAL HWY	5927 W IMPERIAL HWY	96	288
5927 W IMPERIAL HWY	5927 W IMPERIAL HWY	96	288
5927 W IMPERIAL HWY	5927 W IMPERIAL HWY	96	289
5927 W IMPERIAL HWY	5927 W IMPERIAL HWY	96	289
5927 W. IMPERIAL HIGHWAY	5927 W. IMPERIAL HIGHWA	96	289
5927 W. IMPERIAL HWY.	5927 W. IMPERIAL HWY.	96	289
Not reported	5927 W IMPERIAL HIGHWAY	96	289
Not reported	5927 W IMPERIAL HIGHWAY	96	290
Not reported	5927 WEST IMPERIAL HWY.	96	290
Not reported	5927 W IMPERIAL HWY	96	290
Not reported	5927 W IMPERIAL HIGHWAY	96	290
Not reported	5927 WEST IMPERIAL HIGH	96	290
Not reported	5927 WEST IMPERIAL HWY	96	291
Not reported	5927 W IMPERIAL HIGHWAY	96	291
Not reported	5927 WEST IMPERIAL HIGH	96	291
Not reported	5927 W. IMPERIAL HWY	96	291
Not reported	5927 WEST IMPERIAL HIGH	96	291
Not reported	5927 IMPERIAL HIGHWAY	96	292
5927 W IMPERIAL HWY	5927 W IMPERIAL HWY	96	292
Not reported	5927 WEST IMPERIAL HIGH	96	292
Not reported	5927 W IMPERIAL HWY	96	292
5927 W. IMPERIAL HWY	5927 W. IMPERIAL HWY	96	292
Not reported	5927 WEST IMPERIAL HIGH	96	293
5927 W. IMPERIAL HWY	5927 W. IMPERIAL HWY	96	293
5927 W IMPERIAL HWY	5927 W IMPERIAL HWY	96	293
5927 W. IMPERIAL HWY	5927 W. IMPERIAL HWY	96	293
5927 W. IMPERIAL HWY	5927 W. IMPERIAL HWY	96	293
5927 W IMPERIAL HWY	5927 W IMPERIAL HWY	96	294
Not reported	5927 WEST IMPERIAL HIGH	96	294
5927 W IMPERIAL HWY	5927 W IMPERIAL HWY	96	294
5927 W IMPERIAL HWY	5927 W IMPERIAL HWY	96	294
Not reported	5927 WEST IMPERIAL HWY	96	294
5927 W. IMPERIAL HWY	5927 W. IMPERIAL HWY	96	295
Not reported	5927 W IMPERIAL HWY	96	295
Not reported	5927 WEST IMPERIAL HWY	96	295
5927 W IMPERIAL HWY	5927 W IMPERIAL HWY	96	295
Not reported	5927 WEST IMPERIAL HIGH	96	295
Not reported	5927 WEST IMPERIAL HWY	96	296
Not reported	5927 W IMPERIAL HWY	96	296
Not reported	5927 WEST IMPERIAL HWY	96	296
Not reported	5927 W IMPERIAL HWY	96	296
Not reported	5927 WEST IMPERIAL HIGH	96	296
Not reported	5927 WEST IMPERIAL HWY	96	297
Not reported	5927 WEST IMPERIAL HWY	96	297
Not reported	5927 WEST IMPERIAL HWY	96	297
Not reported	5927 IMPERIAL HWY	96	297
5927 W. IMPERIAL HWY	5927 W. IMPERIAL HWY	96	297

TC3139641.1s EXECUTIVE SUMMARY 4

TC3139641.1s EXECUTIVE SUMMARY 6

Site	Address	Map ID	Page
5927 W IMPERIAL HWY	5927 W IMPERIAL HWY	96	298
Not reported	5927 WEST IMPERIAL HWY	96	298
5927 W. IMPERIAL HWY	5927 W. IMPERIAL HWY	96	298
Not reported	5927 WEST IMPERIAL HIGH	96	298
Not reported	5927 W IMPERIAL HWY	96	298
Not reported	5927 W IMPERIAL HIGHWAY	96	299
5927 W. IMPERIAL HWY	5927 W. IMPERIAL HWY	96	299
Not reported	5927 IMPERIAL HIGHWAY	96	299
Not reported	5927 WEST IMPERIAL HWY	96	299
Not reported	5927 WEST IMPERIAL HIGH	96	299
5927 W IMPERIAL HWY	5927 W IMPERIAL HWY	96	300
Not reported	5927 W IMPERIAL HWY	96	300
Not reported	5927 WEST IMPERIAL HIGH	96	300
Not reported	5927 IMPERIAL HWY	96	301
Not reported	5927 WEST IMPERIAL HIGH	96	301
5927 W IMPERIAL HWY	5927 W IMPERIAL HWY	96	301
Not reported	5927 W IMPERIAL HWY	96	301
Not reported	5927 WEST IMPERIAL HIGH	96	301
Not reported	5927 WEST IMPERIAL HIGH	96	302
Not reported	5927 WEST IMPERIAL HWY	96	302
Not reported	5927 WEST IMPERIAL HWY	96	302
Not reported	5927 WEST IMPERIAL HWY 5927 W. IMPERIAL HIGHWA	96	302
Not reported	5927 W. IMPERIAL HIGHWA	96	302
	5927 W. IMPERIAL HIGHWA 5927 IMPERIAL HWY	96	302
Not reported	5927 IMPERIAL HWY 5927 WEST IMPERIAL HWY	96	
Not reported	5927 WEST IMPERIAL HWY 5927 W IMPERIAL HWY		303 303
Not reported		96	
Not reported	5927 W IMPERIAL HWY	96	303
Not reported	5927 W IMPERIAL HWY	96	303
Not reported	5927 WEST IMPERIAL HIGH	96	304
Not reported	5927 WEST IMPERIAL HIGH	96	304
Not reported	5927 WEST IMPERIAL HIGH	96	304
Not reported	5927 IMPERIAL HIGHWAY	96	305
Not reported	5927 WEST IMPERIAL HIGH	96	305
Not reported	5927 W IMPERIAL HWY	96	305
Not reported	5937 WEST IMPERIAL HIGH	96	305
Not reported	5937 WEST IMPERIAL HIGH	96	305
6041 WEST IMPERIAL HWY SUITE C	6041 WEST IMPERIAL HWY	98	310
6041 W. IMPERIAL HWY	6041 W. IMPERIAL HWY	98	310
Not reported	6555 WEST IMPERIAL HWY	100	312
Not reported	6555 WEST IMPERIAL HWY	100	312
Not reported	5721 W IMPERIAL HWY	102	322
Not reported	5721 W IMPERIAL HWY	102	324
5721 W. IMPERIAL HIGHWAY	5721 W. IMPERIAL HIGHWA	102	324
Not reported	5729 W IMPERIAL HWY	102	324
Not reported	5729 IMPERIAL HWY	102	324
5625 W. IMPERIAL HWY.	5625 W. IMPERIAL HWY.	103	325
Not reported	6501 W IMPERIAL	105	328
Not reported	5927 WEST IMPERIAL DR	106	329
Not reported	5927 WEST IMPERIAL FREE	106	329
Not reported	5924 W IMPERIAL HWY	107	329
Not reported	5247 W IMPERIAL HWY	111	340
Not reported	5427 W. IMPERIAL HWY	112	341
Not reported	5429 W IMPERIAL HWY	112	341
Not reported	5429 W IMPERIAL HWY	112	342
rest reported	0-20 WINE ENDETHWI	112	342

TC3139641.1s EXECUTIVE SUMMARY 7

EXECUTIVE SUMMARY

HIST CORTESE: The sites for the list are designated by the State Water Resource Control Board [LUST], the Integrated Waste Board [SWF/LS], and the Department of Toxic Substances Control [CALSITES].

A review of the HIST CORTESE list, as provided by EDR, and dated 04/01/2001 has revealed that there are 51 HIST CORTESE sites within the searched area.

Site	Address	Map ID	Page
AIRPORT BUSINESS CENTER	315 GLASGOW AVE S	1	2
SPRING CLEANERS	8611 SEPULVEDA BLVD	3	6
PRINCE CHRYSLER PLYMOUTH	1030 MANCHESTER	7	14
RHO-CHEM CORP	425 ISIS AVE	7	20
FRITO-LAY, INC	8731 BELLANCA	10	41
YOUR MAN TOURS, INC	8831 AVIATION BLVD	13	44
WESTERN FARM SERVICE	256 MANCHESTER	17	50
SHELL	255 MANCHESTER	17	50
CHEVRON	256 MANCHESTER	17	51
MERLE NORMAN COSMETICS	9130 BELLANCA AVE	21	56
HERTZ RENT-A-CAR	9029 AIRPORT BLVD	23	64
HARRY'S AIRPORT GARAGE	9131 AVIATION	24	72
COLLINS TRUST	9121 AVIATION BLVD	24	72
COLLINS TRUST PROPERTY FORMER	9117-9121 AVIATION BLVD	24	75
KING DELIVERY, INC	5600 ARBOR VITAE ST W	28	84
NEUTROGENA FACILITY	5800 ARBOR VITAE AVE	30	93
AVIS RENT-A-CAR	9217 AIRPORT BLVD	31	95
NATIONAL CAR RENTAL BUDGET RENT-A-CAR-LAX	9419 AIRPORT BLVD 9775 AIRPORT BLVD	34 38	103 127
ALLIED-SIGNAL INC. (PARK 76 PRODUCTS STATION #3272	9851 SEPULVEDA 5552 CENTURY	42 47	133
TEXACO	5551 CENTURY	47	141
BP WEST COAST PRODUCTS LLC 000	5201 CENTURY BLVD	47	152
DELTA AIRLINES	6150 CENTURY	40	152
THRIFTY CAR RENTAL	5440 CENTURY	50	161
FAA LAX CONTROL TOWER	1 WORLD	51	164
LAX TERMINAL 2	200 WORLD WY	54	172
SHELL SVC STATION S A P NO 129	304 CENTURY	60	180
UNITED AIRLINES	6020 AVION DRIVE	64	187
LAX FUEL CORP	6900 WORLD	74	203
AMERICAN AIRLINES INCORPORATED	7000 WORLD WAY WEST	75	206
AMERICAN AIRLINES, INC.	7000 WORLD WAY W	75	206
LAX FUEL-DFSF	7265 WORLD	75	215
ARCO DAY STORAGE FACILITY	6950 WORLD	76	219
FANSTEEL INC	5235 104TH	80	226
LAX FUEL CORP	7259 WORLD	83	241
LAX FUEL CORP	7261 WORLD	83	241
LAX FUEL CORP	7253 WORLD	83	242
ALLIED AVIATION SERVICE O	7251 WORLD	83	242
CONTINENTAL AIRLINES - LOS ANG	7300 WORLD WAY WEST	85	251
TERMINAL 6 LAX	600 WORLD WY	87	264
INTERNATIONAL FUELS CORP	7451 WORLD	88	269
FLYING TIGERS FREIGHT	5927 IMPERIAL	96	300
GARRETT AIRESEARCH	6201 IMPERIAL	97	307
MERCURY SERVICES/LAX	6851 IMPERIAL	101	319
KOREAN AIRLINES FREIGHT	6101 IMPERIAL	108	337
SO. BAY PETROLEUM	5899 IMPERIAL	110	339
CATRANS SAND/SALT FACILIT	5885 IMPERIAL	110	339
FAA	5885 IMPERIAL	110	340
SHELL SHELF PON 10 7705	5201 IMPERIAL	113	342
CHEVRON #9-7795	5201 IMPERIAL	113	342

TC3139641.1s EXECUTIVE SUMMARY 9

EXECUTIVE SUMMARY

Department of Transporation, Office of Pipeline Safety Incident and Accident data.

A review of the DOT OPS list, as provided by EDR, and dated 01/12/2011 has revealed that there is 1 DOT OPS site within the searched area.

Site	Address	Map ID	Page
Not reported	300 WORLD WAY	59	178

FUDS: The Listing includes locations of Formerly Used Defense Sites Properties where the US Army Corps Of Engineers is actively working or will take necessary cleanup actions.

A review of the FUDS list, as provided by EDR, and dated 12/31/2009 has revealed that there are 2 FUDS sites within the searched area.

Site	Address	Map ID	Page
EL SEGUNDO BATTERY SITE		15	48
LOCANICELES MUNICIPAL AIRPORT		00	240

STATE AND LOCAL RECORDS

WMUDS/SWAT: The Waste Management Unit Database System is used for program tracking and inventory of waste management units. The source is the State Water Resources Control Board.

A review of the WMUDS/SWAT list, as provided by EDR, and dated 04/01/2000 has revealed that there is 1 WMUDS/SWAT site within the searched area.

Site	Address	Map ID	Page
LOS ANGELES INTERNATIONAL AIRP	ALONG SEPULVEDA	66	193

Cortese: The sites for the list are designated by the State Water Resource Control Board (LUST), the Integrated Waste Board (SWF/LS), and the Department of Toxic Substances Control (Cal-Sites). This listing is no longer

A review of the Cortese list, as provided by EDR, and dated 07/01/2011 has revealed that there are 3 Cortese sites within the searched area.

	Site	Address	Map ID	Page
i		9121 AVIATION BLVD 1 WORLD WAY 10310 GLASGOW PLACE	24 52 73	72 168 199

EXECUTIVE SUMMARY

LUST: The Leaking Underground Storage Tank Incident Reports contain an inventory of reported leaking underground storage tank incidents. The data come from the State Water Resources Control Board Leaking Underground Storage Tank Information System.

A review of the LUST list, as provided by EDR, and dated 06/20/2011 has revealed that there are 60 LUST sites within the searched area.

Site	Address	Map ID	Page
AIRPORT BUSINESS CENTER Status: Completed - Case Closed	315 GLASGOW AVE S	1	2
WORLD SERVICE RHO-CHEM CORP FRITO-LAY, INC Status: Open - Inactive	8611 SEPULVEDA BLVD 425 ISIS AVE 8731 BELLANCA AVE	3 7 10	5 20 41
YOUR MAN TOURS, INC Status: Completed - Case Closed	8831 AVIATION BLVD	13	44
ALAMO Status: Completed - Case Closed	9020 AVIATION BLVD.	18	53
MERLE NORMAN COSMETICS Status: Completed - Case Closed	9130 BELLANCA AVE	21	56
BARNES WHOLESALE INC Status: Open - Verification Monitoring	740 S GLASGOW AVE	22	58
HERTZ CORPORATION Status: Open - Remediation	9000 AIRPORT BLVD.	23	59
HERTZ RENT-A-CAR Status: Completed - Case Closed	9029 AIRPORT BLVD	23	64
HARRY'S AIRPORT GARAGE Status: Open - Remediation	9131 AVIATION BLVD S	24	66
COLLINS TRUST Status: Completed - Case Closed	9121 AVIATION BLVD	24	72
COLLINS TRUST PROPERTY FORMER Status: Completed - Case Closed	9117-9121 AVIATION BLVD	24	75
FREIGHT FOREARDERS AVON RENT-A-CAR Status: Completed - Case Closed	9107 S AVIATION BLVD 9220 SEPULVEDA BLVD	24 25	78 79
KING DELIVERY, INC Status: Open - Assessment & Interim Re	5600 ARBOR VITAE ST W medial Action	28	84
NEUTROGENA FACILITY Status: Completed - Case Closed	5800 ARBOR VITAE AVE	30	93
AVIS RENT-A-CAR Status: Open - Remediation	9217 AIRPORT BLVD	31	95
NATIONAL CAR SALES Status: Open - Remediation Status: Open - Remediation	9204 S AIRPORT BLVD	31	99
AVIS/FORMER NATIONAL CAR RENTA Status: Open - Verification Monitoring	9419 AIRPORT BLVD	34	103
BUDGET RENT-A-CAR Status: Open - Remediation	9775 AIRPORT BLVD	38	120
RESORT RENT A CAR Status: Open - Site Assessment	6151 W 98TH ST	39	128

Site	Address	Map ID	Page
HONEYWELL, INC. 76 PRODUCTS STATION #3272 Status: Completed - Case Closed	9851 SEPULVEDA BLVD 5552 CENTURY BLVD W	41 47	131 141
TEXACO SVC STA Status: Completed - Case Closed	5551 W CENTURY	47	144
ARCO #0003 Status: Open - Site Assessment	5201 CENTURY BLVD W	48	146
DELTA AIRLINES THRIFTY CAR RENTAL Status: Open - Remediation	6150 CENTURY 5440 CENTURY BLVD W	49 50	152 155
FAA LAX CONTROL TOWER Status: Completed - Case Closed	1 WORLD WAY	51	161
TERMINAL #1 LAX Status: Open - Site Assessment	100 WORLD WY	51	166
LOS ANGELES MUNICIPAL AIRPORT LAFD - FIRE STATION 95 Status: Open - Verification Monitoring	1 WORLD WAY 10010 S INTERNATIONAL R	52 53	168 171
LAX TERMINAL 2 Status: Completed - Case Closed	200 WORLD WY	54	172
DOCKWEILER BEACH SERVICE YARD Status: Completed - Case Closed	8255 VISTA DEL MAR PL	61	181
UNITED AIRLINES Status: Open - Site Assessment	6020 AVION DR	64	189
LOS ANGELES WORLD AIRPORTS Status: Completed - Case Closed	380 WORLD WAY WEST	70	197
LAX FUEL AMERICAN A/L Status: Completed - Case Closed	6900 WORLD WY W 7000 WORLD WY W	74 75	202 207
WORLDWIDE FLIGHT SERVICES Status: Open - Site Assessment	7000 WORLD WY W	75	210
LAX FUEL-DFSF LAX DAY STORAGE Status: Completed - Case Closed	7265 WORLD WY W 6950 WORLD WAY W	75 76	214 217
NATIONAL TECHNICAL SYSTEMS Status: Open - Inactive	5320 104TH STREET	77	220
FANSTEEL INC LAX FUEL CORP LAX FUEL LAX FUEL CONTINENTAL AIRLINES INC Status: Open - Site Assessment	5235 W 104TH ST 7259 WORLD WY W 7261 WORLD WY W 7251 WORLD WY W 7253 WORLD WY W 7300 W WORLD WY	80 83 83 83 83 84	227 242 243 245 246 248
LAX - CONTINENTAL AIRLINES MAI CONTINENTAL AIRLINES - LOS ANG TERMINAL 6 LAX Status: Open - Site Assessment	7300 W WORLD WAY 7300 WORLD WAY WEST 600 WORLD WY	84 85 87	249 251 264
LAX FUEL GARRETT AIRESEARCH Status: Completed - Case Closed	7451 WORLD WY W 6201 IMPERIAL HWY E	88 97	267 307

TC3139641.1s EXECUTIVE SUMMARY 11

EXECUTIVE SUMMARY

Site	Address	Map ID	Page
HONEYWELL INTERNATIONAL CORP. WYNDHAM HOTEL Facility Status: Completed - Case Closed	9851 SEPULVEDA 6225 W. CENTURY BLVD	42 44	133 134
HYATT L A X DELTA AIRLINES Facility Status: Open - Verification Monitori	6225 W CENTURY BLVD 6150 CENTURY ng	44 49	135 152
DELTA AIRLINES Facility Status: Completed - Case Closed	6150 CENTURY BOULEVARD	49	154
LOS ANGELES MUNICIPAL AIRPORT Facility Status: Open - Remediation	1 WORLD WAY	52	168
DELTA AIRLINES - AVION BLDG DELTA AIRLINES - AVION BLDG Facility Status: Open	6060 AVION 6060 AVION DR	63 63	186 186
UNITED AIRLINES MAINTENANCE OP Facility Status: Open - Site Assessment	6020 AVION DR.	64	188
LYNDEN AIR FREIGHT LAX FUEL Facility Status: Open - Remediation	5220 102ND 6900 WORLD WY W	68 74	194 202
LAXFUEL - DFSF Facility Status: Completed - Case Closed	7265 W. WORLD WY	75	213
LAX FUEL-DFSF Facility Status: Completed - Case Closed	7265 WORLD WY W	75	214
LAXFUEL - BFSF LAX FUEL-DFSF FAANSTEEL INC LYNDEN AIR FREIGHT INC (SAME Facility Status: Open - Inactive Facility Status: Open - Site Assessment	7265 WORLD 7265 WORLD 5235 104TH 5235 WEST 104TH ST	75 75 80 80	215 215 226 229
LAXFUEL CORP Facility Status: Open - Site Assessment	9900 LAXFUEL RD	81	238
LAX FUEL CORP Facility Status: Open - Remediation	7259 WORLD WY W	83	242
LAX FUEL Facility Status: Open - Remediation	7261 WORLD WY W	83	243
LAX FUEL Facility Status: Open - Remediation	7251 WORLD WY W	83	245
LAX FUEL Facility Status: Open - Remediation	7253 WORLD WY W	83	246
LAX - CONTINENTAL AIRLINES MAI Facility Status: Open - Site Assessment	7300 W WORLD WAY	84	249
CONTINENTAL AIRLINES MAINTENAN Facility Status: Open - Assessment & Inter	7300 W. WORLD WY im Remedial Action	84	250
CONTINENTAL AIRLINES - LOS ANG Facility Status: Open - Site Assessment	7300 WORLD WAY WEST	85	251
DOUGLAS AIRCRAFT CO Facility Status: Open - Site Assessment	7300 WORLD WAY WEST	85	253
LAX FUEL	7451 WORLD WY W	88	267

TC3139641.1s EXECUTIVE SUMMARY 13

EXECUTIVE SUMMARY

Site	Address	Map ID	Page
PAN AMERICAN WORLD AIRWAYS, IN Status: Open - Remediation	6501 W IMPERIAL HWY	99	311
ATLANTIC AVIATION (FORMER MERC Status: Open - Remediation	6851 IMPERIAL HWY W	101	314
FAA Status: Open - Remediation	5885 IMPERIAL HWY W	107	329
SO. BAY PETROLEUM Status: Completed - Case Closed	5899 IMPERIAL HWY W	107	331
FLYING TIGERS FREIGHT Status: Completed - Case Closed	5927 IMPERIAL HWY W	107	333
KOREAN AIRLINES FREIGHT CHEVRON STATION 97795 Status: Open - Remediation	6101 IMPERIAL HWY E 5201 W IMPERIAL HWY	108 113	335 342

SLIC: SLIC Region comes from the California Regional Water Quality Control Board.

A review of the SLIC list, as provided by EDR, and dated 06/20/2011 has revealed that there are 53 SLIC sites within the searched area.

Site	Address	Map ID	Page
AIRPORT BUSINESS CENTER Facility Status: Open - Site Assessment	315 GLASGOW AVE S	1	2
PRINCE CHRYSLER PLYMOUTH RHO-CHEM CORP Facility Status: Open - Site Assessment	1030 MANCHESTER 425 ISIS AVE	7 7	14 20
AVAYA PROPERTY AVAYA PROPERTY Facility Status: Open - Site Assessment	400 HINDRY 400 S. HINDRY AVE	8 8	38 39
UNION BANK/ESTATE OF JOSEPH CO AVIATION INGLEWOOD (FORMERLY B Facility Status: Open - Site Assessment Facility Status: Open - Site Assessment	9007-9121 AVIATION 9007-9121 AVIATION BOUL	18 18	51 51
BODYCOTE HINDERLITER FREIGHT FOREARDERS Facility Status: Completed - Case Closed	9121 AVIATION 9107 S AVIATION BLVD	24 24	72 78
PRINCELAND PROPERTY Facility Status: Open - Assessment & Inte	1237 W. ARBOR VITAE ST erim Remedial Action	26	83
PRINCELAND PROPERTY PRINCELAND PROPERTIES Facility Status: Open	1237 ARBOR VITAE 1237 W ARBOR VITAE ST	26 26	84 84
HONEYWELL INTERNATIONAL CORP. HONEYWELL INTERNATIONAL CORP. Facility Status: Open - Site Assessment	9225 AVIATION 9225 AVIATION BOULEVARD	33 33	102 102
HONEYWELL INTERNATIONAL INC. (Facility Status: Open - Site Assessment	9851 SOUTH SEPULVEDA BL	41	131
HONEYWELL, INC. Facility Status: Open - Remediation	9851 SEPULVEDA BLVD	41	131

EXECUTIVE SUMMARY

Site	Address	Map ID	Page
11105 LA CIENEGA PROPERTIES Facility Status: Open - Site Assessment	11105 S. LA CIENEGA BLV	91	269
RICHARD K. SQUIRE TRUST Facility Status: Open - Site Assessment	11100 HINDRY AVENUE	93	272
WATCH HOLDINGS, LLC Facility Status: Open - Site Assessment	11200 HINDRY AVENUE	95	273
WATCH HOLDINGS, LLC/RAYTHEON C Facility Status: Open - Site Assessment	11200 HINDRY AVENUE	95	273
WATCH HOLDINGS, LLC FL YING TIGERS FREIGHT FLYING TIGERS Facility Status: Open	11200 HINDRY 5927 IMPERIAL 5927 W. IMPERIAL HWY	95 96 96	274 300 304
KOREAN AIRLINES FREIGHT Facility Status: Open - Site Assessment	6101 IMPERIAL HWY E	108	335
LAX - KOREAN AIRLINES Facility Status: Open - Site Assessment	6101 WEST IMPERIAL HIGH	108	337
LAX - KOREAN AIRLINES	6101 IMPERIAL	108	338

CHMIRS: The California Hazardous Material Incident Report System contains information on reported hazardous material incidents, i.e., accidental releases or spills. The source is the California Office of Emergency Services.

A review of the CHMIRS list, as provided by EDR, and dated 12/31/2010 has revealed that there are 58 CHMIRS sites within the searched area.

Site	Address	Map ID	Page
Not reported Date Completed: 25-JAN-89	452 S. ISIS AVENUE	7	12
Not reported Not reported Date Completed: 24-MAY-89	431 SOUTH ISIS AVE. 425 S ISIS AV	7 7	14 16
Not reported Date Completed: 25-JAN-88	425 S. ISIS	7	18
RHO-CHEM CORP Not reported Date Completed: 28-JUN-88	425 ISIS AVE 515 S HINDRY	7 8	20 37
Not reported Dot reported Not reported Date Completed: 20-JUL-88	9732 BLERIOT AVE 7283 WEST 90TH ST 640 ISIS 7341 WISTA DEL MAR LANE 9000 AIRPORT BLVD HERTZ 9150 SOUTH SEPULVEDA BL 5600 ARBORVITAE ST ARBOR VITRE(ARID) LA CI	9 14 16 20 23 25 29 32	40 46 49 55 62 81 91
Not reported Not reported Not reported	9419 AIRPORT BLVD. 5760 WEST 96 TH ST 5735 96TH STREET	34 35 35	108 110 111

TC3139641.1s EXECUTIVE SUMMARY 12

TC3139641.1s EXECUTIVE SUMMARY 14

Site	Address	Map ID	Page
Not reported	5735 WEST 96TH ST	35	113
Not reported	5755 96TH STREET	35	114
Not reported	9620 SOUTH AIRPORT BLVD	36	115
Not reported	6221 W. 96TH ST	37	117
Not reported	6221 WEST 96TH STREET,	37	118
BUDGET RENT-A-CAR-LAX	9775 AIRPORT BLVD	38	127
Not reported	5900 WEST 98TH ST	40	129
Not reported	#3272 5552 WEST CENTURY	47	139
LAX AIR TRAFFIC CONTROL TOWER	1 WORLD WAY	51	163
FAA LAX CONTROL TOWER	1 WORLD	51	164
Not reported	LOS ANGELES INTERNATION	59	177
Not reported	LAX-SATELLITE 9	62	185
Date Completed: 20-APR-90			
Not reported	5930 AVION DR.	65	191
Not reported	5510 W. 102ND ST.	69	194
Date Completed: 13-OCT-89			
Not reported	TERMINAL #7, LAX TERMIN	71	198
AMERICAN AIRLINES INC (EIS USE	7000 WORLD WAY WEST	75	203
Not reported	7000 WORLD WAY WEST LOS	75	209
Not reported	LAX. TWA MAINTENANCE BA	75	211
Not reported	7265 WORLD WAY WEST LAX	75	216
Not reported	104TH ST & AVIATION BI	78	221
Date Completed: 12-NOV-89			
Not reported	5400 WEST 104TH ST	79	223
PRO-TECH DESIGN & MFG INC	5220 WEST 104TH STREET	80	230
Date Completed: 28-APR-90			
Not reported	9900 LAX FUEL RD	81	232
Not reported	9900 LAX FUEL RD	81	233
Not reported	9900 LAXFUEL RD.	81	235
LAXFUEL CORP	9900 LAXFUEL RD	81	238
Not reported	LOS ANGELES AIRPORT 730	85	255
Not reported	LAX, 7401 WORLD WAY WES	86	256
Not reported	7401 WORLD WAY WEST	86	258
FEDERAL EXPRESS CORPORATION	7401 WORLD WAY WEST	86	260
Not reported	7401 WORLD WAY WEST FED	86	262
Not reported	600 WORLD WAY TERMINAL	87	266
Not reported	11101 SOUTH AVIATION BL	92	270
Not reported	6041 W IMPERIAL HWY	98	309
Date Completed: 23-APR-90	0041 W. IWI ENDETTWI	30	303
Not reported	6555 WEST IMPERIAL	100	312
Not reported	6851 WEST IMPERIAL	101	319
Not reported	5721 W. IMPERIAL HWY	102	321
Date Completed: 25-AUG-90	O. E. W. IWI EINAETIWI	102	321
Not reported	5721 W. IMPERIAL HIGHWA	102	322
Not reported	5811 IMPERIAL HWY	104	326
Not reported	5801 IMPERIAL HIGHWAY	104	327
Not reported	5600 W IMPERIAL HWY	109	338
Not reported	3000 W. IWIFERIAL HWY	109	338

EXECUTIVE SUMMARY

Please refer to the end of the findings report for unmapped orphan sites due to poor or inadequate address information.

TC3139641.1s EXECUTIVE SUMMARY 15

TC3139641.1s EXECUTIVE SUMMARY 17

EXECUTIVE SUMMARY

RESPONSE: Identifies confirmed release sites where DTSC is involved in remediation, either in a lead or oversight capacity. These confirmed release sites are generally high-priority and high potential risk.

A review of the RESPONSE list, as provided by EDR, and dated 06/15/2011 has revealed that there is 1 RESPONSE site within the searched area.

Site	Address	Map ID	Page
TETRA GRAPHICS SITE	10310 GLASGOW PLACE	73	199

ENVIROSTOR: The Department of Toxic Substances Control's (DTSC's) Site Mitigation and Brownfields Reuse Program's (SMBRP's) EnviroStor database identifies sites that have known contamination or sites for which there may be reasons to investigate further. The database includes the following site types: Federal Superfund sites (National Priorities List (NPL)): State Response, including Military Facilities and State Superfund. Youthary Cleanup: and School sites. EnviroStor provides similar information to the information that was available in CalSites, and provides additional site information, including, but not limited to, identification of formerly-contaminated properties that have been released for reuse, properties where environmental deed restrictions have been recorded to prevent inappropriate land uses, and risk characterization information that is used to assess potential impacts to public health and the environment at contaminated sites.

A review of the ENVIROSTOR list, as provided by EDR, and dated 06/15/2011 has revealed that there are 14 ENVIROSTOR sites within the searched area.

Site	Address	Map ID	Page
TYCO PRINTED CIRCUIT GRP IN TYCO ELECTRONICS PRINTED CIRCU Status: * Inactive	339 S. ISIS AVENUE 339 ISIS AVE	5 5	8 9
RHO-CHEM CORP Status: Refer: RCRA Status: Active	425 ISIS AVE	7	20
ALAMO (SEE FILE #13957-2E) Status: Refer: Other Agency	9020 S AVIATION BLVD	18	52
LACEY 20 LLC Status: * Inactive	9920 LA CIENEGA BLVD	43	133
LOS ANGELES MUNICIPAL AIRPORT Status: Active	1 WORLD WAY	52	168
UNITED AIRLINES, LAXGQ/LAX INT Status: Refer: Other Agency	6020 AVION DRIVE	64	187
TETRA GRAPHICS SITE Status: Backlog	10310 GLASGOW PLACE	73	199
HUGHES AIRCRAFT ARPT SITE Status: Refer: Other Agency	5340 W 104TH ST	77	219
MODERN PLATING COMPANY Status: Active	5400 104TH STREET	79	224
FANSTEEL INC Status: * Inactive	5235 W 104TH ST	80	227
AERO CALIFORNIA LAXMTO Status: Refer: Other Agency	7300 WORLD WAY WEST	85	254
GARRETT AVIATION SVCS CFC A INTERWEB Status: No Further Action	6201 W. IMPERIAL HIGHWA 5251 W IMPERIAL HWY	97 111	306 340

MAP FINDINGS SUMMARY

	Database	Total Plotted
FEDERAL RECORDS		
	NPL Proposed NPL NPLUENS CERCLIS LIENS 2 CORRACTS ERNS HMIRS DOT OPS US BROWNFIELDS FUDS CONSENT UMTRA ODI DEBRIS REGION 9	0 0 0 1 0 3 88 196 1 0 2 0 0
STATE AND LOCAL R	ECORDS	
	HIST Cal-Sites SCH Toxic Pits WMUDS/SWAT Cartese HIST CORTESE LUST SUC CHMIRS MCS VCP RESPONSE ENVIROSTOR	0 0 0 1 3 51 60 53 58 0 0 1 1
TRIBAL RECORDS		
	INDIAN LUST INDIAN VCP	0
NOTES: Sites may be listed in r	more than one database	

TC3139641.1s Page 1 of 351

MAP FINDINGS Map ID EDR ID Number Distance (ft.)Site Database(s) EPA ID Number AIRPORT BUSINESS CENTER 315 GLASGOW AVE S INGLEWOOD, CA 90301 HIST CORTESE \$100683505 LUST N/A SLIC CORTESE: CORTESE 19 LTNKA Region: Facility County Code: Reg By: Reg Id: 903010025 LUST UST:
Region:
Global Id:
Latitude:
Longitude:
Case Type:
Status:
Status Date:
Lead Agency:
Case Worker:
Local Agency:
RB Case Number:
LOC Case Numbe STATE
T0603701357
33,959301
-118,372318
LUST Cleanup Site
Completed - Case Closed
1996-10-04 000:000
LOS ANGELES RWQCB (REGION 4)
YR
LOS ANGELES COUNTY
9990101025 903010025 No dase Varineer. Supported
File Location: Not reported
Folential Media Affect: Soil
Potential Media Affect: Waste Oil / Motor / Hydraulic / Lubricating Site History: Not reported Click here to access the California GeoTracker records for this facility LUST:
Global Id:
Contact Type:
Contact Name:
Organization Name:
Address: 1u603701357
Regional Board Caseworker
YUE RONG
LOS ANGELES RWOCB (REGION 4)
320 W. 4TH ST., SUITE 200
Los Angeles
yrong@waterboards.ca.gov
Not reported Global Id: T0603701357 Contact Type: Contact Name: Organization Name Address: Local Agency Caseworker JOHN AWUJO LOS ANGELES COUNTY 900 S FREMONT AVE City: Email: Phone Number: ALHAMBRA Not reported 6264583507 LUST: JST: Global Id: Action Type: Date: Action: Other 1950-01-01 00:00:00 Leak Stopped

> 1950-01-01 00:00:00 Leak Discovery

6

MAP FINDINGS Map ID Direction Distance (ft.)Site Database(s) EPA ID Number AIRPORT BUSINESS CENTER (Continued) Lat/Long: Local Agency Staff: Beneficial Use: Priority: Cleanup Fund Id: Suspended: 33.9596362 / -1 Not reported Not reported Not reported Not reported Not reported Assigned Name: Summary: SLIC:
Region:
Facility Status:
Status Date:
Global Id:
Lead Agency:
Lead Agency:
Lead Agency Case Number:
Latitude:
Longitude:
Case Type:
Case Worker:
Local Agency: STATE Open - Site Assessment 1998-02-09 00:00:00 SLT4L7461863 LOS ANGELES RWQCB (REGION 4) LOS ANGELES RWOC Not reported 33.95909463732 -118.372342586517 Cleanup Program Site TA Not reported 0746 Not reported Not reported Local Agency: RB Case Number: File Location: Potential Media Affected: Potential Contaminants of Concern: Not reported Site History: Not reported Click here to access the California GeoTracker records for this facility: INTERSECTION / MANCHESTER AND EMERSON. INTERSECTION / MANCHESTER AND EMERSON. WESTCHESTER, CA 2 ERNS 90465887 N/A Click this hyperlink while viewing on your computer to access additional ERNS detail in the EDR Site Report. INTERSECTION / MANCHESTER AND EMERSON. INTERSECTION / MANCHESTER AND EMERSON. WESTCHESTER, CA 2 ERNS 90179437 N/A Click this hyperlink while viewing on your computer to access additional ERNS detail in the EDR Site Report. TC3139641.1s Page 4 of 351

MAP FINDINGS Map ID Direction EDR ID Number Database(s) EPA ID Number AIRPORT BUSINESS CENTER (Continued) S100683505 T0603701357 Other 1950-01-01 00:00:00 Leak Reported LUST REG 4: UST REG 4:

Region: 4

Regional Board: 04

County: Los Angeles
facid: 903010025

Status: Case Closed
Substance: Waste Oil

Substance: Waste Oil

Votage Diper

Not reported
Local Case No: Not reported
Local Case No: Toported

Size: Global ID: Not reported
Staff: UNK

UNK

Local Agency: 1900 Excavate and Dispose W Global ID. Not reported State: UNK Closal Report. 1900. Closal Street: OLIVE STATE 9/17/1990 2/24/1992 Tank Closure
Not reported
UNK
UNK
PENCE, J. BLAIR Operator: PENCE, J. BLAIR
Water System: Not reported
Well Name: Not reported
Approx. Dist To Production Well (1):
Source of Cleanup Funding:
Preliminary Site Assessment Began:
Preliminary Site Assessment Began:
Remedial Action Underway:
Remedial Action Underway:
Pest Remedial Action Underway: 3012.5919411908955465355841436 Not reported 9/17/1990 Not reported Not reported 2/24/1992 Remedial Action Underway:
Post Remedial Action Monitoring Began:
Enforcement Action Date:
Historical Max MTBE Date:
Hist Max MTBE Cone in Groundwater:
Hist Max MTBE Cone in Groundwater:
Hist Max MTBE Cone in Solt
Hist Max MTBE:
Significant Interim Remedial Action Taken:
GW Qualifier:
Not reported
Soll Qualifier:
Not reported
Owner Contact:
Not reported
Responsible Party:
AIRPORT BUS
Program:
LUST Not reported AIRPORT BUSINESS CENTER ASSOC. 10201 S LA CIENEGA BLVD, LOS ANGELES, CA 90045 LUST

MAP FINDINGS Map ID Direction Distance Distance (ft.)Site EDR ID Number Database(s) EPA ID Number LUST S102441378 WORLD SERVICE 8611 SEPULVEDA BLVD WESTCHESTER, CA 90045 LUST REG 4: 4 04 Los Angeles 900450489 County: Los Angelet |
facid: 900450489 |
fatalus: 900450489 |
Status: 1 |
Substance: 1 |
Substance 1 |
Substance 1 |
Substance 1 |
Substance |
Sol |
Abatement Method Used at the Site: Global ID: T06037010 |
William |
William |
William |
Staff: Unix |
Local Agency: 19050 |
Cross Street: Enforcement Type: Not reportec |
Date Leak Discovered: Not reportec |
Date Leak Record Entered: 11/3/1995 |
Date Confirmation Began: 2625/1991 | Leak being confirmed Soil
t the Site:
T0603701064
Not reported
UNK
19050
Not reported
Not reported
Not reported
Not reported Not reported 9/25/1991 Label Leak-Pilak NegD-Wedet. 11/3/1905
Date Confirmation Belean: 92/5/1991
Date Leak Stopped: Not reported
Date Case Last Changed on Database:
Date the Case was Closed:
Not reported
How Leak Stopped: Not reported
Water System: Not reported
Water System: Not reported
Water System: Not reported
Approx. Dist To Production Well (ft):
Source of Cleanup Funding:
Preliminary Site Assessment Workplan Submi
Remedation Plan Submitted:
Remedation P 9/25/1991 Not reported 9388.156913858291116402989194
Not reported
Not reported Post Remedial Action Monitoring Began: Enforcement Action Date: Historical Max MTBE Date: Hist Max MTBE Conc in Groundwater: Not reported Not reported Not reported Not reported Soil Qualifier:
Organization:
Owner Contact:
Responsible Party:
RP Address:
Program:
Lat/Long:
Local Agency Staff:
Beneficial Use:
Priority:

TC3139641.1s Page 5 of 351

TC3139641.1s Page 2 of 351

WORLD SERVICE (Continued) Cleanup Fund Id: Suspended:

Assigned Name: Summary: Not reported 6/23/97 FAX 6/13/97/CALL 6/23/97 CPT. WILCOY LACFD CASE

SPRING CLEANERS 8611 SEPULVEDA BLVD WESTCHESTER, CA 90045 HIST CORTESE 1001122719 CAR000015529

CORTESE: CORTESE 19 LTNKA 900450489 Region: Facility County Code: Reg By: Reg Id:

TTM PRINTED CIRCUIT GROUP INC - LOS ANGELES DIV CORRACTS 1000181709 90301LCTRT33 8636 AVIATION BL INGLEWOOD, CA 90301

CORRACTS:

EPA ID: EPA Region: Area Name: Actual Date: Action: CAD008292005 09 AREAS 1 THRU 5

0/226/1991
CA075ME - CA Prioritization, Facility or area was assigned a medium corrective action priority 334412
Bare Printed Circuit Board Manufacturing
Not reported
Not reported

NAICS Code(s):

Original schedule date: Schedule end date:

EPA ID: EPA Region: Area Name: Actual Date: CAD008292005 09 AREAS 1 THRU 5 03/24/2003 CA200 - RFI Approved 334412 Action: NAICS Code(s):

Bare Printed Circuit Board Manufacturing

Original schedule date: Not reported Schedule end date: Not reported EPA ID: CAD008292005 EPA Region: Area Name: Actual Date: 09 ENHANCED AREA 6

ENHANCED AREA 6
04/03/2003
CA200 - RFI Approved
334412
Bare Printed Circuit Board Manufacturing
Not reported
Not reported NAICS Code(s): Original schedule date: Schedule end date:

EPA ID: EPA Region: Area Name: Actual Date: CAD008292005 09 AREAS 1 THRU 5

TC3139641.1s Page 6 of 351

TC3139641.1s Page 7 of 351

S102441378

MAP FINDINGS Map ID EDR ID Numbe Database(s) EPA ID Number

TTM PRINTED CIRCUIT GROUP INC - LOS ANGELES DIV (Continued) 1000181709

EPA Region: Area Name: Actual Date: 09 AREAS 1 THRU 5

10/29/2003 CA300 - CMS Workplan Approved 334412 Bare Printed Circuit Board Manufacturing Action: NAICS Code(s):

Original schedule date: Not reported Schedule end date: Not reported

EPA ID: CAD008292005 EPA Region: Area Name: Actual Date:

09
ENHANCED AREA 6
11/02/2001
CA150 - RFI Workplan Approved
334412
Bare Printed Circuit Board Manufacturing Action: NAICS Code(s):

EPA ID: EPA Region: Area Name: Actual Date: CAD008292005

Action: NAICS Code(s):

CALONOGERATION
AREAS I THRU 5
12/14/2001
CAISO - REI Workplan Approved
334412
Bane Printed Circuit Board Manufacturing
Not reported
Not reported

Original schedule date: Schedule end date:

EPA ID: EPA Region: Area Name: Actual Date: CAD008292005 09 ENHANCED AREA 6

Area Name: ENHANCED AREA 6
Actual Date: 121/4/2007
Action: CA150 - RFI Workplan Approved
NAICS Code(s): 334412
asar Printed Circuit Board Manufacturing
Original schedule date: Not reported
Schedule end date: Not reported

TYCO PRINTED CIRCUIT GRP. - INGLEWOOD 339 S. ISIS AVENUE INGLEWOOD, CA 90301 5 ENVIROSTOR \$110494400 N/A

NGLEWOOD, CA 90301

ENVIROSTOR:
Site Type:
Site Type Detailed:
Acres:
NPL:
Regulatory Agencies:
Lead Agency:
Program Manager:
Supervisor:
Division Branch:
Facility ID:
Site Code:
Assembly:
Senate:
Special Program: Tiered Permit
Tiered Permit
Not reported
NO
NONE SPECIFIED
NONE SPECIFIED
NONE SPECIFIED
Not reported
Not reported
Cleanup Cypress
71002176
Not reported
51
25

TC3139641.1s Page 8 of 351

S110494400

MAP FINDINGS

Map ID Direction EDR ID Number Database(s) EPA ID Number

TTM PRINTED CIRCUIT GROUP INC - LOS ANGELES DIV (Continued) 1000181709

CA200 - RFI Approved 334412 Bare Printed Circuit Board Manufacturing Action: NAICS Code(s):

Original schedule date: Not reported Schedule end date: Not reported

EPA ID: CAD008292005 EPA Region: Area Name: Actual Date: 09 AREAS 1 THRU 5

07/31/2000 CA150 - RFI Workplan Approved 334412 Bare Printed Circuit Board Manufacturing NAICS Code(s):

Original schedule date: Not reported Schedule end date: Not reported

EPA ID: EPA Region: Area Name: Actual Date: CAD008292005 09 AREAS 1 THRU 5

10/07/2002 CA150 - RFI Workplan Approved 334412

334412 ваre Printed Circuit Board Manufacturing
Original schedule date: Not reported
Schedule end date: Not reported

EPA ID: EPA Region: Area Name: Actual Date: CAD008292005 09 ENHANCED AREA 6 10/07/2002 CA200 - RFI Approved Action: NAICS Code(s):

334412 Bare Printed Circuit Board Manufacturing Not reported Not reported Original schedule date: Schedule end date:

EPA ID: EPA Region: Area Name: Actual Date: CAD008292005 09 ENHANCED AREA 6

Area Name: ENHANCED AREA 6
Actual Date: 1007/72002
Action: CA150 - RFI Workplan Approved
ANICS Code(s): 334412
Grighal schedule date: Not reported
Schedule end date: Not reported

EPA ID: EPA Region: CAD008292005 09

09
ENHANCED AREA 6
10/28/2003
CA300 - CMS Workplan Approved
334412
Bare Printed Circuit Board Manufacturing Area Name: Actual Date:

Original schedule date: Not reported Schedule end date: Not reported

FPA ID: CAD008292005

MAP FINDINGS Map ID Direction

EDR ID Number Database(s) EPA ID Number

TYCO PRINTED CIRCUIT GRP. - INGLEWOOD (Continued)

20 PRINTED CIRCUIT
Status:
Status Date:
Restricted Use:
Restricted Use:
Stite Mgmt. Req.:
Funding:
Latitude:
Longitude:
APN:
Past Use:
Potential Description:
Alias Name:
Alias Type:
Alias Name:
Alias Type:
Completed Indo: Not reported Not reported NO NONE SPECIFIED Not reported 33.958764000000002 -118.375798 -118.375798

NONE SPECIFIED

NONE SPECIFIED

NONE SPECIFIED

NONE SPECIFIED

NONE SPECIFIED

CAD08292005

EPA Identification Nun
71002176

Envirostor ID Number

Completed Info: Completed Area Name: Completed Sub Area Name: Completed Document Type: Completed Date: Comments: Not reported Not reported Not reported Not reported

Not reported Not reported Not reported Not reported Not reported Not reported Not reported Not reported Future Sub Area Name: Future Document Type: Future Due Date: Schedule Area Name: Schedule Sub Area Name: Schedule Document Type: Schedule Due Date: Schedule Revised Date:

TYCO ELECTRONICS PRINTED CIRCUIT GROUP - LA DIVISION

ENVIROSTOR S107144549 339 ISIS AVE INGLEWOOD, CA 90301


ENVIROSTOR:

Corrective Action Corrective Action NO SMBRP WM Not reported * Unknown Supervisor: Division Branch: Facility ID: Site Code: Assembly: Senate: Special Program: Status: Status Date: Restricted Use: Cleanup Chatsworth 80001546 Not reported Not reported

TC3139641.1s Page 9 of 351

NVIROSTOR:
Site Type:
Site Type Detailed:
Acres:
NPL:
Regulatory Agencies:
Lead Agency:
Program Manager:
Supervisor:

* Inactive 2008-01-01 00:00:00 NO Site Mgmt. Req. Funding: NONE SPECIFIED



8


MAP FINDINGS Map ID EDR ID Number Database(s) EPA ID Number UNOCAL SERVICE STATION 8600 AVIATION BLVD UNOCAL SERVICE STATION 8600 AVIATION BLVD INGLEWOOD, CA Click this hyperlink while viewing on your computer to access additional ERNS detail in the EDR Site Report. SERVICE STATION 2365 8600 AVIATION SERVICE STATION 2365 8600 AVIATION INGLEWOOD, CA 90301 ERNS 90466122 N/A Click this hyperlink while viewing on your computer to access additional ERNS detail in the EDR Site Report. SERVICE STATION 2365 8600 AVIATION SERVICE STATION 2365 8600 AVIATION INGLEWOOD, CA ERNS 90187873 Click this hyperlink while viewing on your computer to access additional ERNS detail in the EDR Site Report. CHMIRS S100216764 N/A 452 S. ISIS AVENUE INGLEWOOD, CA CHMIRS: OES Incident Number 8904559 Not reported Not reported Not reported 25-JAN-89 25-JAN-89 OES Incident Num OES notification: OES Date: OES Time: Incident Date: Date Completed: Property Use: Property Use: Agency Id Number: Agency Incident Number: Time Nutfled: Time Completed: Surrounding Area: Estimated Temperature: Property Management: Special Studies 1: Special Studies 2: Special Studies 3: Special Studies 5: Special Studies 5: Special Studies 5: Special Studies 5: 19090 89004 1745 1912 700 64 P P Not reported Not reported Not reported Not reported Not reported Not reported Special Studies 6: Not reported More Than Two Substances Involved?: Resp Agncy Personel # Of Decontaminated: Responding Agency Personel # Of Injuries: TC3139641.1s Page 12 of 351


MAP FINDINGS Map ID Direction EDR ID Number Database(s) EPA ID Number TYCO ELECTRONICS PRINTED CIRCUIT GROUP - LA DIVISION (Continued) S107144549 Completed Sub Area Name: Not reported Completed Document Type: RFI Workplan 2002-10-07 00:00:00 Comments: Offsite goundwater Completed Area Name: Completed Sub Area Name: Completed Document Type: Completed Date: Comments: Sites With No Operable Unit Enhanced Area 6 RFI Report 2002-10-07 00:00:00 Not reported Completed Area Name: Completed Sub Area Name: Completed Document Type: Completed Date: Comments: PROJECT WIDE Not reported Preliminary Assessment Report 1991-02-26 00:00:00 Not reported Completed Area Name: Completed Sub Area Name: Completed Document Type: Completed Date: Comments: PROJECT WIDE Not reported Other Report 2010-02-02 00:00:00 Not reported Completed Area Name: Completed Sub Area Name: Completed Document Type: PROJECT WIDE Not reported RCRA Facility Assessment Report 1989-09-19 00:00:00 17 SWMUs and 2 AOCs identified Completed Date: Comments: Future Area Name: Future Sub Area Name: Future Document Type: Future Due Date: Schedule Area Name: Schedule Sub Area Name: Not reported Schedule Sub Area Name: Schedule Document Type: Schedule Due Date: Schedule Revised Date: STATION 2365 8600 AVIATION STATION 2365 8600 AVIATION INGLEWOOD, CA 90301 <u>Click this hyperlink</u> while viewing on your computer to access additional ERNS detail in the EDR Site Report.

MAP FINDINGS Map ID Direction Distance Distance (ft.)Site EDR ID Number Database(s) EPA ID Number (Continued) S100216764 Responding Agency Persone Others Number Of Decontam Others Number Of Injuries: Others Number Of Fatalities: Vehicle Make/year: Vehicle License Number: Vehicle State: Not reported Not reported Not reported Not reported Vehicle Id Number: CA/DOT/PUC/ICC Number: Not reported
Not reported
CAPTAIN PAUL MORGAN BADGE #13
25-JAN-89
Not reported
213 412-5366
Not reported
Not reported CATION Product Number:
Company Name:
Reporting Officer Name/ID:
Report Date:
Comments:
Facility Telephone:
Waterway Involved:
Waterway:
Spill Site:
Cleanup By:
Containment: Containment: What Happened: Type: Measure: Not reported Not reported 88-92 Not reported Other: Date/Time: Year:
Agency:
Incident Date:
Admin Agency:
Amount:
Contained: Not reported Not reported Not reported Not reported Not reported Not reported O2-MAY-90 Not reported Amount: Contained: Site Type: E Date: Substance: Quantity Re BBLS: Cups: CUFT: Gallons: Grams: Pounds: Liters: Ounces: Pints: Quarts: Sheen: Tons: Unknown: Evacuation Not reported Not reported Not reported Not reported Number of Injuries: Number of Fatalities: Description:

TC3139641.1s Page 11 of 351

TC3139641.1s Page 13 of 351







MAP FINDINGS Map ID Direction Distance Distance (ft.)Site EDR ID Number EPA ID Number (Continued) S105634993 NO
Not reported
VAPOR
Not reported
Not reported
Not reported
Not reported
1994
1994
1994
1994
1995
NO OTHER
NO THEPORTED Waterway Involv
Waterway:
Spill Stet
Cleanup By:
Containment:
What Happened:
Tyes
Other:
Date/Time:
Year:
Agency:
Incident Date:
Admin Agency:
Amount:
Contained:
Site Type:
E Date:
Substance:
Quantity Releas
BBLS:
CUPS:
CUPS:
Gallons:
Grams:
Pounds: OTHER
Not reported
CHLORYL DIFLORRYL METHANE
Not reported
Not reported
Not reported Not reported Not reported Not reported Not reported Pounds: Liters: Ounces: Pints: Quarts: Sheen: Tons: Unknown: Evacuations: Number of Injuries: Number of Fatalities: Description: Not reported YES YES NO SEAL BROKE ON A PIPE AND CAUSED RELEASE. 431 SOUTH ISIS AVE 431 SOUTH ISIS AVE INGLEWOOD, CA 90301 ERNS 94393403 Click this hyperlink while viewing on your computer to access additional ERNS detail in the EDR Site Report.

MAP FINDINGS Map ID Direction Distance Distance (ft.)Site EDR ID Number EPA ID Number (Continued) S100274947 11-MAY-90 Not reported Not reported Not reported Not reported Not reported Not reported Quantity Released: BBLS: Cups: CUFT: Gallons: Gallons:
Grams:
Pounds:
Liters:
Ounces:
Pints:
Quarts:
Sheen:
Tons:
Unknown:
Evacuations:
Number of Injuries:
Number of Fatalitie
Description: Not reported 425 ISIS AVE. 425 ISIS AVE. INGLEWOOD, CA Click this hyperlink while viewing on your computer to access additional ERNS detail in the EDR Site Report. 7 425 ISIS AVE ERNS 91467274 Click this hyperlink while viewing on your computer to access additional ERNS detail in the EDR Site Report. 425 ISIS AVE 425 ISIS AVE INGLEWOOD, CA ERNS 91237207 N/A <u>Click this hyperlink</u> while viewing on your computer to access additional ERNS detail in the EDR Site Report. TC3139641.1s Page 17 of 351

TC3139641.1s Page 15 of 351





MAP FINDINGS Map ID Direction Distance Distance (ft.)Site EDR ID Number Database(s) EPA ID Number (Continued) S100215537 Responding Agency Personel # Of Fatalities: 0
Others Number Of Decontaminated: 0
Others Number Of Injuries: 0
Others Number Of Fatalities: 0
Vehicle Make/year: Not reported
Vehicle State: Not reported
Vehicle State: Not reported O
Not reported
OAPT.PAUL MORGAN / BARGE #13
02-FEB-88
Y Vehicle Id Number: CA/DOT/PUC/ICC Number: CA/DOT/PUC/ICC Number:
Company Name:
Reporting Officer Name/ID:
Report Date:
Comments:
Facility Telephone:
Waterway Involved:
Waterway Involved:
Waterway Involved:
Containment:
What Happened:
Type:
Measure:
Other: Y
213 412-5356
Not reported
Not reported Not reported Not reported Not reported 88-92 Not reported Not reported Not reported Not reported Not reported Not reported Other:
Date/Time:
Year:
Agency:
Incident Date:
Admin Agency:
Contained:
Site Type:
E Date:
Substance:
Quantity Releas
BBLS:
Cups:
CUFT:
Gallons:
Grams:
Pounds: Not reported Pounds: Liters: Ounces: Pints: Quarts: Sheen: Tons: Unknown: Evacuations Not reported Not reported Not reported Not reported Not reported Number of Injuries: Number of Fatalities scription

MAP FINDINGS Map ID Direction Distance Distance (ft.)Site EDR ID Number EPA ID Number RHO-CHEM CORP (Continued) 1000138536 Original schedule date: Not reported Schedule end date: Not reported EPA ID: EPA Region: Area Name: Actual Date: CAD008364432 CAD008364432

ENTIRE FACILITY
01/10/1984

10/10/1984

10/10/1984

10/10/1984

10/10/1984

10/10/1984

10/10/1984

10/10/1984

10/10/1984

10/10/1984

10/10/1984

10/10/1984

10/10/1984

10/10/1984

10/10/1984

10/10/1984

10/10/1984

10/10/1984

10/10/1984

10/10/1984

10/10/1984

10/10/1984

10/10/1984

10/10/1984

10/10/1984

10/10/1984

10/10/1984

10/10/1984

10/10/1984

10/10/1984

10/10/1984

10/10/1984

10/10/1984

10/10/1984

10/10/1984

10/10/1984

10/10/1984

10/10/1984

10/10/1984

10/10/1984

10/10/1984

10/10/1984

10/10/1984

10/10/1984

10/10/1984

10/10/1984

10/10/1984

10/10/1984

10/10/1984

10/10/1984

10/10/1984

10/10/1984

10/10/1984

10/10/1984

10/10/1984

10/10/1984

10/10/1984

10/10/1984

10/10/1984

10/10/1984

10/10/1984

10/10/1984

10/10/1984

10/10/1984

10/10/1984

10/10/1984

10/10/1984

10/10/1984

10/10/1984

10/10/1984

10/10/1984

10/10/1984

10/10/1984

10/10/1984

10/10/1984

10/10/1984

10/10/1984

10/10/1984

10/10/1984

10/10/1984

10/10/1984

10/10/1984

10/10/1984

10/10/1984

10/10/1984

10/10/1984

10/10/1984

10/10/1984

10/10/1984

10/10/1984

10/10/1984

10/10/1984

10/10/1984

10/10/1984

10/10/1984

10/10/1984

10/10/1984

10/10/1984

10/10/1984

10/10/1984

10/10/1984

10/10/1984

10/10/1984

10/10/1984

10/10/1984

10/10/1984

10/10/1984

10/10/1984

10/10/1984

10/10/1984

10/10/1984

10/10/1984

10/10/1984

10/10/1984

10/10/1984

10/10/1984

10/10/1984

10/10/1984

10/10/1984

10/10/1984

10/10/1984

10/10/1984

10/10/1984

10/10/1984

10/10/1984

10/10/1984

10/10/1984

10/10/1984

10/10/1984

10/10/1984

10/10/1984

10/10/1984

10/10/1984

10/10/1984

10/10/1984

10/10/1984

10/10/1984

10/10/1984

10/10/1984

10/10/1984

10/10/1984

10/10/1984

10/10/1984

10/10/1984

10/10/1984

10/10/1984

10/10/1984

10/10/1984

10/10/1984

10/10/1984

10/10/1984

10/10/1984

10/10/1984

10/10/1984

10/10/1984

10/10/1984

10/10/1984

10/10/1984

10/10/1984

10/10/1984

10/10/1984

10/10/1984

10/10/1984

10/10/1984

10/10/1984

10/10/1984

10/10/1984

10/10/1984 Action: NAICS Code(s): EPA ID: EPA Region Area Name: Actual Date: CAD008364432 09 ENTIRE FACILITY CA150 - RFI Workplan Approved 562211 562112 Hazardous Waste Treatment and Disposal Hazardous Waste Collection Action: NAICS Code(s): Original schedule date: Not reported Schedule end date: Not reported EPA ID: CAD008364432 CADU08364432

PHASE I RESIDENTIAL SOIL VAPOR
0223/1984

CA150 - RFI Workplan Approved
562211 562112

Hazardous Waste Treatment and Disposal
Hazardous Waste Collection
Not reported
Not reported EPA Region: Area Name: Actual Date: Action: NAICS Code(s): EPA ID: EPA Region: Area Name: Actual Date: CAD008364432 09 SOIL 04/09/1992 CA150 - RFI Workplan Approved 562211 562112 Hazardous Waste Treatment and Disposal Hazardous Waste Collection Original schedule date: Schedule end date: Not reported Not reported EPA ID: EPA Region: Area Name: Actual Date:
 EPA ID:
 CAD08364432

 EPA Region:
 09

 Area Name:
 GROUNDWATER

 Actual Date:
 0401919-RFI Workplan Approved

 Action:
 CA1593-RFI Workplan Approved

 NAICS Code(s):
 562211 962112

 Hezardous Wasse Treatment and Disposal Hezardous Wasse Collection

 Original schedule date:
 Not reported
 CAD008364432 TC3139641.1s Page 21 of 351 MAP FINDINGS

Map ID Direction Distance Distance (ft.)Site EDR ID Numbe Database(s) EPA ID Number

RHO-CHEM CORP (Continued) 1000138536

EPA ID: EPA Region: CAD008364432

09 PHASE I RESIDENTIAL SOIL VAPOR Area Name: Actual Date: 04/14/2005 CA150 - RFI Workplan Approved 562211 562112 Action: NAICS Code(s):

Hazardous Waste Treatment and Disposal Hazardous Waste Collection Not reported

Original schedule date: Schedule end date: CAD008364432

EPA ID: EPA Region: Area Name: Actual Date: ENTIRE FACILITY 05/03/1991

05/03/1991 CA100 - RFI Imposition 562211 562112 Hazardous Waste Treatment and Disposal Hazardous Waste Collection

Original schedule date: Not reported Schedule end date: Not reported CAD008364432

EPA ID: EPA Region: 09 ENTIRE FACILITY

Actual Date: Action: 05/06/1999
CA750NO - Migration of Contaminated Groundwater under Control,
Inacceptable migration of contaminated groundwater is observed or

NAICS Code(s):

Sexpected sexpected sexpected 562211 562112 Hazardous Waste Treatment and Disposal Hazardous Waste Collection Not reported Not reported

Original schedule date: Schedule end date: EPA ID: EPA Region: Area Name: Actual Date: Action: CAD008364432 ENTIRE FACILITY

Area Name: ENTIRE FACILITY
Actual Date: 05/06/1994
Action: 05/06/1994
Action: CA725NO - Current Human Exposures Under Control, Current human
exposures are NOT under control
NAICS Code(s): 562211 562112
Hazardous Waste Treatment and Disposal
Hazardous Waste Collection
Original schedule date: Not reported
Schedule end date: Not reported

EPA ID: EPA Region: Area Name: Actual Date: Action: CAD008364432

09 ENTIRE FACILITY

Area Name: ENTIRE FACILITY
Actual Date: 05082000
Action: 05082000
Action:

TC3139641.1s Page 22 of 351

1000138536

MAP FINDINGS Map ID EDR ID Numbe Database(s) EPA ID Number

RHO-CHEM CORP (Continued) 1000138536

Original schedule date: Not reported Schedule end date: Not reported CAD008364432 09 ENTIRE FACILITY 09/01/1988 CA049PA 562211 562112 Hazardous Wast Actual Date: Action: NAICS Code(s):

te Treatment and Disposal

562211 562112 Hazardous Waste Treatmen Hazardous Waste Collection Not reported Not reported EPA ID: EPA Region: Area Name: Actual Date: CAD008364432 09 ENTIRE FACILITY

CA029ST 562211 562112 Hazardous Waste Treatment and Disposal Hazardous Waste Collection Not reported Not reported NAICS Code(s):

Original schedule date: Schedule end date: CAD008364432

EPA ID: EPA Region: Area Name: 09 ENTIRE FACILITY Actual Date: Action:

ENTIRE FACILITY 00/102/19. Stabilization Measures Evaluation, This facility is not, amenable to stabilization activity because of, a lack of technical data. An evaluation has been completed, but further data is necessary to determine stabilization measures, resability or appropriateness. This status should be changed when data becomes available 58/2211 50/21/2 and the stability of the stability

NAICS Code(s):

Original schedule date: Schedule end date: EPA ID: EPA Region Area Name: CAD008364432

09 ENTIRE FACILITY Actual Date:

ENTIRE FACILITY 90002719. ENTIRE FACILITY 90000271992 CA2250N - Stabilization Measures Evaluation, This facility is not, amenable to stabilization activity because of, a lack of technical data. An evaluation has been completed, but further data is necessary to determine stabilization measures, feasibility or appropriateness. This status should be changed when data becomes available 562211 562112 Hazardous Waste Treatment and Disposal Hazardous Waste Teatment and Disposal Hazardous Waste Collection

NAICS Code(s):

Original schedule date: Not reported Schedule end date: Not reported

EPA ID: EPA Region: CAD008364432

TC3139641.1s Page 24 of 351

MAP FINDINGS

Map ID Direction EDR ID Number Distance Distance (ft.)Site Database(s) EPA ID Number

RHO-CHEM CORP (Continued) Schedule end date:

EPA ID: EPA Region: CAD008364432 09 ENTIRE FACILITY

Area Name: Actual Date: Action: 05/08/2000 CA750NO - Migration of Contaminated Groundwater under Control, Unacceptable migration of contaminated groundwater is observed or

Unacceptable migration of contaminated gi expected
NAICS Code(s): 582211 562112
Hazardous Waste Treatment and Disposal
Hazardous Waste Collection
Original schedule date: Not reported
Schedule end date: Not reported

EPA ID: EPA Region: Area Name: Actual Date: CAD008364432 09 ENTIRE FACILITY Ardea Variante: Printe PACILLIT Actual Date: 06032200 d
Action: ACISTO - AC

EPA ID: EPA Region: Area Name: Actual Date: CAD008364432 09 GROUNDWATER GROUNDWATER
06/30/2005
CA150 - RFI Workplan Approved
562211 562212
Hazardous Waste Treatment and Disposal
Hazardous Waste Collection
Not reported
Not reported Action: NAICS Code(s):

Original schedule date: Schedule end date: CAD008364432

EPA ID: EPA Region: Area Name: 09 PHASE I RESIDENTIAL SOIL VAPOR

Area Name: PHASE I RESIDENTIAL SOIL VAPOR Actual Date: 0630/2006 Action: 0.200 - RFI Approved Action: 1562/12 | Hazardous Waste Treatment and Disposal Hazardous Waste Collection
Original schedule date: Not reported
Schedule end date: Not reported

CAD008364432

EPA ID: EPA Region: Area Name: Actual Date: Action: 09 ENTIRE FACILITY 0al/01/1988
CA075ME - OA Prioritization, Facility or area was assigned a medium corrective action priority 562211 562112
Hazardous Waste Treatment and Disposal Hazardous Waste Oblection

NAICS Code(s):

MAP FINDINGS Map ID Direction

EDR ID Number EPA ID Number

1000138536

RHO-CHEM CORP (Continued)

ENTIRE FACILITY
08/02/1992
CA075H - CA Prioritization, Facility or area was assigned a high
corrective action priority
Se2211 562112
Hazardous Waste Treatment and Disposal
Hazardous Waste Collection Area Name: Actual Date: Action:

NAICS Code(s):

Original schedule date: Schedule end date: Not reported Not reported EPA ID: EPA Region: Area Name: Actual Date: CAD008364432 09 ENTIRE FACILITY

09/14/1988 CA070YE - RFA Determination Of Need For An RFI, RFI is Necessary

Action: CA070YE - RFA Determination Of Need Fo NAICS Code(s): 562211 562112 Hazardous Waste Treatment and Disposal Hazardous Waste Collection Original schedule date: 091/419488 Schedule end date: Not reported

EPA ID: CAD008364432 EPA Region Area Name: Actual Date: NAICS Code(s):

EPA ID: EPA Region Area Name: Actual Date: CAD008364432 09 ENTIRE FACILITY

09/14/1988
CA050RF- RFA Completed, Assessment was an RFA
562211 562212
Hazardous Waste Treatment and Disposal
Hazardous Waste Collection

Original schedule date: Schedule end date: Not reported Not reported

EPA ID: CAD008364432 EPA Region: Area Name: Actual Date: Action:

SOIL
12/27/2005
CA725/YE - Current Human Exposures Under Control, Yes, Current Human
Exposures Under Control has been verified
562211 562112
Hazardous Waste Treatment and Disposal
Hazardous Waste Collection
Not reported

NAICS Code(s):

Original schedule date: Schedule end date: Not reported Not reported CAD008364432

MAP FINDINGS Map ID

EDR ID Numbe Distance (ft.)Site Database(s) EPA ID Number

RHO-CHEM CORP (Continued) ENTIRE FACILITY

Not reported

11/18/1983

6/16/2000

Not reported

Area Name: Actual Date: Action: 122772005
CA72SYE - Current Human Exposures Under Control, Yes, Current Human Exposures Under Control has been verified
562211 562112
Hazardous Waste Treatment and Disposal

NAICS Code(s)

Hazardous Waste Treatment Hazardous Waste Collection Original schedule date: Not reported Schedule end date: Not reported

EPA ID: EPA Region: Area Name: Actual Date: Action: CAD008364432

09 GROUNDWATER

GROUNDWINEEN
1227/2005
CA725YE - Current Human Exposures Under Control, Yes, Current Human
Exposures Under Control has been verified
562211 562112
Hazardous Waste Treatment and Disposal
Hazardous Waste Collection

Original schedule date: Not reported Schedule end date: Not reported

CORTESE

CORTESE Region: Facility County Code: Reg By: Reg Id: 19 LTNKA

LUST REG 4:

4
04
Los Angeles
I-9991
Pollution Characte
Solvents
Not reported
Not reported
Groundwater
t the Site:
T0603704505
Not reported
TOX
19000 Region: Regional Board: County: facid:

facid.'
Status:
Substance:
Substance Quantity:
Local Case No:
Case Type:
Abatement Method Used at
Global ID:
W Global ID:
Staff:
Local Agency:

Staff: Local Agency: Cross Street: Enforcement Type: Date Leak Discovered: 19000 Not reported Not reported Not reported

Date Leak Discovered: Not reported
Date Leak First Reported:
Date Leak Record Entered: 12/31/1986
Date Confirmation Began: Not reported
Date Leak Stopped: Not reported
Date Case Last Changed on Database:

Date tase Last Changed of Date the Case was Closed: How Leak Discovered: How Leak Stopped: Cause of Leak: Leak Source: Not reported Not reported UNK UNK RHO-CHEM CORP (Continued)

Map ID

Distance (ft.)Site

MAP FINDINGS

OES Date: OES Time: 9/17/1993 01:34:27 PM Not reported Not reported Not reported Not reported Incident Date: Date Completed:

Not reported Not Rot reported Not reported RVP DID CLEANUP Not reported RVP DID CLEANUP Not reported RVP DID CLEANUP Not reported Vehicle Id Number: CA/DOT/PUC/ICC Number: CADDITPOLICE Number:
Company Name:
Reporting Officer Name/ID:
Report Date:
Comments:
Facility Telephone:
Waterway Involved:
Waterway:
Spill Site:
Cleanup By:
Containment: Containment: What Happened: Type: Measure: Not reported Not reported CHEMICAL Not reported

Other: Date/Time: Not reported Not reported 1993 SOUTHBOUND ENVIROMENTAL SYSTEMS 09/17/93 1110

Date/Time:
Year:
Agency:
Incident Date:
Admin Agency:
Amount:
Contained:
Site Type:
E Date:
Substance:
Quantity Releas
BBLS:
Cups: 09/17/93 1110
Not reported
55 GAL DRUM
NO
PL
Not reported
UNIKNOWN
Not reported
Not reported
Not reported
Not reported

TC3139641.1s Page 28 of 351

1000138536

TC3139641.1s Page 29 of 351

EDR ID Numbe

Database(s) EPA ID Number

TC3139641.1s Page 26 of 351

MAP FINDINGS Map ID Direction EDR ID Number Database(s) EPA ID Number

RHO-CHEM CORP (Continued) 1000138536

3876.9895349611718847999769547

O-CHEM CORP (Continued)
Operator:
Not reported
Water System:
Not reported
Well Name:
Not reported
Grade
Preliminary Site Assessment Workplan SubPreliminary Site Assessment Began:
Pollution Characterization Began:
Pollution Characterization Began:
Pollution Characterization Began:
Pollution Characterization Began:
Post Remedial Action Indoorway:
Post Remedial Action Indoorway:
Post Remedial Action Indoorway:
Post Remedial Action Indoorway:
Hist Max MTBE Cone in South
Significant Interim Remedial Action Taken:
GW Qualifier:
Not reported
Organization:
Owner Contact:
Not reported
Responsible Party:
BLANK RP
BLANK RP
PAddress:
Not reported Not reported 6/16/2000 Not reported Not reported

Responsible RP Address: Not reported

Program: Lat/Long: Local Agency Staff: Beneficial Use: Priority: Cleanup Fund Id: Suspended: Assigned Name: Summary:

Not reported
SLIC
33.9577782 / -1
Not reported
Not report

SLIC

STATE Open - Site Assessment 2000-06-16 00:00:00 T0603704505 Region: Facility Status: Status Date: Global Id: Lead Agency: Lead Agency Case Number: LOS ANGELES RWQCB (REGION 4)

Not reported 33.9577782 -118.3754143 Cleanup Progr. DDD Latitude: Longitude: Case Type: Case Worker: LOS ANGELES COUNTY

Case Worker: DUD

LOGA ANGELES COUNTY

RB Case Number: I-9991

File Location: Not reported

Potential Media Affected: Aquifer used for drinking water supply

Potential Contaminants of Concern: 'Solvents

Site History: Not reported

Click here to access the California GeoTracker records for this facility

CHMIRS: OES Incident Number: OES notification:

MAP FINDINGS Map ID Direction Distance Distance (ft.)Site

EDR ID Number EPA ID Number

RHO-CHEM CORP (Continued)

OES Incident Number:

Not reported Grams: Pounds: Pounds: Liters: Ounces: Pints: Quarts: Sheen: Tons: Unknown: Evacuations: Number of Injuries: Number of Fatalities: Description: Not reported Not reported Not reported Not reported Not reported NO NO

NO
CHEMICAL REACTION INSIDE OF A 55 GAL DRUM, SMALL AMOUNT SPILLED ONTO
THE GROUND WITHIN THE CONTAINMENT AREA.

99-2127 5/18/199910:41:39 AM Not reported Not reported Not reported OES notification: OES Date: OES Time: Incident Date: Incident Date:
Date Completed:
Properly Use:
Agency Id Number:
Agency Id Number:
Time Notified:
Time Completed:
Surrounding Area:
Estimated Temperature:
Properly Management:
Special Studies 1:
Special Studies 2:
Special Studies 3:
Special Studies 5: Not reported Not reported

Special Studies 4: Not reported Special Studies 5: Not reported Special Studies 6: Not reported Special Studies 6: Not reported Special Studies 6: Not reported More Than Two Substances Involved?: Not reported Resp Agnor Personel # Old Decontaminated: Not reported Responding Agency Personel # Old Injuries: Not reported Responding Agency Personel # Old Injuries: Not reported Offers Number Of Personal Personel # Old Responding Agency Personel # Old Responding A Vehicle Make/year: Vehicle License Number: Vehicle State: Vehicle Id Number:

Not reported Not Not reported Not reported Not reported Not reported CA/DOT/PUC/ICC Number: Facility Telephone:

TC3139641.1s Page 27 of 351

MAP FINDINGS Map ID EDR ID Numb Direction Distance Distance (ft.)Site Database(s) EPA ID Number

RHO-CHEM CORP (Continued)

Cleanup By: Containment: None Required Not reported Not reported Not reported Not reported Not reported What Happened: Type: Measure: Other: Not reported 1999 Ro-Chem Inc 5/18/199912:00:00 AM 5/18/199912:00:00 AM Inglewood Fire Department Not reported Yes Merchant/Business Not reported Bromo Phiophene Not reported 0

Date Time.
Year:
Agency:
Incident Date:
Admin Agency:
Amount:
Contained:
Site Type:
E Date:
E Date:
Cups:
Cupp:
Cups:
Cupp:
Cu

Lab pac of material taken in and one inner container was open and when the drum was open the substance was released to the air

ENVIROSTOR: Site Type: Site Type De

Historical
* Historical
Not reported
NO
NONE SPECIFIED Acres: NPL: Regulatory Agencies: Lead Agency: Program Manager: Supervisor: Division Branch: NONE SPECIFIED Not reported Referred - Not Assig Cleanup Chatsworth Division Branch: Facility ID: Site Code: Assembly: Senate: Special Program: Status: Status Date: Restricted Use: Site Mgmt. Req.: Funding: Latitude: 19290198 Not reported Refer: RCRA 1995-08-25 00:00:00 NO NONE SPECIFIED Not reported 33.957856882556698

TC3139641.1s Page 30 of 351

MAP FINDINGS Map ID EDR ID Numbe Database(s) EPA ID Number

Potential COC:

ned)

MAZARDOUS WASTE TREATMENT, LABORATORIES- CHEMICAL, MANUFACTURINGCHEMICALS, RECYCLING - DRUM, RECYCLING - OTHER, ABOVE GROUND STORAGE
TANKS, DISTRIBUTIOR - CHEMICAL, TRANSERS STATION, HAZARDOUS WASTE
STORAGE - TANKS/CONTAINERS, HAZARDOUS WASTE TREATMENT, LABORATORIESCHEMICAL, MANUFACTURING - CHEMICALS, UNDERGROUND STORAGE TANKS
30003, 30012, 30026, 30027, 30028, 30246, 30272, 30278, 30336, 30384,
30012, 30028, 30272, 30028, 30246, 30250, 30593
30003, 30012, 30026, 30027, 30028, 30246, 30250, 30593
30003, 30012, 30026, 30027, 30028, 30027, 30028
IA, CTH, SED, SOLL, SV, OTH, SOIL, SV
4128003820
IA, CTH, SED, SOLL, SV, OTH, SOIL, SV
420028
EPA Identification Number
300226
EPA Identification Number
300226
Prijeet Code (Sile Code)

Potential Descript

Alias Name: Alias Type: Alias Name: Alias Type: Alias Name: 300226 Project Code (Site Code) 19290198 Envirostor ID Number 80001571 Envirostor ID Number Alias Type: Alias Name: Alias Type: Alias Name: Alias Type

Completed Info: Completed Area Name: Completed Sub Area Name: Completed Document Type: Sites With No Operable Unit ENTIRE FACILITY * Historical Operating Permit Authority 1991-05-03 00:00:00 Not reported Completed Date: Comments:

Completed Area Name PROJECT WIDE Completed Alea Name: Completed Sub Area Name: Completed Document Type: Completed Date: Comments: Not reported

* Historical Operating Permit Authority
1990-11-26 00:00:00
Not reported

Completed Area Name: Completed Sub Area Name: Completed Document Type: Completed Date: Comments: PROJECT WIDE Not reported Consent Order 2002-11-25 00:00:00 Not reported

PROJECT WIDE 2010-02-02 00:00:00 Completed, additional work under SVE IM Completed Date: Comments:

Completed Area Name PROJECT WIDE

Completed Sub Area Name: Completed Document Type: Completed Date: Comments: Correspondence - Received 2009-03-27 00:00:00 Not reported PROJECT WIDE

Completed Area Name: Completed Sub Area Name: Completed Document Type: Completed Date: Comments: Not reported Other Report 2009-04-15 00:00:00 Not reported

TC3139641.1s Page 32 of 351

1000138536

MAP FINDINGS

Map ID Direction EDR ID Number Database(s) EPA ID Number

RHO-CHEM CORP (Continued) 1000138536

-118.37579418707401 4126003030 Longitude: APN: 4126033020 NONE SPECIFIED 10009, 10085, 10199, 30018, 30153 NONE SPECIFIED NONE SPECIFIED AMERICAN BETTER CHEMICALS CORPORATION

PROJECT WIDE

APN:
Past Use:
Potential COC:
Confirmed COC:
Potential Descript
Alias Name:
Alias Type:
Alias Name:
Alias Name:
Alias Name:
Alias Type:
Alias Type: AMERICAN BETTER Alternate Name 4126003020 APN CAD008364432 EPA Identification Nur 19290198 Envirostor ID Number

Completed Info: Completed Area Name: Completed Sub Area Name: Completed Document Type: Completed Date: Comments:

PROJECT WIDE

Not reported

1 Discovery

1880-03-20 00:00:00

FACILITY IDENTIFIES

FACILITY DENTIFIES

FACILITY DENTIFIES

FACILITY DENTIFIES

FACILITY DENTIFIES

BOTTOMS DISP AT PV LANDFILL

BOTTOMS DISP AT PV LANDFILL

Not reported Future Sub Area Name: Future Document Type: Future Due Date: Schedule Area Name: Schedule Sub Area Name: Schedule Document Type: Schedule Due Date: Schedule Revised Date:

Site Type: Site Type Detailed: Corrective Action
Corrective Action
0.75
NO
SMBRP
WM
RICHARD ALLEN Acres: NPL: Regulatory Agencies: Lead Agency: Program Manager: Supervisor: Division Branch: Facility ID: Site Code: Rita Kamat Cleanup Chatsworth 80001571 300226 Assembly: Senate: Special Program: Status: Status Date:

Restricted Use: Site Mgmt. Req.: Funding: Latitude: Longitude: APN: Past Use:

MAP FINDINGS

Map ID Direction Distance Distance (ft.)Site EDR ID Number EPA ID Number

RHO-CHEM CORP (Continued)

Completed Area Name: Completed Sub Area Name: Completed Document Type: Completed Date: Comments: Not reported RFI Workplan 2009-09-01 00:00:00

Sites With No Operable Unit ENTIRE FACILITY RFI Workplan 2005-06-30 00:00:00 Site wide shallow vadose zone soil gas investigation. Completed Area Name Completed Sub Area Name: Completed Document Type: Completed Date: Comments:

GROUNDWATER, SOIL

Completed Area Name: Completed Sub Area Nam Completed Document Type Completed Date: Comments: Not reported RFI Workplan 1992-04-09 00:00:00 Not reported

Sites With No Operable Unit PHASE I RESIDENTIAL SOIL VAPOR RFI Report 2006-08-30 00:00:00 Focused RFI - Residential Soil Vapor Survey. El required Completed Area Name: Completed Sub Area Name: Completed Document Type: Completed Date:

Sites With No Operable Unit GROUNDWATER Completed Area Name: Completed Sub Area Name: Completed Document Type: Completed Date: Comments: RFI Workplan 2005-06-30 00:00:00 RCRA facility investig ation for on and off-site groundwater

Sites With No Operable Unit PHASE I RESIDENTIAL SOIL VAPOR RFI Workplan 2005-04-14 00:00:00 PHASE I RESIDENTIAL INDOOR AIR Completed Area Name

Completed Sub Area Name: Completed Document Type: Completed Date: Comments: ENTIRE FACILITY, PHASE I RESIDENTIAL SOIL VAP

Completed Area Name: Completed Sub Area Name: Completed Document Type: Completed Date: Comments: Not reported RFI Workplan 1994-02-23 00:00:00 Not reported

Completed Sub Area Name: Completed Document Type: Completed Date: Comments:

Sites With No Operable Unit ENTIRE FACILITY Preliminary Assessment Report 1988-09-01 00:00:00 Not reported

Completed Area Name: Completed Sub Area Name: Completed Document Type: Completed Date: Comments: PROJECT WIDE

Completed Area Name: Completed Sub Area Name: Completed Document Type:

TC3139641.1s Page 31 of 351

TC3139641.1s Page 33 of 351

MAP FINDINGS

Map ID EDR ID Numbe Distance (ft.)Site Database(s) EPA ID Number

RHO-CHEM CORP (Continued) 1000138536 2011-02-01 00:00:00

Completed Date: Comments: Completed Area Name: Completed Sub Area Name: Completed Document Type: PROJECT WIDE Not reported Technical Report 2009-10-15 00:00:00 Not reported Completed Date: Comments:

Completed Area Name PROJECT WIDE Completed Area Name: Completed Sub Area Name: Completed Document Type: Completed Date: Comments: Not reported Monitoring Report 2010-01-13 00:00:00 Complete, accepted a

Completed Area Name: Completed Sub Area Name: Completed Document Type: Completed Date: Comments: PROJECT WIDE Not reported
Monitoring Report
2010-01-13 00:00:00
Complete, Routine report accepted without DTSC approval

Completed Area Name: Completed Sub Area Name: Completed Document Type: Completed Date: Comments: Not reported Monitoring Report 2010-01-13 00:00:00 Completed, routine report no approval necessary

Completed Area Name PRO JECT WIDE

Completed Area Name: Completed Sub Area Name: Completed Document Type: Completed Date: Comments: Not reported Monitoring Report 2009-01-13 00:00:00 completed, routine do

ocument no approval needed by DTSC

Completed Area Name: Completed Sub Area Name: Completed Document Type: Completed Date: Comments: PROJECT WIDE Not reported
Monitoring Report
2010-01-13 00:00:00
completed, no DTSC approval required

PROJECT WIDE Not reported Monitoring Report 2010-01-13 00:00:00 Complete, no DTSC approval required Completed Area Name: Completed Sub Area Name: Completed Document Type: Completed Date:

Comments: PRO JECT WIDE Completed Area Name: Completed Sub Area Name:

PROJECT WIDE

Not reported

Monitoring Report

2010-01-13 00:00:00

Complete, routine document no approval necessary Completed Document Type: Completed Date: Comments:

PROJECT WIDE Completed Sub Area Name: Completed Document Type: Completed Date: Comments: Not reported
Monitoring Report
2010-01-13 00:00:00
Completed, No DTSC approval Necessary

TC3139641.1s Page 34 of 351

MAP FINDINGS Map ID EDR ID Numb Distance (ft.)Site Database(s) EPA ID Number

RHO-CHEM CORP (Continued)

Completed Area Name: Completed Sub Area Name: Completed Document Type: Completed Date:

PROJECT WIDE

Not reported

Other Report

2010-08-02 00:00:00

Status report in an Information only document that does not require

DTSC approval

Completed Area Name: Completed Sub Area Name Completed Document Type: Completed Date: Comments:

Not reported Pilot Study/Treatability Workplan 2010-12-28 00:00:00 Not reported

PROJECT WIDE RFI Report 2011-02-16 00:00:00 Not reported Completed Document Type: Completed Date: Comments: PROJECT WIDE

Completed Area Name: Completed Sub Area Name: Completed Document Type: Completed Date: Comments: Not reported Technical Report 2010-10-07 00:00:00 Groundwater Monitori

ring report, no comments required

Completed Area Name: Completed Sub Area Name: Completed Document Type: Completed Date: Comments: PROJECT WIDE Not reported RFI Report 2011-02-16 00:00:00 Document approved; no revision required

Completed Area Name: Completed Sub Area Name: Completed Document Type: Completed Date: Comments: PRO JECT WIDE

Not reported
Technical Report
2011-01-18 00:00:00
Routine Groundwater report, No approval letter required

Completed Area Name: Completed Sub Area Name: Completed Document Type: Completed Date: Comments: PROJECT WIDE Not reported Technical Report 2011-04-07 00:00:00 Not reported

PROJECT WIDE Not reported Interim Measures Workplan 2011-06-07 00:00:00 Not reported Completed Area Name: Completed Sub Area Name Completed Document Type Completed Date: Comments:

Completed Area Name: Completed Sub Area Name Completed Document Type: Completed Date: Comments: Sites With No Operable Unit Sites With No Operable Unit ENTIRE FACILITY Interim Measures Questionnaire 1992-09-02 00:00:00 Not reported

Completed Area Name: Sites With No Operable Unit Completed Sub Area Name: ENTIRE FACILITY

TC3139641.1s Page 36 of 351

1000138536

MAP FINDINGS

Map ID Direction EDR ID Number Distance Distance (ft.)Site Database(s) EPA ID Number

RHO-CHEM CORP (Continued) 1000138536

Completed Area Name: Completed Sub Area Name: Completed Document Type: Completed Date: Comments: Not reported Monitoring Report 2010-01-14 00:00:00 complete, no DTSC approval required

Completed Area Name PROJECT WIDE Completed Area Name: Completed Sub Area Name: Completed Document Type: Completed Date: Comments: Not reported
Other Report
2010-01-14 00:00:00
completed, no DTSC approval required

Completed Area Name: Completed Sub Area Name: Completed Document Type: Completed Date: Comments: PROJECT WIDE Not reported
Technical Report
2010-01-14 00:00:00
completed, no DTSC appoval required

PROJECT WIDE Not reported Monitoring Report 2010-01-19 00:00:00 Completed Area Name: Completed Sub Area Name: Completed Document Type: Completed Date:

Just now uploading this doscument the requires no approval for DTSC Comments:

PRO JECT WIDE Completed Area Name: Completed Sub Area Name: PROJECT WIDE Not reported Monitoring Report 2010-01-19 00:00:00 Completed, requires no DTSC approval Completed Document Type: Completed Date: Comments:

Completed Area Name PROJECT WIDE Completed Area Name: Completed Sub Area Name: Completed Document Type: Completed Date: Comments: Not reported Other Report 2010-01-19 00:00:00 Completed, old site data PROJECT WIDE

Completed Area Name: Completed Sub Area Name: Completed Document Type: Completed Date: Not reported Correspondence - Received 2010-04-12 00:00:00

2010-04-12 00:00:00

Letter was not required, Facility chose to alter plans for SVE requirements so as to not involve city and therefore City permits would not be required. Comments:

Comments:

PROJECT WIDE

Not reported

Monitoring Report

2010-02-04-00:00:00

Completed, No approval by DTSC required, part of on-going GW monitoring program

PROJECT WIDE Not reported Technical Report 2010-07-22 00:00:00 This document is complete Completed Area Name: Completed Sub Area Name: Completed Document Type: Completed Date: Comments:

MAP FINDINGS

Map ID Direction Distance Distance (ft.)Site EDR ID Number Database(s) EPA ID Number

RHO-CHEM CORP (Continued)

Completed Document Type: Completed Date: Comments: RCRA Facility Assessment Report 1988-09-14 00:00:00 Not reported

Future Area Name:
Future Sub Area Name:
Future Document Type:
Future Due Date:
Schedule Area Name:
Schedule Sub Area Name:
Schedule Document Type:
Schedule Due Date:
Schedule Revised Date: Not reported Interim Measures Implementation Report Not reported Not reported Not reported Not reported Not reported Not reported

CHMIRS \$100216187 515 S HINDRY INGLEWOOD, CA 90301

Not reported

8

IGLEWOOD, C.
CHMIRS:
OES Incident Number:
OES notification:
OES Date:
OES Time:
Incident Date: 8802411 Not reported Not reported Not reported 28-JUN-88 28-JUN-88 099 19090 37402 Date Completed:
Property Use:
Agency Indumber:
Agency Incident Number:
Time Notified:
Time Completed:
Time Completed:
Surrounding Area:
Estimated Temperature:
Property Management:
Special Studies 2:
Special Studies 2:
Special Studies 4:
Special Studies 4:
Special Studies 6: Date Completed: 37402 1326 1400 600 85 P

P
Not reported
Not reported
Not reported
Not reported
Not reported
Not reported Special Studies 6 More Than Two Substances Involved? N
Resp Agncy Personel # Of Decontaminated: Not reported
Responding Agency Personel # Of Injuries: Not reported
Responding Agency Personel # Of Patalities: Not reported

nesponaing Agency Personel # Of Fc
Others Number Of Decontaminated:
Others Number Of Injuries:
Others Number Of Fatallities:
Vehicle Make/year:
Vehicle License Number:
Not re
Vehicle State: Not reported
CA
Not reported
Not reported
Not reported
Not reported
Not reported
RICAHRD B PFIEFFER
15-JUL-88
Y

Vehicle License Number:
Vehicle State:
Vehicle Id Number:
CA/DOT/PUC/ICC Number:
Company Name:
Reporting Officer Name/ID:
Report Date:
Comments:
Facility Telephone:
Waterway Involved:
Waterway:

1 213 412,5350 Not reported Waterway

TC3139641.1s Page 35 of 351

TC3139641.1s Page 37 of 351

MAP FINDINGS Map ID EDR ID Numbe Direction Distance Distance (ft.)Site Database(s) EPA ID Number Spill Site: Cleanup By: Containment: What Happened: Type: Measure: Not reported Not reported Not reported Not reported Not reported Not reported Measure:
Other:
Pear:
Agency:
Incident Date:
Admin Agency:
Amount:
Contained:
Site Type:
E Date:
Substance:
Quantity Releas
BBLS:
Cups: Not reported 88-92 Not reported 88-92 Not reported Not re Cups: CUFT: Gallons: Grams: Pounds: Liters: Liters:
Ounces:
Pints:
Quarts:
Sheen:
Tons:
Unknown:
Evacuations:
Number of Injuries:
Number of Fatalities:
Description: Description: AVAYA PROPERTY 8 SLIC S105219911 400 HINDRY INGLEWOOD, CA 90301 SLIC: LIC: 4
Region: 4
Facility Status: Site Assessment
SLIC: 1071
Substance: VOCs
Staff: PGN

MAP FINDINGS Map ID Direction EDR ID Number Distance (ft.)Site Database(s) EPA ID Number CHMIRS \$110420938 8732 BLERIOT AVE
LOS ANGELES, CA 90045
CHMIRS:
OES Incident Number: '08-9271
OES notification: 1/2/31/2008 9/02/30 AM
OES Date: Not reported
Incident Date: Not reported
I 8732 BLERIOT AVE LOS ANGELES, CA 90045 Not reported Cleanup By: Containment: What Happened: Type: Measure: Unknown Not reported 0830 2008 NRC Measure:
Other:
Date/Time:
Year:
Agency:
Incident Date:
Admin Agency:
Amount:
Contained:
Site Type: 12/31/2008 Los Angeles City Fire Department Not reported Unknown Not reported TC3139641.1s Page 40 of 351

MAP FINDINGS Map ID Direction Distance Distance (ft.)Site EDR ID Number Database(s) EPA ID Number

AVAYA PROPERTY SLIC \$106485897 400 S. HINDRY AVE INGLEWOOD, CA 90301 SLIC:

STATE
Open - Site Assessment
2010-03-23 00:00:00
SLT43703701 Region: Facility Status: Status Date: Global Id: Global Id:
Lead Agency:
Lead Agency Case Number:
Latitude:
Longitude:
Case Type:
Case Worker: LOS ANGELES RWQCB (REGION 4) Case Worker: Local Agency: RB Case Number: File Location: Potential Media Affected: Potential Contaminants of Concern:

Click here to access the California GeoTracker records for this facility:

MAP FINDINGS Map ID Direction Distance Distance (ft.)Site EDR ID Number EPA ID Number (Continued) S110420938 Not reported Jet Fuel JP-8 Unknown Not reported Not reported Not reported Not reported Quantity Released: BBLS: Cups: CUFT: Gallons Gallons:
Grams:
Pounds:
Liters:
Ounces:
Pints:
Quarts:
Sheen:
Tons:
Evacuations:
Number of Injuries:
Number of Fatalities:
Description: 0
Per NRC Fax: The caller is reporting the discovery of an extremely strong jet fuel odor in his neighborhood coming from the LAX Airport. The caller stated that this is an ongoing issue, but the odor is extremely strong today. 8732 BLERIOT AVE 8732 BLERIOT AVE LOS ANGELES, CA 90045 9 ERNS 2008893737 N/A Click this hyperlink while viewing on your computer to access additional ERNS detail in the EDR Site Report. FRITO-LAY, INC 8731 BELLANCA LOS ANGELES, CA 90045 HIST CORTESE \$101296893 CORTESE: CORTESE Region: Facility County Code: Reg By: Reg Id: 19 LTNKA 900450507 FRITO-LAY, INC 8731 BELLANCA AVE WESTCHESTER, CA 90045 10 LUST S101587701 LUST STATE T0603701066 33.9582321 -118.3806045 LUST Cleanup Site Open - Inactive Region: Global Id: Latitude: Longitude: Case Type: TC3139641.1s Page 41 of 351

TC3139641.1s Page 38 of 351

MAP FINDINGS Map ID Distance (ft.)Site Database(s) EPA ID Number

FRITO-LAY, INC (Continued)

Status Date: Lead Agency: Case Worker: Local Agency: RB Case Number: LOC Case Number: 2008-05-14 00:00:00 LOS ANGELES, CITY OF TP LOS ANGELES, CITY OF 900450507 Not reported File Location:
Potential Media Affect:
Potential Contaminants of Concern:
Site History: Not reported Soil Diesel Not reported

Click here to access the California GeoTracker records for this facility:

LUST:

UST:
Global Id:
Contact Type:
Contact Name:
Organization Name:
Address:
City:
Email:
Phone Number: T0603701066
Regional Board Caseworker
YUE RONG
LOS ANGELES RWOCB (REGION 4)
320 W. 471 BT., SUITE 200
Los Angeles
yrong@waterboards.ca.gov
Not reported

Global Id: Contact Type: T0603701066 Local Agency Caseworker TERRENCE PALMER LOS ANGELES, CITY OF 221 N FIGUEROA ST STE 1500 LOS ANGELES Contact Type: Contact Name: Organization Nan Address: City:

LUST:

T0603701066 Other 1950-01-01 00:00:00 Leak Stopped Action Type: Date: Action: T0603701066 Action Type: Date: Action: Other 1950-01-01 00:00:00 Leak Discovery

T0603701066 Other 1950-01-01 00:00:00 Leak Reported

LUST REG 4:

Region: Regional Board: County: facid: Status: Substance: 4 04 Los Angeles 900450507 Leak being confirmed Diesel Not reported

TC3139641.1s Page 42 of 351

MAP FINDINGS Map ID EDR ID Numbe Database(s) EPA ID Number

FALMOUTH AVE & REDLANDS ST FALMOUTH AVE & REDLANDS ST LOS ANGELES, CA 90031

Click this hyperlink while viewing on your computer to access additional ERNS detail in the EDR Site Report.

7800 PASEO DEL RAY 7800 PASEO DEL RAY LOS ANGELES, CA 12 ERNS 93339940 N/A

Click this hyperlink while viewing on your computer to access additional ERNS detail in the EDR Site Report.

YOUR MAN TOURS, INC 8831 AVIATION BLVD INGLEWOOD, CA 90301 HIST CORTESE 1000351499 LUST CAD981660111 13

CORTESE: CORTESE Region: Facility County Code: Reg By: Reg Id: 19 LTNKA I-12588

LUST:
Region: STATE
Global Id: T0603730398
Latitude: 3.996477
Longitude: -118.37928
Case Type: LUST Cleanum
Status: Completed of Status STATE T0603703980 33.956477 -118.378268 LUST Cleanup Site Completed - Case Closed 1996-07-23 00:00:00 LOS ANGELES RWQCB (REGION 4) YR LOS ANGELES COUNTY I-12588

Site History: Not reported

Click field to access

LUST:
Global Id:
Contact Type:
Contact Name:
Organization Name:
Address:
City: IU603703980
Regional Board Caseworker
YUE RONG
LOS ANGELES RWOCB (REGION 4)
320 W. 4TH ST., SUITE 200
Los Angeles
yrong@waterboards.ca.gov
Not reported

City: Email: Phone Number

TC3139641.1s Page 44 of 351

1000351499

MAP FINDINGS

Map ID Direction EDR ID Number Database(s) EPA ID Number

FRITO-LAY, INC (Continued) S101587701

7/10/1987

Local Case No: Not reported
Case Type: Soil
Abatement Method Used at the Site:
Global ID: Not reported
W Global ID: Not reported
Staff: UNK
Local Agency: 19050 Excavate and Treat

MANCHESTER Not reported 7/10/1987

7/10/1987

Tank Closure Not reported
Corrosion
Tank
OLD CASENO WAS 005023
Not reported

Water System: Not reported Well Name: reported Approx. Dist To Production reported Approx. Dist To Production Well (ti): 5172.8214589510896410438407468 Source of Cleanup Funding: Tank Preliminary Site Assessment Workplan Submitted: Not reported Preliminary Site Assessment Workplan Submitted: Not reported Remediation Plan Submitted: Not reported Remediation Plan Submitted: Not reported Remediation Plan Submitted: Not reported Planted Remediation Planted Remediation Planted Remediation Planted Remediation Planted Remediation Planted Remediation Remedi Post Remedial Action Monitoring Began: Enforcement Action Date: Historical Max MTBE Date: Historical Max MTBE Date: Hist Max MTBE Conc in Goundwater: Hist Max MTBE Conc in Soil: Significant Interim Remedial Action Taken: GW Qualifier: Not reported Organization: Not reported Owner Contact: Not

Responsible Party: RP Address:

TRITO-LAY, INC 7701 LEGACY DR, PLAWO, TX 75024 LUST 33.9582321 / -1 Program: Lat/Long: Local Agency Staff: Beneficial Use: Priority: Cleanup Fund Id: Suspended: Assigned Name: Summary:

33,958223/1 /-1
PEJ
Not reported
GALS
Not reported
Out re

MAP FINDINGS Map ID Direction

EDR ID Number EPA ID Number

T0603703980

YOUR MAN TOURS, INC (Continued)

Global Id: Contact Type: Contact Name: Organization Name Address: City: Email: T0603703980 Local Agency Caseworker JOHN AWUJO LOS ANGELES COUNTY 900 S FREMONT AVE ALHAMBRA Not reported 6264583507 Phone Number

LUST:

Global Id: Action Type: Date: Action: Other 1950-01-01 00:00:00 Leak Discovery Global Id T0603703980 Action Type: Date: Action:

LUST REG 4:

UST REG 4:

Region:

4
Region:

4 Soil the Site: Tn603703980

How Leak Discovered: Tank Closure How Leak Shopped: Not reported Cause of Leak: UNK Leak Source: UNK Operator: UNK Operator: UNK Operator: DUPUIS, FRANK Water System: Not reported Well Name: Not reported Well Name: Approx. Dist To Production Vell (T): Source of Cleanup Funding: Preliminary Site Assessment Workplan Submi Preliminary Site Assessment Began:


3769.0492030089803361775305572

8/11/1992

6/5/1996 7/23/1996

TC3139641.1s Page 43 of 351

TC3139641.1s Page 45 of 351



MAP FINDINGS Map ID EDR ID Numbe Database(s) EPA ID Number LOS ANGELES, CA Click this hyperlink while viewing on your computer to access additional ERNS detail in the EDR Site Report. 15 EL SEGUNDO BATTERY SITE FUDS 1007212239 N/A EL SEGUNDO, CA FUDS: Federal Facility ID: CA9799F5350 J09CA0215 60989 EL SEGUNDO BATTERY SITE EL SEGUNDO CA Federal Facilit
FUDS #:
INST ID:
Facility Name
City:
State:
EPA Region:
County: UOS ANGELES County: Congressional District: US Army District: Fiscal Year: Los Angeles District (SPL) Los Angeles Di 2009 213-452-3920 Not reported Not reported Not reported OTHER CTC: Current Owner: FUDS Description Details Los Angeles Antiaircraft Artillery Battery Site No. 61 was located in an undeveloped area of the City of Los Angeles. It is now a residential rate bounded by Campdell and Waterview Streets to the north and south, respectively, and Vista Del Mar to th he west and Pershing Drive to the east. The site is a 0.55-acre parcel. The former site was gradually developed and now supports residential development owned by numerous property owners. No visible indication of AAA LA. Site 91 remains. This prope erty is known or suspected to contain millianty munitions and explainess of concern (e.g., unexploded ordnance) and therefore may present an explorive hearard. In December 1941, a six-block undeveloped area of the City of Los Angeles was reportedly acquired by the U.S. Army for use as an antaincraft battery. The battery was used for the harbor defense of Los Angeles from the end of December 1941 until Octo ober 1942. FUDS Current Program Details: FUDS Future Program Details TC3139641.1s Page 48 of 351

MAP FINDINGS Map ID Direction EDR ID Number Database(s) EPA ID Number Not reported
Ballona Creek
Not reported
Not (Continued) S109040557 Vehicle Id Number: CA/DOT/PUC/ICC Number: Report Date:
Comments:
Facility Telephone:
Waterway Involved:
Waterway:
Spill Site:
Cleanup By:
Containment:
What Happened:
Type:
Measure:
Other:
Date/Time:
Year:
Lincident Date:
Admin Agency: Los Angeles City Fire Department Not reported No Merchant/Business Admin Agency: Amount: Contained: Site Type: E Date: Substance: Quantity Re BBLS: Not reported Sewage Not reported CUFT: Gallons: Grams: Pounds: Liters: Ounces: Pints: Quarts: Sheen: Sheen: Tons: Unknown: Evacuations: Number of Injuries: Number of Fatalities: Description:

MAP FINDINGS Map ID Direction EDR ID Number Database(s) EPA ID Number CHMIRS S109040219 640 ISIS WESTCHESTER, CA 08-2003
4/5/2008 09-41-55 AM
4/5/2008 09-41-55 AM
Not reported
Not reported CHMIRS: OES Incident Number: OES notification: OES Date: OES Time: OES Time Incident Date: Date Completed: Date Completed: Property Use: Agency Id Number: Agency Id Number: Time Notified: Time Completed: Surrounding Area: Estimated Temperature: Special Studies 1: Special Studies 2: Special Studies 3: Special Studies 4: Special Studies 4: Special Studies 5: Special Studies 5: Special Studies 6: Specia Special Studies 5: Not reported Special Studies 5: Not reported Not Than Two Substances Involved?: Responding Agency Fersonel 61 Of Decordinariated: Not reported Responding Agency Personel # 07 linjuries: Not reported Responding Agency Personel # 07 linjuries: Not reported Others Number 08 linjuries: Not reported Vehicle Makey Number: Not reported Vehicle Makey Number: Not reported Vehicle Makey Number: Not reported Vehicle Indianame: Not reported Vehicle Indianame: Not reported Vehicle Indianame: Not reported CA/DOT/FUC/ICC Number: Not reported Vehicle Indianame: Not repo Not reported Company Name:
Reporting Officer Name/ID:
Report Date:
Comments:
Facility Telephone: Facility Telephone: Waterway Involved: Waterway: Spill Site: Cleanup By: Containment: What Happened: Type: Not reported Pacific Ocean Not reported Unknown Not reported Not reported Not reported Not reported Type: Not reported Not reported 2006 NRC 4/6/2006 12:00:00 AM Other: Date/Time: Year:
Agency:
Incident Date:
Admin Agency:
Amount:
Contained:
Site Type:

TC3139641.1s Page 46 of 351

MAP FINDINGS Map ID EDR ID Numbe Database(s) EPA ID Number AVIATION INGLEWOOD (FORMERLY BODYCOTE HINDERLITER) (Continued) STATE
Open - Site Assessment
1997-09-01 00:00:00
SL2041e1506
LOS ANGELES RWQCB (REGION 4)
Not reported Region: Facility Status: Status Date: Global Id: Lead Agency: Lead Agency Case Number: Not reported 33.954182434 -118.37702 Cleanup Program Site PGN Latitude: Longitude: Case Type: Case Worker Cleanup Program Site PGN
PGN
Not reported
0205
Regional Board
Aquifer used for drinking water supply, Other Groundwater (uses other than drinking water), Soil, Soil Vapor
Not reported
Aviation Inglewood is the current owner of the property located
Aviation Inglewood is the current owner of the property located
Aviation Inglewood is the current owner of the property located
Aviation Inglewood is the current owner of the property located
Aviation Inglewood is the current owner of the property located
Aviation Inglewood is the current owner of the property located
Aviation Inglewood is the current owner of the property located
Aviation Inglewood is the current owner of the property located
from approximately 1954 until 1970. Public records indicate that the
site was primarial buildings. The site was also utilized for auto service a
time was primarial buildings. The site was also utilized for auto service a
repair, truck delivery and are carges services. a furnitive year,
and the service of the property was lessed to a service from the time it was
vacant land. Numerous tenants occupied the site from the time it was
developed until 1950, when all site structures were demolished and
the entire property was lessed to Alamo for storage and rental of
their auto fleet. The site continues to be a rental parking lot. Local Agency: RB Case Number: File Location: Potential Media Affected Potential Contaminants of Concern: Site History: Click here to access the California GeoTracker records for this facility: ALAMO (SEE FILE #13957-2E) 9020 S AVIATION BLVD INGLEWOOD, CA ENVIROSTOR \$101480900 ENVIROSTOR: NVIROSTOR: Site Type: Site Type Detailed: Acres: NPL: Regulatory Agencies: Lead Agency: Program Manager: Supervisor: Historical * Historical Not reported NO NO NONE SPECIFIED NONE SPECIFIED Not reported * MMONROY * MMO/NEOY
Cleanup Chatsworth
19370021
Not reported
51
25 Char & Assess Grant (CERCLA 104)
Refer: Other Agency
1995-08-31 00:00:00
NONE SPECIFIED
NOT reported Supervisor: Division Branch: Facility ID: Site Code: Assembly: Senate: Special Program: Status: Status Date: Restricted Use: Restricted Use: Site Mgmt. Req.: Funding: Latitude: Longitude: Not reported 33.954444444444398 -118.3766666666701 TC3139641.1s Page 52 of 351

MAP FINDINGS Map ID Direction EDR ID Number Distance Distance (ft.)Site Database(s) EPA ID Number CHEVRON 256 MANCHESTER LOS ANGELES, CA 90003 HIST CORTESE \$110060515 CORTESE: CORTESE Region: Facility County Code: Reg By: Reg Id: 19 LTNKA 900030125 18 UNION BANK/ESTATE OF JOSEPH COLLINS SLIC S106386950 9007-9121 AVIATION INGLEWOOD, CA 90301 SLIC: Region: 4
Facility Status: Remediation
SLIC: 0205
Substance: VOCs
Staff: AH AVIATION INGLEWOOD (FORMERLY BODYCOTE HINDERLITER) 9007-9121 AVIATION BOULEVARD INGLEWOOD, CA 90301 SLIC: STATE Open - Site Assessment 2010-03-23 00:00:00 Region: Facility Status: Status Date: Global Id: 2010-03-23 00:00:00 SL2049F1725 LOS ANGELES RWQCB (REGION 4) Global Id:
Lead Agency:
Lead Agency:
Lead Agency:
Lead Agency:
Lead Agency:
Longitude:
Case Type:
Case Worker:
Local Agency:
RB Case Number:
Potential Media Affected:
Potential Contaminants of Concern: LOS ANGELES RWQC Not reported 33.959774 -118.376145 Cleanup Program Site PGN Not reported 0205B Regional Board
Aquifer used for drinking water supply, Soil, Soil Vapor
Aquifer used for drinking water supply, Soil, Soil Vapor
Other Chlorinated Hydrocarbons, Tetrachloroethylene (PCE),
Trichloroethylene (TCE), Diesel, Puel Oxygenates, Gasoline
Aviation Inglewood is the current owner of the property located
between 8007-9021. Aviation Boulevard in Inglewood, National Heat
Treating (NHT) formerly leased and operated a metal treating facility
on a portion of the property, located at 9117-9121 Aviation Boulevard
from approximately 1954 until 1970. Public records indicate that the
site was primarily improved between 1945 and 1960 with commercial and
industrial buildings. The site was also utilized for auto service &
repair, truck delivery and air cargo services, a lumber yard,
warehousing and for light manufacturing. Prior to 1945, the site was
developed until 1995, when all site structures were demolished and
the entire property was leased to Alamo for storage and rental of
their auto field. The site continues to be a rental parking lot. Regional Board Site History: Click here to access the California GeoTracker records for this facility TC3139641.1s Page 51 of 351

MAP FINDINGS Map ID Direction EDR ID Number Database(s) EPA ID Number ALAMO (SEE FILE #13957-2E) (Continued) S101480900 APN: Past Use: Potential COC: Confirmed COC: Potential Description: Alias Name: Alias Type: Alias Name: Alias Type: 19370021 Envirostor ID Number Alias Type:

Completed Info:
Completed Area Name:
Completed Sub Area Name:
Completed Document Type:
Completed Date:
Comments: PROJECT WIDE Not reported Site Screening 1994-10-25 00:00:00 Database verification , n project confirms NFA for DTSC. Completed Area Name: Completed Sub Area Name: Completed Document Type: Completed Date: Comments: PROJECT WIDE * Discovery 1982-02-26 00:00:00 Facility identified via LA Chamber of Commerce Bus. Dir 1966 Future Area Name:
Future Sub Area Name:
Future Document Type:
Future Due Date:
Schedule Area Name:
Schedule Sub Area Name:
Schedule Document Type: Not reported Schedule Due Date: Schedule Revised Date: ALAMO 9020 AVIATION BLVD. INGLEWOOD, CA 90301 18 LUST S108418307 LUST: Region: STATE STATE
T0603788512
33.954872
-118.376983
LUST Cleanup Site
Completed - Case Closed
2008-11-13 00:00:00
LOS ANGELES COUNTY
MRR Global Id: Latitude: Longitude: Case Type: Status: Status Date: Lead Agency: Case Worker: Case Worker:
Local Agency:
RB Case Number:
Not reported
LOC Case Number:
H10 Local Case Number:
H20 Local Case Num LOS ANGELES COUNTY Click here to access the California GeoTracker records for this facility LUST: Global Id: T0603788512 TC3139641.1s Page 53 of 351

MAP FINDINGS Map ID EDR ID Numbe Direction Distance Distance (ft.)Site Database(s) EPA ID Number

ALAMO (Continued) Contact Type: Contact Name

Local Agency Caseworker MANUEL R REGALADO LOS ANGELES COUNTY 900 S. FREMONT AVE. ALHAMBRA mregalad@dpw.lacounty.gov Not reported Organization Name: Address: City: Email: Phone Number: T0603788512

T0603788512
Regional Board Caseworker
YUE RONG
LUS ANGELES RWQCB (REGION 4)
320 W. 4TH ST., SUITE 200
Los Angeles
yrong@waterboards.ca.gov
Not reported Global Id: Contact Type: Contact Name: Organization Name Address:

City: Email: Phone Number:

LUST: Global Id: Action Type: T0603788512 Other 1950-01-01 00:00:00 Leak Reported Date: Action: T0603788512 Global Id: Action Type: Date: Action: Other 1950-01-01 00:00:00 Leak Discovery

Global Id: Action Type: Date: Action:

19 9110 SOUTH RAYFORD DRIVE ERNS 2007316426 9110 SOUTH RAYFORD DRIVE LOS ANGELES, CA 90045

<u>Click this hyperlink</u> while viewing on your computer to access additional ERNS detail in the EDR Site Report.

TC3139641.1s Page 54 of 351

MAP FINDINGS Map ID Direction EDR ID Numbe Distance (ft.)Site Database(s) EPA ID Number (Continued) Not reported
Not reported
2007
City of Los Angeles
City of Los Angeles
1/28/2007 1/2:00:00 AM
Los Angeles City Fire Department
Not apported
Residence
Not reported
Sewane Other: Date/Time: Year:
Agency:
Incident Date:
Admin Agency
Amount:
Contained:
Site Type:
E Date: E Date: Substance: Quantity Released: BBLS: Cups: CUFT: Liters:
Ounces:
Pints:
Quarts:
Sheen:
Tons:
Unknown:
Evacuation RP Sates: Main sewer line blockage caused a released a maintenance hole and a residence. 100 gallons into a storm drain. MERLE NORMAN COSMETICS HIST CORTESE U001561873 21 9130 BELLANCA AVE LOS ANGELES, CA 90045 CORTESE: CORTESE 19 LTNKA 900450398 Reg By: Reg Id: 21 MERLE NORMAN COSMETICS 9130 BELLANCA AVE LUST S104159631 N/A WESTCHESTER, CA 90045 LUST: Region: Global ld: Latitude: STATE
T0603701062
33.9533822
-118.3803174
LUST Cleanup Site
Completed - Case Closed
1997-03-24 00:00:00
LOS ANGELES RWQCB (REGION 4)
yes Longitude: Case Type: Status: Status Date: Lead Agency: Case Worker: Local Agency: YR LOS ANGELES, CITY OF TC3139641.1s Page 56 of 351

MAP FINDINGS Map ID Direction Distance Distance (ft.)Site EDR ID Number Database(s) EPA ID Number 7341 VISTA DEL MAR LANE 7341 VISTA DEL MAR LANE LOS ANGELES, CA ERNS 2007302733 Click this hyperlink while viewing on your computer to access additional ERNS detail in the EDR Site Report. 20 CHMIRS \$109040586 7341 VISTA DEL MAR LANE LOS ANGELES, CA 90065 OS ANGELES, CA 90065
CHMIRS:
OES Incident Number:
OES notification:
OES Date:
OES Time:
Incident Date:
Date Completed:
Property Use:
Agency Id Number:
Agency Incident Number: 07-0622 1/28/2007 05:40:17 PM Not reported Not reported Not reported Not reported Not reported Agency Incident Number:
Not reported
Agency Incident Number:
Not reported
Agency Incident Number:
Not reported
Not reported
Not reported
Not reported
Not reported
Not reported
Surrounding Area:
Not reported
Estimated Temperature:
Not reported
Special Studies 1:
Not reported
Special Studies 2:
Not reported
Special Studies 3:
Not reported
Special Studies 4:
Not reported
Special Studies 5:
Not reported
Note Than Two Subances Involved?
Not reported
Note Than Two Subances Involved?
Resp Agnay Personel # Of Fatalities
Resp Angry Personel # Of Fatalities
Others Number Of Injuries:
Others Number Of Injuries:
Others Number Of Injuries:
Others Number Of Decontaminated:
Others Number Of Decontaminated
Ot Not reported
Not reported Venide License Trauman.
Vehide Statz:
Vehide Id Number:
Vehide Statz:
Vehide Id Number:
Company Name:
Reporting Officer Name/ID:
Report Date:
Comments:
Facility Telephone:
Waterway:
Vetareway involved:
Waterway:
Spill Ste

MAP FINDINGS Map ID Direction Distance Distance (ft.)Site EDR ID Number EPA ID Number MERLE NORMAN COSMETICS (Continued) S104159631 RE Case Number: 900450398
LOC Case Number: Not reported
File Location: Not reported
Potential Media Affect: Aquifer used for drinking water supply
Potential Contaminants of Concern: Gasoline
Site History: Not reported Click here to access the California GeoTracker records for this facility: Click here to access t LUST: Global Id: Contact Type: Contact Name: Organization Name: Address: City: Email: Phone Number: T0603701062 T0603701062
Regional Board Caseworker
YUE RONG
LOS ANGELES RWOCB (REGION 4)
320 W. 4TH ST., SUITE 200
Los Angeles
yrong@waterboards.ca.gov
Not reported Global Id: Contact Type: Contact Name: Organization Name: Address: City: Email: T0603701062 Local Agency Caseworker ELOY LUNA LOS ANGELES, CITY OF 200 North Main Street, Suite 1780 LOS ANGELES loly, luna @lacity.org Not reported Phone Number LUST: Global Id: Action Type: Date: Action: T0603701062 Other 1950-01-01 00:00:00 Leak Reported 4 04 Los Angeles 900450398 Case Closed Gasoline Not reported Not reported Region:
Regional Board:
County:
facid:
Status:
Substance:
Substance Quantity:
Local Case No: Not reported Groundwater t the Site: T0603701062 Not reported UNK 19050 ARBOR VITAE ST Not reported Not reported Case Type: Abatement Meth Global ID: W Global ID: Staff: Staff: UNK
Local Agency: 1905.0
Cross Street: ARBOR VITA
Enforcement Type: Not reported
Date Leak First Reported:
Date Leak Record Entered: 5/24/1990
Date Cenfirmation Began: Not reported
Date Leak Stopped: Not reported 5/1/1990

20

MAP FINDINGS Map ID EDR ID Numbe Distance (ft.)Site Database(s) EPA ID Number

MERLE NORMAN COSMETICS (Continued)

Date Case Last Changed on Database:
Date the Case was Closed:
How Leak Discovered:
How Leak Stopped:
Not reported
Cause of Leak:
Not reported
Leak Source:
Not reported
ON ON TEMPORE 3/8/1999 3/24/1997

4307.2501305219284684060377732

Date Case Last Changed on Database: 38
Date the Case was Closed: 32
How Leak Discovered: Not reported
Cause of Leak: Not reported
Cause of Leak: Not reported
Leak Source: Not reported
Leak Source: Not reported
Leak Source: Not reported
Uperator: Not reported
Discovered: Not reported Not reported Not reported Not reported 5/1/1990 5/1/1990 Not reported 10/5/1996 Not reported Not reported Not reported Not reported Not reported

Organization:
Owner Contact:
Responsible Party:
RP Address:

Not reported MERLE NORMAN COSMETICS 9130 BELLANCA AVE., LOS ANGELES CA 90045

9130 BELLANCA AVE., LOS ANGELES CA 90045 LUST 33.9533822 / 1 PEI Not reported Not reported Not reported Not reported Not reported Ott reported Ott reported Ott reported Not reported Not reported RP Address: Program: Lat/Long: Local Agency Staff: Beneficial Use: Priority: Cleanup Fund Id:

OLD CASE

22 BARNES WHOLESALE INC LUST U003777118 N/A 740 S GLASGOW AVE

INGLEWOOD, CA 90301 LUST: Reg

Region: Global Id: Latitude: Longitude: Case Type: Status: Status Date: Lead Agency: Case Worker: Local Agency: RB Case Number: File Location STATE STATE
T1000000193
33.956305
-118.371804
LUST Cleanup Site
Open - Verification Monitoring
2008-08-12 00:00:00
LOS ANGELES COUNTY
JOA JOA LOS ANGELES COUNTY Not reported 013102-013378 File Location: Potential Media Affect: Not reported Not reported

TC3139641.1s Page 58 of 351

U003777118

TC3139641.1s Page 59 of 351

MAP FINDINGS Map ID

HERTZ CORPORATION (Continued) S106448063

LUST: Global Id: T0603732721 ENFORCEMENT 2004-05-11 00:00:00 Staff Letter Action Type: Date: Action:

T0603732721 Action Type Date: Action: RESPONSE 2009-08-17 00:00:00 Soil and Water Investigation Report

Global Id: Action Type Date: Action: T0603732721 RESPONSE 2008-01-15 00:00:00 Soil and Water Investigation Workplan

Global Id: Action Type Date: Action: T0603732721 ENFORCEMENT 2009-03-09 00:00:00 Staff Letter T0603732721 ENFORCEMENT 2009-06-15 00:00:00 Staff Letter Global Id: Action Type Date: Action:

T0603732721 RESPONSE Date: Action: 2008-06-15 00:00:00 Soil and Water Investigation Report

Global Id: Action Type: Date: Action: T0603732721 RESPONSE 2008-04-15 00:00:00 Monitoring Report - Quarterly

Global Id T0603732721 Action Type: Date: Action: RESPONSE 2009-04-15 00:00:00 Monitoring Report - Quarterly

Global Id: T0603732721 Action Type: Date: Action: RESPONSE 2009-07-15 00:00:00 Monitoring Report - Semi-Annually

T0603732721 ENFORCEMENT 2008-03-05 00:00:00 Staff Letter T0603732721 ENFORCEMENT 2007-11-21 00:00:00 Staff Letter Global Id: Action Type Date: Action:

T0603732721 Global Id:

TC3139641.1s Page 60 of 351

S106448063

EDR ID Numbe

Database(s) EPA ID Number

MAP FINDINGS

Map ID Direction EDR ID Number Database(s) EPA ID Number

BARNES WHOLESALE INC (Continued)

Potential Contaminants of Concern: Not reported Site History: Not reported

Click here to access the California GeoTracker records for this facility:

LUST: Global Id: Contact Type:

T10000000193 T1000000193 Local Agency Caseworker JOHN AWUJO LOS ANGELES COUNTY 900 S FREMONT AVE ALHAMBRA Not reported 6264583507 Contact Name: Organization Name Address: Phone Number

HERTZ CORPORATION 9000 AIRPORT BLVD. LOS ANGELES, CA 90045 LUST:

Region:
Global Id:
Latitude:
Longitude:
Case Type:
Status:
Status Date:
Lead Agency:
Case Worker. STATE T0603732721 33.95501 -118.385764 Longitude: -118.387576
Case Type: LUST Cleanup Site
Status: Open - Remediation
Status Date: 2011-04-29 00:00:00
Lead Agency: LOS ANGELES RWOCB (REGION 4)
JH
Local Agency: LOS ANGELES, CITY OF
87 Case Number: LOS ANGELES, CITY OF
87 Case Number: Not reported
File Location: Not reported
Potential Contannianats of Concern: Other Solvent or Non-Petroleum Hydrocarbon
Site History:

Click here to access the California GeoTracker records for this facility

LUST: Global Id: Contact Type: Contact Name T0603732721 Local Agency Caseworker MARCUS LOOK LOS ANGELES, CITY OF 200 N. MAIN ST. RM. 970 LOS ANGELES Not reported Not reported Organization Name: Address: City: Email: Phone Number: Global Id: Contact Type: Contact Name T0603732721 T0603732721
Regional Board Caseworker
JAY HUANG
LOS ANGELES RWQCB (REGION 4)
320 WEST 4TH STREET, SUITE 200
LOS ANGELES
jhuang@waterboards.ca.gov
2135766711 Organization Name Address:

City: Email: Phone Number:

MAP FINDINGS Map ID Direction

EDR ID Number EPA ID Number

3/1/2004

HERTZ CORPORATION (Continued)

Global Id:

Action Type: Date: Action: RESPONSE 2009-05-15 00:00:00 Soil and Water Investigation Workplan

Global Id: Action Type Date: Action: T0603732721 Other 1950-01-01 00:00:00 Leak Discovery Global Id: Action Type: Date: Action:

T0603732721 RESPONSE 2006-07-19 00:00:00 Final Remedial Action Report / Corrective Action Report

Global Id: Action Type: Date: Action: T0603732721 ENFORCEMENT 2009-05-29 00:00:00 Staff Letter T0603732721


Action To Date: Action: 2004-06-15 00:00:00 Other Report / Document Global Id: Action Type: Date: Action: T0603732721 REMEDIATION 1950-01-01 00:00:00 Excavate and Dispos

Global Id: Action Type: Date: Action: T0603732721 Other 1950-01-01 00:00:00 Leak Reported

4 04 Los Angeles 900450670 Pollution Charac Hydrocarbons Not reported Not reported Region: Regional Board: County: facid: Status: Substance: Substance Quantity: Local Case No:

Not reported Groundwater t the Site: T0603732721 Not reported JH 19050 ARBOR VITAE SEL 9/10/2003 Case Type: Abatement Met Global ID: W Global ID: Staff: Staff: uri
Local Agency: 19050
Cross Street: ARBOR VITA
Enforcement Type: SE
Date Leak First Reported:
Date Leak Record Entered: Not reported
Date Leak Stopped: Not reported
Not reported
Not reported

TC3139641.1s Page 61 of 351



MAP FINDINGS Map ID EDR ID Numbe Distance (ft.)Site Database(s) EPA ID Number Number of Fatalities: Description: emergency shut-off valve malfunctioned on fueling nozzle HERTZ RENT-A-CAR 23 HIST CORTESE 1000423725 LUST CAD981382997 9029 AIRPORT BLVD LOS ANGELES, CA 90045 CORTESE: Region: Facility County Code: CORTESE 19 LTNKA 900450298 LUST:
Region:
Global Id:
Latitude:
Longitude:
Case Type:
Status:
Status Date:
Lead Agency:
Case Worker:
Local Agency:
RB Care STATE T0603701052 33.954791 -118.3858725 LUST Cleanup Site Completed - Case Closed 1998-12-02 00:00:00 LOS ANGELES, CITY OF WR LOS ANGELES, CITY OF Local Agency: RB Case Number: LOC Case Number RB Case Number: 900450298
LOC Case Number: Not reported
File Location: Not reported
File Location: Other Groundwater (uses other than drinking water)
Potential Contaminants of Concern: Gasoline
Site History: Not reported Click here to access the California GeoTracker records for this facility: Click here to access

LUST:
Global Id:
Contact Type:
Contact Name:
Organization Name:
Address:
City:
Email:
Phone Number: T0603701052
Regional Board Caseworker
YUE RONG
LOS ANGELES RWOCB (REGION 4)
32 0W. 41h St., SUITE 200
Los Angeles
yrong@waterboards.ca.gov
Not reported Phone Number: Global Id: Contact Type: Contact Name: Organization Name: Address: City: Email: Phone Number: T0603701052 Local Agency Caseworker TBD LOS ANGELES, CITY OF 200 N. MAIN ST. RM. 970 LOS ANGELES Not reported 2139783722 LUST: Global ld: Action Type: Date: Action: T0603701052 Other 1950-01-01 00:00:00 Leak Stopped TC3139641.1s Page 64 of 351

MAP FINDINGS EDR ID Number EPA ID Number (Continued) special Studies 2: Net reported.
Special Studies 3: Not reported.
Special Studies 3: Not reported.
Special Studies 4: Not reported.
Special Studies 4: Not reported.
Special Studies 5: Not reported.
More Than Two Substances Involved?:
Resp Agnoy Personal # OI Decontaminated:
Responding Agency Personal # OI Patallities:
Others Number OI Decontaminated:
Others Number OI Decontaminated:
Others Number OI Decontaminated:
Vehicle Makely year.
Vehicle License Number:
Vehicle State:
Vehicle Makely Patallities:
Vehicle Makely Patallities:
Vehicle Makely Patallities:
Vehicle State:
Vehicle State S105639828 Not reported Company Name:
Reporting Officer Name/ID:
Report Date:
Comments:
Facility Telephone: Waterway: Spill Site: Cleanup By: YES
Not reported
Not reported
hertz rent-a-car
Not reported
Hertz corp
0600/02aug95
Not reported
NO
OTHER
Not reported Cleanup By:
Containment:
What Happened:
Type:
Measure:
Other:
Date/Time:
Year:
Agency:
Incident Date:
Admin Agency:
Amount:
Contained:
Site Type:
E Date:
Substance: E Date: Substance: Quantity Re BBLS: Cups: CUFT: Gallons: Grams: Pounds: diesel
Not reported
Not No

Map ID Direction

MAP FINDINGS Map ID Direction Distance Distance (ft.)Site EDR ID Number EPA ID Number HERTZ RENT-A-CAR (Continued) 1000423725 Global Id: Action Type: Date: Action: Other 1950-01-01 00:00:00 Leak Discovery Global Id: Action Type: Date: Action: T0603701052 Other Other 1950-01-01 00:00:00 Leak Reported 4
04
Los Angeles
900450298
Case Closed
Gasoline
Not reported
Not reported
Groundwater
15ed at the Site:
T0603701052
Not reported
UNK
19050
"OR VITI" LUST REG 4: Region: Regional Board: County: facid: facid: Status: Substance: Substance Quantity: Local Case No: Case Type: Abatement Method Usi Global ID: W Global ID: Staff: Not reported Global ID: T0603701052.

Vi Global ID: Not reported UNK UNK Global ID: Not reported UNK UNK UNK Global ID: Not reported UNK UNK UNK Global ID: Not reported UNK UNK Global ID: Not reported UNK UNK Global ID: Not reported UNK MITTER Cone in Soil: Significant Interim Remedial Action Taken: GW Qualifier: Not reported Not reported UNK Global ID: Not reported UNK Global UNK 19050 ARBOR VITAE ST Not reported 12/1/1992 12/1/1992 Tank Closure
Not reported
UNK
UNK
OLD#960321-01 6063.4121709935314272397998482 UNK
Not reported
Not reported
11/20/1995
2/27/1996
Not reported

22

MAP FINDINGS Map ID

EDR ID Numbe Distance (ft.)Site Database(s) EPA ID Number

HERTZ RENT-A-CAR (Continued)

Organization: Owner Contact:

Not reported Not reported HERTZ 225 BRAE BLVD PARK RIDGE NJ 07656-0713 LUST 33.954791/-1 Responsible Party: RP Address: Program: Lat/Long: Lat/Long: Local Agency Staff: Beneficial Use: Priority: Cleanup Fund Id: Suspended: Assigned Name: Summary:

33.954791 / -1
PEU
Not reported
Not rep

HARRY'S AIRPORT GARAGE 9131 AVIATION BLVD S INGLEWOOD, CA 90301 LUST S103891278

LUST:

JUST:
Region:
Global id:
17683704883
Global id:
33.952482
Longlude:
-118.3771413
Case Type:
LUST Cleanup Site
Status:
Open. Remediation
Status:
Open. Remediation
Status Date:
2010-09-21 0000000
Lead Agency:
LoS ANGELES RWOCE (REGION 4)
MT
Local Agency:
LOS ANGELES COUNTY
RB Case Number:
LOCA SANGELES COUNTY
RB Case Number:
Not reported
File Location:
Potential Media Affect:
Aquifer used for drinking water supply
Potential Contaminants of Concern:
State History:
Not reported

Click here to access the California GeoTracker records for this facility:

LUST: Global Id: Contact Type: Contact Name rd Casaworker

Regional Board Caseworker MARYAM TAIDY LOS ANGELES RWQCB (REGION 4) 320 W. 4TH ST., SUITE 200 LOS ANGELES mtaidy@waterboards.ca.gov Organization Name: Address: City: Email: Phone Number: 2135766741

Global Id: T0603704863 T0603704863 Local Agency Caseworker JOHN AWUJO LOS ANGELES COUNTY 900 S FREMONT AVE ALHAMBRA Not reported 6264583507 Organization Name Address: City: Email: Phone Number:

TC3139641.1s Page 66 of 351

S103891278

MAP FINDINGS Map ID EDR ID Numbe Database(s) EPA ID Number

HARRY'S AIRPORT GARAGE (Continued)

Action Type: Date: Action: RESPONSE 2006-04-15 00:00:00 Interim Remedial Action Plan

Global Id: Action Type T0603704863 RESPONSE 2008-07-29 00:00:00 Well Installation Report Date: Action: Global Id: T0603704863 Action Type: Date: Action:

ENFORCEMENT 2003-01-26 00:00:00 Technical Corresponde T0603704863

Action Type: Date: Action: ENFORCEMENT 2009-01-06 00:00:00 Staff Letter T0603704863 RESPONSE 2008-10-15 00:00:00 Monitoring Report - Quarterly Global Id: Action Type Date: Action:

Global Id:

Global Id: T0603704863 RESPONSE 2009-01-15 00:00:00 Remedial Progress Report Action Type: Date: Action:

T0603704863 Global Id: RESPONSE 2006-04-15 00:00:00 Monitoring Report - Quarterly Action Type Date: Action:

T0603704863 RESPONSE 2009-02-09 00:00:00 Correspondence T0603704863 RESPONSE 2009-04-15 00:00:00 Well Installation Repo Global Id: Action Type Date: Action:

Global Id: Action Type: Date: Action: T0603704863 ENFORCEMENT 2003-08-28 00:00:00 Staff Letter Global Id: T0603704863 Action Type Date: Action: RESPONSE 2009-10-15 00:00:00 Monitoring Report - Quarterly

T0603704863 RESPONSE 2009-07-15 00:00:00 Global Id: Action Type Date:

TC3139641.1s Page 68 of 351

S103891278

MAP FINDINGS

Map ID Direction EDR ID Number EPA ID Number

HARRY'S AIRPORT GARAGE (Continued)

LUST: Global Id: Action Type: T0603704863 ENFORCEMENT Date: Action: 2006-01-31 00:00:00 Staff Letter Global Id: T0603704863

Global Id

Action Type: Date: Action: RESPONSE 2003-09-27 00:00:00 Soil and Water Invest otion Report

Action Type: Date: Action: RESPONSE 2010-10-15 00:00:00 Monitoring Report - Semi-Annually

T0603704863 RESPONSE 2010-09-01 00:00:00 Other Workplan Action Type: Date: Action: T0603704863 RESPONSE 2007-08-20 00:00:00 Interim Remedial Action Plan Action Type: Date: Action:

Global Id: Action Type Date: Action: T0603704863 RESPONSE 2010-03-18 00:00:00 Clean Up Fund - 5-Year Review Summary

T0603704863 ENFORCEMENT 2007-08-13 00:00:00 Staff Letter Global Id: Action Type Date: Action:

Global Id: Action Type: Date: Action: T0603704863 RESPONSE 2008-04-15 00:00:00 Monitoring Report - Quarterly Global Id: Action Type: Date: Action: 2005-04-15 00:00:00

Monitoring Report - Quarterly Global Id: Action Type: Date: Action: T0603704863 RESPONSE 2005-07-15 00:00:00 Monitoring Report - Quarterly

T0603704863 RESPONSE 2005-09-23 00:00:00 Request for Closure Date: Action: Global Id-T0603704863

MAP FINDINGS

Map ID Direction EDR ID Number EPA ID Number

HARRY'S AIRPORT GARAGE (Continued)

Monitoring Report - Semi-Annually

T0603704863 RESPONSE 2009-12-03 00:00:00 Interim Remedial Acti Global Id: Action Type: Date: Action:

T0603704863 RESPONSE 2010-01-15 00:00:00 Monitoring Report - Semi-Annually Global Id: Action Type: Date: Action:

T0603704863 Global Id: RESPONSE 2011-01-15 00:00:00 Monitoring Report - Semi-Annually Action Type Date: Action:

T0603704863 Global Id: Action Type: Date: Action: ENFORCEMENT 2003-02-10 00:00:00 Staff Letter

T0603704863 RESPONSE 2010-07-15 00:00:00 Monitoring Report - Semi-Annually Global Id: Action Type Date: Action:

Global Id: Action Type Date: Action: T0603704863 RESPONSE 2010-04-15 00:00:00 Monitoring Report - Semi-Annually

Global Id: Action Type Date: Action: T0603704863 ENFORCEMENT 2007-09-17 00:00:00 Waste Discharge Requirements

Date: Action: 2010-06-14 00:00:00 Interim Remedial Action Report

Global Id: Action Type: Date: Action: T0603704863 ENFORCEMENT 2002-10-16 00:00:00 Staff Letter Global Id: T0603704863

RESPONSE 2006-10-15 00:00:00 Monitoring Report - Quarterly Action Type Date: Action: Global Id: T0603704863

T0603/04863 RESPONSE 2002-11-15 00:00:00 Other Report / Document Action Type: Date: Action:

HARRY'S AIRPORT GARAGE (Continued) Global Id: Action Type: T0603704863 RESPONSE

2003-04-15 00:00:00 Soil and Water Investi Date: Action:

Global Id: T0603704863 Action Type: Date: Action: RESPONSE 2003-04-15 00:00:00 Monitoring Report - Quarterly

Global Id: Action Type: Date: Action: T0603704863 ENFORCEMENT 2010-09-22 00:00:00 Staff Letter T0603704863

Action Type: Date: Action: Other 1950-01-01 00:00:00 Leak Discovery Global Id: Action Type: Date: Action: T0603704863 RESPONSE 2011-05-27 00:00:00 Interim Remedial Action Report

Global Id: Action Type Date: Action: T0603704863 ENFORCEMENT 2009-06-15 00:00:00 Staff Letter Global Id: Action Type: Date: Action: T0603704863 REMEDIATION 1950-01-01 00:00:00 Soil Vapor Extraction w/Other

Global Id: Action Type: Date: Action: T0603704863 RESPONSE 2007-04-15 00:00:00 Monitoring Report - Quarterly

Global Id: Action Type: Date: Action: T0603704863 Other 1950-01-01 00:00:00 Leak Reported Global Id: Action Type: T0603704863 RESPONSE Date: Action: 2009-02-09 00:00:00 Other Report / Document

RESPONSE 2007-10-15 00:00:00 Monitoring Report - Quarterly Date: Action: T0603704863 RESPONSE Action Type:

TC3139641.1s Page 70 of 351

S103891278

MAP FINDINGS Map ID Direction Distance EDR ID Numbe Database(s) EPA ID Number

HARRY'S AIRPORT GARAGE (Continued)

Not reported Not reported 7/11/2002 159 11.2 Not reported

RRY'S AIRPORT GARAGE (Continued)
Post Remedial Action Monitoring Began:
Enforcement Action Date:
Historical Max MTBE Date:
Historical Max MTBE Date:
Hist Max MTBE Cone in Groundwater:
Hist Max MTBE Cone in Soil:
Significant Interim Remedial Action Taken:
GW Qualifier:

Cyanization:
Ovarier Contact:
Not reported
Ovarier Contact:
Not reported
Ovarier Contact:
Not reported
Assigned Magney Staff:
Not reported
Ovarier Contact:
Not reported
Ovarier Contact:
Not reported
Ovarier Contact:
Not reported
Ovarier Contact:
Not reported
Not reported
October Staff:
Not reported
Not reported
Assigned Name:
Not reported
Not reported Not reported
Not reported
Not reported
MR. HARRY ACQUARELLI
6632 W. 87TH ST.
LUST
33.9529482 / -1
Not reported

HARRY'S AIRPORT GARAGE 24 HIST CORTESE \$104565603

CORTESE:

CORTESE 19 LTNKA R-09799

BODYCOTE HINDERLITER 9121 AVIATION SLIC S104404753 N/A INGLEWOOD, CA 90304

SLIC: Region: Facility Status: SLIC: Site Ass 0205B Substance: Staff: VOCs AH

Cortese S102428214
HIST CORTESE N/A
LUST COLLINS TRUST 9121 AVIATION BLVD INGLEWOOD, CA 903

MAP FINDINGS

Cortese:
Region:
Envirostor Id:
Site/Facility Type
Cleanup Status:
Status Date:
Site Code:
Latitude: CORTESE Not reported Not reported Not reported Not reported Not reported Not reported

TC3139641.1s Page 72 of 351

EDR ID Number

MAP FINDINGS Map ID Direction EDR ID Number Database(s) EPA ID Number

HARRY'S AIRPORT GARAGE (Continued)

Date: Action: T0603704863 RESPONSE 2011-01-21 00:00:00 Remedial Progress Report Action Type: Date: Action:

Global Id: Action Type: Date: Action: T0603704863 RESPONSE 2004-07-15 00:00:00 Monitoring Report - Quarterly

T0603704863 RESPONSE 2004-10-15 00:00:00 Monitoring Report - Quarterly

LUST REG 4:

LUST REG 4:
Regions 4
Regional Board: 4
Regional Board: 04
County: Los Angeles
Isaid: R. 99799
Status: Pollution Charac
Substance Guantily: Not reported
Substance Guantily: Not reported
Local Case No: Not reported
Local Case No: Not reported
Abatement Method Used at the Site.
Global ID: Not reported
Global ID: Not reported
Staff: C. CC
Local Agency: 19000
Table Leak Discovered: ARBOR VITAE
Enflorcement Type: SEL
John Leak First Reported: SEL
Date Leak First Reported: Not reported
Date Leak Rord Entered: Not reported
Date Confirmation Began: 3/10/1999
Date Leak Stopped: Not reported
Date Confirmation Began: 3/10/1999
Date Leak Stopped: Not reported
Date Leak Discovered: Not reported
Date Leak Discovered: Not reported
Date Leak Stopped: Not reported
How Leak Discovered: Not reported
How Leak Discovered: Not reported
Not Leak Discovered: Not reported
Not Leak Discovered: Not reported
Not reported 4 04 Los Angeles R-09799 Pollution Characterization Gasoline Not reported Not reported Groundwater

Not reported

4/29/1999

How Leak Stopped: Cause of Leak: Leak Source: Operator: Water System: Not reported Not reported Tank Not reported Not reported

3344.1819139337594765239051362

Water System: Not reported Well Name: Not reported Approx. Dist To Production Well (ft): Source of Cleanup Funding: Preliminary Site Assessment Workplan Su Preliminary Site Assessment Began: Pollution Characterization Began: Remediation Plan Submitted: Remedial Action Underway: Tank : 11/14/2001 7/11/2002 8/28/2003 Not reported Not reported Map ID Direction Distance Distance (ft.)Site

EPA ID Number S102428214

COLLINS TRUST (Continued)

LLINS TRUST (Continued)
Longitude:
EPA id:
Owner:
Enf Type:
Enf Type:
Effective Date:
Order No:
Region:
WDID:
Wates Discharger System Num:
Solid Waste Id Num:
Waste Management Unit Name:
Agency Name: Not reported Not reported Bodycote Hinderliter CAO 10/27/1999 99-005 4SLIC205B CORTESE

Region: Envirostor Id: Site/Facility Type: Cleanup Status: Status Date: Site Code: Latitude: Longitude: EPA Id: Owner: Not reported Bodycote Hin CAO 10/27/1999 Owner: Enf Type: Effective Date: Effective Date:
Order No:
Region:
WDID:
Swat R:
Waste Discharger System Num:
Solid Waste Id Num:
Waste Management Unit Name:
Agency Name: R4-1999-0101 4SLIC205B

CORTESE:

Region: Facility County Code: Reg By: Reg Id: LTNKA R-23232

usty Id:

LUST:
Region:
Global Id:
Latitude:
Longitude:
Case Type:
Status:
Status Date:
Lead Agency:
Case Worker:
Local Agency:
LOC Case Worter:
LOC Case Worte STATE T0603705393 33.953192 -118.377519 LUST Cleanup Site LUST Cleanup Site Completed - Case Closed 1997-01-28 00:00:00 LOS ANGELES COUNTY JOA LOS ANGELES COUNTY R-23232 Not reported Not reported Not reported Soil

TC3139641.1s Page 71 of 351

TC3139641.1s Page 73 of 351

MAP FINDINGS Map ID

Distance (ft.)Site Database(s) EPA ID Number

COLLINS TRUST (Continued)

Potential Contaminants of Concern: Other Solvent or Non-Petroleum Hydrocarbon Site History: Not reported

Click here to access the California GeoTracker records for this facility T0603705393

LUST:
Global Id:
Contact Type:
Contact Name:
Organization Name
Address:
City Local Agency Caseworker JOHN AWUJO LOS ANGELES COUNTY 900 S FREMONT AVE ALHAMBRA Not reported 6264583507 City: Email: Phone Number:

1U603705393
Regional Board Caseworker
YUE RONG
LOS ANGELES RWOCB (REGION 4)
320 W. 4TH ST., SUITE 200
Los Angeles
yrong@waterboards.ca.gov
Not reported Global Id: Contact Type: Contact Name: Organization Na Address:

LUST:

Global Id: Action Type: Date: Action: T0603705393 Other 1950-01-01 00:00:00 Leak Stopped Global Id: Action Type: Date: Action: T0603705393 Other 1950-01-01 00:00:00 Leak Discovery T0603705393

Global Id: Action Type: Date: Action: Other 1950-01-01 00:00:00 Leak Reported

LUST REG 4:

4
04
Los Angeles
R-23232
Case Closed
Hydrocarbons
Not reported
Soil
the Site:
T0603705393
Not reported
UNIK Region: Regional Board: County: facid: facid:
Status:
Substance:
Substance Quantity:
Local Case No:
Case Type:
Abatement Method Used at
Global ID:
W Global ID:
Staff:

Local Agency: Cross Street:

TC3139641.1s Page 74 of 351

S102428214

MAP FINDINGS Map ID EDR ID Numbe Database(s) EPA ID Number

COLLINS TRUST PROPERTY FORMER (Continued)

Latitude:
Longitude:
Case Type:
Status:
Status Date:
Lead Agency:
Case Worker:
Local Agency:
RE Case Number:
LOC Case Number: 33.9532745647437 -118.377342224121 LUST Cleanup Site Completed - Case Closed 2011-02-15 00:00:00 LOS ANGELES RWQCB (REGION 4)

WXT LOS ANGELES COUNTY R-23231 017720-023231

File Location:
Potential Media Affect:
Potential Contaminants of Concern: GITZ-04/25-23 Regional Board Aquifer used for drinking water supply Other Solvent or Non-Petroleum Hydrocarbon, Waste Oil / Motor / Hydraulic / Lubricating Not reported

Site History:

Click here to access the California GeoTracker records for this facility:

LUST: Global Id: Contact Type: T0603705392 Regional Board Caseworker DAVID M. BJOSTAD LOS ANGELES RWQCB (REGION 4) 320 W. 4th Street, Suite 200 Los Angeles Contact Type: Contact Name: Organization Name: Address: City: Email: Phone Number:

Not reported Not reported T0603705392 Global Id: Global Id:
Contact Type:
Contact Name:
Organization Name:
Address:
City:
Email:
Phone Number: LOS ANGELES COUNTY
900 S. FREMONT AVE.
ALHAMBRA

pgharibians@dpw.lacounty.gov Not reported

LUST: Global ld: T0603705392 Other 1950-01-01 00:00:00 Leak Stopped Action Type: Date: Action: T0603705392 ENFORCEMENT 2009-06-11 00:00:00 Staff Letter Global Id: Action Type: Date: Action:

Global Id: Action Type Date: Action: T0603705392 RESPONSE 2009-07-10 00:00:00 Other Report / Document

T0603705392 ENFORCEMENT 2011-02-15 00:00:00 Closure/No Further Action Letter Global Id: Action Type: Date: Action:

TC3139641.1s Page 76 of 351

S102428212

MAP FINDINGS

Excavate and Dispose

Map ID Direction EDR ID Number Database(s) EPA ID Number

COLLINS TRUST (Continued)

5/16/1996

1/28/1997 1/28/1997

3351.5100472834445617894046753

LIUNS TRUST (Continued)

Enforcement Type: Not reported of John Leak Discovered: 5/16/1996
Date Leak First Reported: 6/16/1996
Date Leak First Reported: 6/14/1996
Date Confirmation Began: Not reported Date Leak Stopped: 5/16/1996
Date Confirmation Began: Not reported Date Leak Stopped: 5/16/1996
Date Case Last Changed on Database: Date the Case was Closect How Leak Discovered: Tark Closure How Leak Discovered: Tark Closure Gause of Leak Discovered: White Country Cou Not reported 5/16/1996 Not reported Not reported Not reported The control of the co Not reported Not reported Not reported Not reported

Not reported
UNION BANK OF CALIFORNIA
P.O. BOX 926, LA PUENTE, CA 91747-0926
LUST

LUST 33.9530102 / -1 Not reported Not reported Not reported Not reported Suspended: Assigned Name: Summary: Not reported Not reported Not reported

COLLINS TRUST PROPERTY FORMER 9117-9121 AVIATION BLVD HIST CORTESE \$102428212 LUST N/A

> CORTESE: CORTESE Region: Facility Cou Reg By: Reg Id: 19 LTNKA R-23231

INGLEWOOD, CA 90301

LUST:

STATE

MAP FINDINGS

Map ID Direction EDR ID Number EPA ID Number

COLLINS TRUST PROPERTY FORMER (Continued)

Global Id: Action Type: Date: Action: T0603705392 Other 1950-01-01 00:00:00 Leak Discovery

Global Id: Action Type: Date: Action: T0603705392 Other Other 1950-01-01 00:00:00 Leak Reported Global Id: Action Type: Date: Action: T0603705392 REMEDIATION 1950-01-01 00:00:00 Excavate and Dispose

LUST REG 4:

ent workplan submitted

ОТ

5/16/1996 5/16/1996

UST REG 4:
Region:
Regional Board:
4
Regional Board:
4
Regional Board:
4
Los Angales
Regional Board:
4
Los Angales
Regional Regio 4 04 Los Angeles R-23231 Preliminary site as: Hydrocarbons Not reported Not reported Soil Not reported Soil t the Site: T0603705392 Not reported UNK 19000 ARBOR Not reported 5/16/1993

Tank Closure
Not reported
UNK
UNK
KERCHNER, STEVEN Operator: Water System: Well Name:

3098.9893297584873258396736883

KERCHNER, Not reported Well Name: Not reported Approx. Dist To Production Well (ft): Source of Cleanup Funding: Preliminary Site Assessment Workplan Sub-Preliminary Site Assessment Began: Pollution Characterization Began: Remediation Plan Submitted: Remedial Action Underweith Post Reme UNK 5/16/1996 Not reported Not reported Not reported Remediation Plan Submitted: Remedial Action Underway: Post Remedial Action Monitoring Began: Enforcement Action Date: Historical Max MTBE Date:

TC3139641.1s Page 75 of 351

TC3139641.1s Page 77 of 351

FREIGHT FOREARDERS 9107 S AVIATION BLVD INGLEWOOD, CA LUST \$102061375 SLIC N/A

LUST REG 4:

UST REG 4: Region: Regional Board: County: facid: Status: Substance: Substance Quantity: Local Case No: Case Type: Abatement Method Used at Global ID: W Global ID: Statf: 4
04
Los Angeles
R-15997
Case Closed
Gasoline
Not reported
Not reported
Troundwater
tt the Site:
T0603793015
Not reported
JW
19000
Not reported Not reported W Global ID: Staff: Local Agency: Cross Street: Enforcement Type: Date Leak Discovered: Not reported CLOS 10/23/1990 Enforcement Type: CLOS
Jobal Leak Discovered: 10/23/1990
Data Leak First Reported: 01/23/1990
Data Leak First Reported: 11/24/1999
Data Leak Scroof Entered: Not reported
Data Confirmation Began: 11/24/1999
Data Leak Stopped: Not reported
Data Case Last Changed on Database: 11/24/1999
Data the Case was Closed: 1/22/2004
How Leak Discovered: OM 11/24/1999
How Leak Discovered: Not reported
Cause of Leak: Not reported
Cause of Leak: Not reported
Water System: Not reported
Water System: Not reported
Welf Name: Not reported
Welf Name: Not reported
Welf Name: Not reported
Perleimlang Site Assessment Workplan Submitted: 32/52/002
Preliminary Site Assessment Workplan Submitted: 32/52/002
Preliminary Site Assessment Began: 4/22/2002 11/24/1999 11/24/1999 1/22/2004 3490.1792150021303613749188798

TC3139641.1s Page 78 of 351

MAP FINDINGS Map ID EDR ID Numbe Distance (ft.)Site Database(s) EPA ID Number

AVON RENT-A-CAR (Continued) S102424819 LOS ANGELES RWQCB (REGION 4)

Lead Agency: Case Worker: YR LOS ANGELES, CITY OF Case Worker: YR
LOS ANGELES, CITY OF
LOS ANGELES, CITY OF
R6 Case Number: 90040052
LOC Case Number: 90040052
File Location: Not reported
Not reported
Potential Contaminants of Concern: Waste Oil Motor / Hydraulic / Lubricating
Site History.

Click here to access the California GeoTracker records for this facility: T0603701032

Click here to access t LUST: Global Id: Contact Type: Contact Name: Organization Name: Address: City: Email: Phone Number: T0603701032
Regional Board Caseworker
YUE RONG
LOS ANGELES RWOCB (REGION 4)
320 W. 4TH ST., SUITE 200
Los Angeles
yrong@waterboards.ca.gov
Not reported

T0603701032
Local Agency Caseworker
ELOY LUNA
LOS ANGELES, CITY OF
200 North Main Street, Suite 1780
LOS ANGELES
etoly, Juna@lacity.org
Not reported Global Id: Contact Type: Contact Name Organization Name: Address: City: Email:

Phone Number

LUST: T0603701032

Global Id: Action Type: Date: Action: Other 1950-01-01 00:00:00 Leak Reported

4 04 Los Angeles 900450052 Case Closed Waste Oil Not reported Not reported Soil Region: Regional Board: County: facid: Status: Substance: Substance Quantity: Substance Quantity:
Local Case No:
Case Type:
Abatement Method Used a
Global ID:
W Global ID:
Staff:
Local Agency:
Cross Street:
Enforcement Type:
Date Leak Discovered:
Date Leak First Reported: Soil the Site: T0603701032 Not reported Not reported UNK 19050 TUPPER

6/6/1985

Map ID Direction Distance Distance (ft.)Site

Time Completed:

Not reported

TC3139641.1s Page 80 of 351

EDR ID Number

Database(s) EPA ID Number

MAP FINDINGS Map ID Direction EDR ID Number Database(s) EPA ID Number

FREIGHT FOREARDERS (Continued) S102061375

Pollution Cha...
Remedial Action Inderway.
Remedial Action Monitoring L...
Enforcement Action Date:
Historical Max MTBE Date:
Historical Max MTBE Date:
Historical Max MTBE Core in Coundwater:
Hist Max MTBE Core in Coundwater:
Not reported.
Not reported.
Soil Qualifier:
Not reported.
Soil Qualifier:
Not reported.
Owner Contact:
Not reported.
Owner Contact:
Not reported.
Not reported.
Owner Contact:
Not reported.
Not reported. Pollution Characterization Began: Remediation Plan Submitted: Remedial Action Underway: Post Remedial Action Monitoring Began: Not reported Not reported Not reported Not reported Not reported Not reported Not reported

Assigned Name: Summary:

Not reported ONGOING INVESTIGATION WITH CRWQCB (SITE CLEANUP UNIT)

SLIC STATE
Completed - Case Closed
2004-01-22 00:00:00
T0603793015
LOS ANGELES RWQCB (REGION 4) Region: Facility Status: Status Date: Global Id: Global Id:
Lead Agency:
Lead Agency Case Number:
Latitude:
Longitude:
Case Type:
Case Worker:
Local Agency:

-118.377264 Cleanup Program Site JW LOS ANGELES COUNTY Case Worker: JW
Local Agency: LOS ANGELES COUNTY
RB Case Number: R-15997
File Location: Not reported
Potential Media Affected: Aquifer used for drinking water supply
Potential Contaminants of Concern: Gasoline
Site History: Not reported
Not reported

Click here to access the California GeoTracker records for this facility:

25 AVON RENT-A-CAR LUST S102424819 N/A 9220 SEPULVEDA BLVD WESTCHESTER, CA 90045

VESTCHESTE

LUST:
Region:
Global Id:
Latitude:
Longitude:
Case Type:
Status:
Status Date: STATE T0603701032 33.9531669 -118.3959468 LUST Cleanup Site Completed - Case Closed 1988-12-12 00:00:00

ON RENT-A-CAR (Continued)

Date Leak Record Entered: 12/31/1986

Date Confirmation Began: Not reported

Date Leak Stopped: Not reported

How Leak Discovered: Not reported

How Leak Stopped: Not reported

Well Name: Not reported

Not reported

Well Name: Not reported

Preliminary Site Assessment Began:

Pollution Characterization Began:

Remedial Action Underway:

Post Remedial Action Underway:

Post Remedial Action Underway:

Post Remedial Action Underway:

Post Remedial Action Date:

Hist Max MTBE Cone in Groundwater:

Hist Max MTBE Cone in Groundwater:

Hist Max MTBE Cone in Groundwater: AVON RENT-A-CAR (Continued) S102424819 8927.325302650565979614268875 8927.3253026 UNK Not reported Not reported 7/14/1988 Not reported Not reported Not reported Not reported Not reported Litationism Max MTBE Date

Hist Max MTBE Conte in Groundwater:

Hist Max MTBE Cone in Groundwater:

Hist Max MTBE Cone in Soil:

Significant Interim Remedial Action Taken:

GW Qualifier: Not reported

Organization: Not reported

Organization: Not reported

Organization: Not reported

Organization: Not reported

Responsible Party: BLANK RP

RP Address: Not reported

LUST

LUST

LUST

LUST

Lust Lung:

Sa 93:531669 /-1

Friority: Not reported

Cleanup Fund Id: Not reported

Cleanup Fund Id: Not reported

Assigned Name: Not reported

Assigned Name: Not reported

Assigned Name: Not reported Beneficial Use. Priority: Cleanup Fund Id: Suspended: Assigned Name: Summary: CONTAMINATED SOIL REMOVED, NO FURTHER ACTION REQUIRED. ORIGINALLY DAB CASE. 25 CHMIRS \$109041108 N/A CHMIRS:
OES Incident Number:
OES notification:
OES Date:
OES Time:
Incident Date: 06-4693 8/7/2006 11:46:47 AM Not reported Not reported Not reported Date Completed: Property Use: Agency Id Number: Agency Incident Number: Time Notified: Not reported Not reported Not reported Not reported Not reported

MAP FINDINGS

TC3139641.1s Page 79 of 351

TC3139641.1s Page 81 of 351

Map ID EDR ID Numbe Distance (ft.)Site Database(s) EPA ID Number

integrature:

All Management:

All reported

Apricial Standagement:

Apricial

Not reported Unknown Not reported Unknown Not reported CA/DDT/PUC/ICC Number: Company Name: Reporting Officer Name/ID: Report Date: Comments: Facility Telephone: Waterway Involved: Waterway: Spill Site: Cleanup By: Containment: What Happened: Type: Measure: Other:

Other: Date/Time: Year: Agency: Incident Date: Not reported Not reported 2006 Citizen 8/3/2006 12:00:00 AM Los Angeles City Fire Department Not reported No Merchant/Business Admin Agency: Amount: Contained: Site Type:

E Date: Substance: Quantity Re BBLS: Not reported Motor Oil Not reported Cups: CUFT: Gallons: Grams: Pounds: 0.000000

TC3139641.1s Page 82 of 351

S109041108

MAP FINDINGS Map ID EDR ID Numbe Database(s) EPA ID Number

PRINCELAND PROPERTY 1237 ARBOR VITAE INGLEWOOD, CA 90301

SLIC: Region: 4
Facility Status: Remediation
SLIC: 0730 Substance: Staff: VOC PGN

PRINCELAND PROPERTIES 1237 W ARBOR VITAE ST INGLEWOOD, CA SLIC S106023738 N/A 26

SLIC:

STATE Open 1999-01-01 00:00:00 SL603792562 LOS ANGELES RWQCB (REGION 4) Lead Agency Lead Agency Case Number: Latitude: Longitude: Case Type: LOS ANGELES RWQL Not reported 33.953059 -118.378203 Cleanup Program Site Not reported 0730 Not reported Case Type: Case Worker: Local Agency: RB Case Number: File Location: File Location: Not reported Potential Media Affected: Not reported Potential Contaminants of Concern: Not reported Site History: Not reported

Click here to access the California GeoTracker records for this facility:

901 ARBOR VITAE 901 ARBOR VITAE INGLEWOOD, CA 27 ERNS 8715801

Click this hyperlink while viewing on your computer to access additional ERNS detail in the EDR Site Report.

HIST CORTESE \$104159630 LUST N/A 28

KING DELIVERY, INC 5600 ARBOR VITAE ST W WESTCHESTER, CA 90045 CORTESE:

CORTESE 19 LTNKA 900450143 Reg By: Reg Id:

LUST: Region STATE

TC3139641.1s Page 84 of 351

SLIC \$104404744

MAP FINDINGS Map ID Direction EDR ID Number Database(s) EPA ID Number

(Continued) Tons: Unknown: Evacuations: Number of Injuries: Number of Fatalities: Description:

Caller states a rental car lot is dumping substance into the storm drains.

26 PRINCELAND PROPERTY SLIC S106485839 1237 W. ARBOR VITAE ST INGLEWOOD, CA 90301 SLIC:

LUC:
Region:
Facility Status:
Status Date:
Global Id:
Lead Agency:
Lead Agency:
Lead Agency:
Lead Agency:
Lead Agency:
Case Worker:
Case Worker:
Gase Types:
FB Case Number:
File Location:
Potential Media Affected:
Potential Contaminants of Conce STATE
Open - Assessment & Interim Remedial Action
2009-05-26 00.00:00
SLT43607606
LOG ANGLES RWGCB (REGION 4)
Not reported
-118.378203
Cleanup Program Site
PGN
Not reported
0730

Site History:

PGN
Not reported
0730
Not reported
0730
Not reported
0730
Regional Board
Regional Board
Regional Board
Regional Board
Regional Board
Regional Board
Regional Regional Regional
Regional Regional
Regional Regional
Regional
Regional
Regional
Regional
Regional
Regional
Regional
Regional
Regional
Regional
Regional
Regional
Regional
Regional
Regional
Regional
Regional
Regional
Regional
Regional
Regional
Regional
Regional
Regional
Regional
Regional
Regional
Regional
Regional
Regional
Regional
Regional
Regional
Regional
Regional
Regional
Regional
Regional
Regional
Regional
Regional
Regional
Regional
Regional
Regional
Regional
Regional
Regional
Regional
Regional
Regional
Regional
Regional
Regional
Regional
Regional
Regional
Regional
Regional
Regional
Regional
Regional
Regional
Regional
Regional
Regional
Regional
Regional
Regional
Regional
Regional
Regional
Regional
Regional
Regional
Regional
Regional
Regional
Regional
Regional
Regional
Regional
Regional
Regional
Regional
Regional
Regional
Regional
Regional
Regional
Regional
Regional
Regional
Regional
Regional
Regional
Regional
Regional
Regional
Regional
Regional
Regional
Regional
Regional
Regional
Regional
Regional
Regional
Regional
Regional
Regional
Regional
Regional
Regional
Regional
Regional
Regional
Regional
Regional
Regional
Regional
Regional
Regional
Regional
Regional
Regional
Regional
Regional
Regional
Regional
Regional
Regional
Regional
Regional
Regional
Regional
Regional
Regional
Regional
Regional
Regional
Regional
Regional
Regional
Regional
Regional
Regional
Regional
Regional
Regional
Regional
Regional
Regional
Regional
Regional
Regional
Regional
Regional
Regional
Regional
Regional
Regional
Regional
Regional
Regional
Regional
Regional
Regional
Regional
Regional
Regional
Regional
Regional
Regional
Regional
Regional
Regional
Regional
Regional
Regional
Regional
Regional
Regional
Regional
Regional
Regional
Regional
Regional
Regional
Regional
Regional
Regional
Regional
Regional
Regional
Regional
Regional
Regional
Regional
Regional
Regional
Regional
Regional
Regional

Click here to access the California GeoTracker records for this facility

MAP FINDINGS

Map ID Direction Distance Distance (ft.)Site EDR ID Number EPA ID Number

KING DELIVERY, INC (Continued) S104159630

LUS1 Cleanup Site
Open - Assessment & Interim Remedial Action
2010-08-06 00:00:00
LOS ANGELES RWQCB (REGION 4)

G DELIVERY, INC (Continued)

Global Id: 10603701040
Lailtude: 33.9524172
Longlude: -118.2788223
LUST Cleanup Site
Status Date: Open - Assessment & Interim Remedia
Status Date: 1010-09-60 000000
Lead Agency: LOS ANGELES RWOCE (REGION 4)
Case Worker: MSH
Local Agency: LOS ANGELES RWOCE (REGION 4)
EN Gase Worker: MSH
LOCA Case Number: Not reported
File Location: Not reported
Potential Media Affect: Aquifer used for drinking water supply
Potential Contaminants of Concern: Gasoline
Not reported

Click here to access the California GeoTracker records for this facility:

Click here to access

LUST:
Global Id:
Contact Type:
Contact Name:
Organization Name:
Address:
City:
Email: T0803701040
Regional Board Caseworker
CHANDRA CANSLER
LOS ANGELES RWOCE (REGION 4)
Not reported
R4 UNIKNOWN
ccansler@waterboards.ca.gov

Not reported Phone Number

Global Id: Contact Type: Contact Name: Organization Name: Address: City: Email: Phone Number: T0603701040
Local Agency Caseworker
ELOY LUNA
LOS ANGELES, CITY OF
200 North Main Street, Suite 1780
LOS ANGELES
LOS ANGELES
LOS ANGELES
OLOS ANGELES
NOTE:
Not reported

T0603701040

LUST: Global ld: Action Type:

RESPONSE 2011-07-15 00:00:00 Soil and Water Invest Date: Action:

Global Id: T0603701040 Action Type: Date: Action: ENFORCEMENT 2004-01-29 00:00:00 Staff Letter Global Id: T0603701040 Other 1950-01-01 00:00:00 Leak Stopped Action Type: Date: Action:

T0603701040 RESPONSE 2005-07-15 00:00:00 Monitoring Report - Quarterly Global Id: Action Type: Date: Action:

MAP FINDINGS Map ID EDR ID Numbe Direction Distance Distance (ft.)Site Database(s) EPA ID Number

KING DELIVERY, INC (Continued)

Global Id: Action Type: T0603701040 RESPONSE 2003-07-14 00:00:00 Monitoring Report - Quarterly Date: Action:

Global Id T0603701040 Action Type Date: Action: RESPONSE 2003-04-16 00:00:00 Interim Remedial Act

Global Id: Action Type: Date: Action: T0603701040 RESPONSE 2010-08-10 00:00:00 Clean Up Fund - 5-Year Review Summary

T0603701040 RESPONSE 2008-07-15 00:00:00 Monitoring Report - Quarterly Global Id: Action Type: Date: Action: T0603701040

Action Type Date: Action: Other 1950-01-01 00:00:00 Leak Discovery T0603701040 RESPONSE 2005-10-15 00:00:00 Monitoring Report - Quarterly Global Id: Action Type Date: Action:

T0603701040 RESPONSE 2006-01-15 00:00:00 Monitoring Report - Quarterly Global Id: Action Type Date: Action:

Global Id: Action Type: Date: Action: T0603701040 ENFORCEMENT 2004-05-06 00:00:00 Staff Letter

Global Id: Action Type: Date: Action: 2007-10-15 00:00:00 Monitoring Report - Quarterly T0603701040 RESPONSE

Global Id: Action Type: Date: Action: 2011-07-15 00:00:00 Monitoring Report - Semi-Annually

T0603701040 ENFORCEMENT 2010-08-06 00:00:00 Staff Letter Date: Action: Global Id: Action Type: T0603701040 ENFORCEMENT

TC3139641.1s Page 86 of 351

S104159630

MAP FINDINGS Map ID EDR ID Number Database(s) EPA ID Number

> KING DELIVERY, INC (Continued) S104159630 T0603701040

Global Id: Action Type: Date: Action: Other 1950-01-01 00:00:00 Leak Reported T0603701040 Global Id: Action Type Date: Action:

Global Id: Action Type: Date: Action: T0603701040 RESPONSE 2006-07-15 00:00:00 Monitoring Report - 0

T0603701040 RESPONSE 2007-09-14 00:00:00 Interim Remedial Action Plan Global Id: Action Type Date: Action: T0603701040

Action Type Date: Action: RESPONSE 2007-07-15 00:00:00 Monitoring Report - Quarterly

T0603701040 RESPONSE 2004-01-15 00:00:00 Monitoring Report - Quarterly Global Id: Action Type Date: Action:

Global Id: Action Type Date: Action: T0603701040 RESPONSE 2004-08-15 00:00:00 Soil and Water Investi

Global Id: Action Type Date: Action: T0603701040 RESPONSE 2004-07-15 00:00:00 Monitoring Report - Quarterly

Action T Date: Action: 2003-10-15 00:00:00 Monitoring Report - Quarterly T0603701040 ENFORCEMENT

Global Id: Action Type: Date: Action: 2001-07-19 00:00:00 Staff Letter

Global Id: Action Type: Date: Action: T0603701040 RESPONSE 2004-10-15 00:00:00 Monitoring Report - Quarterly

Global Id: Action Type: T0603701040 RESPONSE

TC3139641.1s Page 88 of 351

S104159630

MAP FINDINGS

Map ID Direction EDR ID Number EPA ID Number

KING DELIVERY, INC (Continued)

Date: Action: T0603701040 ENFORCEMENT 2006-09-14 00:00:00 Staff Letter Action Type: Date: Action: Global Id: Action Type: Date: Action: ENFORCEMENT 2011-05-17 00:00:00 Staff Letter

T0603701040 RESPONSE 2007-01-15 00:00:00 Monitoring Report - Quarterly Global Id: Action Type: Date: Action:

T0603701040 ENFORCEMENT 2001-06-13 00:00:00 Staff Letter Global Id: Action Type Date: Action: T0603701040 RESPONSE 2011-07-15 00:00:00 Global Id: Action Type: Date: Action:

Global Id: Action Type: Date: Action: T0603701040 RESPONSE 2012-07-15 00:00:00 Other Report / Document

Global Id: Action Type: Date: Action: T0603701040 RESPONSE 2011-07-15 00:00:00 Monitoring Report - Semi-Annually

Site Assessment Report

T0603701040 RESPONSE Action Type Date: Action: 2012-07-15 00:00:00 Remedial Progress Report Global Id: T0603701040

Action Type: Date: Action: ENFORCEMENT 2007-09-14 00:00:00 Clean-up and Abatement Order

T0603701040 ENFORCEMENT 2003-06-30 00:00:00 Staff Letter Action Type: Date: Action: T0603701040 RESPONSE 2003-01-15 00:00:00 Monitoring Report - Quarterly Global Id: Action Type: Date: Action:

MAP FINDINGS

Map ID Direction EDR ID Number EPA ID Number

KING DELIVERY, INC (Continued)

Date: Action: T0603701040 Global Id:

Action Type Date: Action: RESPONSE 2007-12-15 00:00:00 Other Report / Docum

T0603701040 RESPONSE 2009-01-15 00:00:00 Monitoring Report - Quarterly Action Type Date: Action:

T0603701040 RESPONSE 2011-07-15 00:00:00 Monitoring Report - Semi-Annually

T0603701040 RESPONSE 2010-09-30 00:00:00 Well Installation Report Global Id: Action Type Date: Action:

T0603701040 RESPONSE 2006-10-15 00:00:00 Global Id: Action Type Date: Action: Monitoring Report - Quarterly T0603701040

Global Id: Action Type Date: Action: RESPONSE 2007-08-17 00:00:00 Soil and Water Investigation Workplan

Global Id: Action Type: Date: Action: T0603701040 RESPONSE 2004-04-15 00:00:00 Monitoring Report - Quarterly

Global Id T0603701040 ENFORCEMENT Date: Action: 2002-04-02 00:00:00 13267 Requirement

T0603701040 Global Id: Action Type: Date: Action: RESPONSE 2012-07-15 00:00:00 Remedial Progress Report

T0603701040 RESPONSE 2007-04-15 00:00:00 Monitoring Report - Quarterly Global Id:

T0603701040 RESPONSE 2005-04-15 00:00:00 Monitoring Report - Quarterly Global Id: Action Type Date:

KING DELIVERY, INC (Continued)

Global Id: Action Type: T0603701040 ENFORCEMENT 2009-06-15 00:00:00 Staff Letter Date: Action: T0603701040 Global Id: Action Type: Date: Action: RESPONSE 2004-03-01 00:00:00 Soil and Water Invest ation Workplan

Global Id: Action Type: Date: Action: T0603701040 RESPONSE 2005-01-15 00:00:00 Monitoring Report - Quarterly

T0603701040 RESPONSE 2008-01-15 00:00:00 Monitoring Report - Quarterly Action Type: Date: Action:

Global Id: Action Type: Date: Action: RESPONSE 2008-04-15 00:00:00 Monitoring Report - Quarterly

LUST REG 4: Region: Regional Board: County: facid: Status: Substance: 4 04 Los Angeles 900450143 Remediation Plan Gasoline Substance: Substance Quantity: Local Case No: Case Type: Abatement Method Used a

Gasoline
Not reported
Not reported
Groundwater
t the Site:
T0603701040
Not reported
MSH
19050
BELLANCA AVENUE
SFI Can Site Global ID: W Global ID:

Enforcement Type: Date Leak Discovered: Date Leak First Reported Date Leak Record Entere SEL 2/15/1988

ad: 6/22/1988

Not reported 10/21/1987 n Database:

Date Leak Record Entered: Date Confirmation Began: Date Leak Stopped: Date Leak Stopped: Date the Case was Closed: How Leak Stopped: Cause of Leak: Leak Source: Operator: Water System: Well Name: Subsurface Monitor
Not reported

TC3139641.1s Page 90 of 351

S104159630

MAP FINDINGS Map ID EDR ID Numbe Database(s) EPA ID Number

Surrounding Area: Estimated Temperature:

Not reported Involved?: Property Management: Special Studies 1: Special Studies 2: Special Studies 3: Special Studies 3: Not reported Special Studies 4: Not reported Special Studies 6: Not reported Special Studies 6: Not reported Special Studies 6: Not reported More Than Two Substances Involved?: Resp Aproxy Personel # Of Decontaminated: Responding Agency Personel # Of I Injuries: Responding Agency Personel # Of I Injuries: Others Number Of Decontaminated: Others Number Of Injuries: Other Studies Other Number Of Injuries: Other Studies Other Number Of Injuries: Other Studies Other Studies Other Othe Not reported Not reported Not reported Not reported Not reported Not reported
Not reported
Not reported
Not reported
Not reported
Not reported
Not reported
Not reported
Not reported
Not reported
Not reported
Not reported
Not reported
Not reported
Not reported
Not reported
Not reported
Not reported
Not reported
Not reported
Not reported
Not reported
Not reported
Not reported
Not reported
Not reported
Not reported
Not reported
Not reported
Not reported
Not reported
Not reported
Not reported
Not reported
Not reported
Not reported
Not reported
Not reported
Not reported
Not reported
Not reported
Not reported
Not reported
Not reported
Not reported
Not reported
Not reported
Not reported
Not reported
Not reported
Not reported
Not reported
Not reported
Not reported
Not reported
Not reported
Not reported
Not reported
Not reported
Not reported
Not reported
Not reported
Not reported
Not reported
Not reported
Not reported
Not reported
Not reported
Not reported
Not reported
Not reported
Not reported
Not reported
Not reported
Not reported
Not reported
Not reported
Not reported
Not reported
Not reported
Not reported
Not reported
Not reported
Not reported
Not reported
Not reported
Not reported
Not reported
Not reported
Not reported
Not reported
Not reported
Not reported
Not reported
Not reported
Not reported
Not reported
Not reported
Not reported
Not reported
Not reported
Not reported
Not reported
Not reported
Not reported
Not reported
Not reported
Not reported
Not reported
Not reported
Not reported
Not reported
Not reported
Not reported
Not reported
Not reported
Not reported
Not reported
Not reported
Not reported
Not reported
Not reported
Not reported
Not reported
Not reported
Not reported
Not reported
Not reported
Not reported
Not reported
Not reported
Not reported
Not reported
Not reported
Not reported
Not reported
Not reported
Not reported
Not reported
Not reported
Not reported
Not reported
Not reported
Not reported
Not reported
Not reported
Not reported
Not reported
Not reported
Not reported
Not reported
Not reported
Not reported
Not reported
Not reported
Not reported
Not reported
Not r Not reported Vehicle Id Number: CA/DOT/PUC/ICC Number:

CA/DDT/PUC/ICC Number: Company Name: Reporting Officer Name/ID: Report Date: Comments: Facility Telephone: Waterway: Spill Site: Cleanup By: Containment: What Happened: Type: Measure: Other: Measure:
Other:
Date/Time:
Year:
Agency:
Incident Date:
Admin Agency:
Amount:
Contained:
Site Type:
F Date: Los Angeles City Fire Department Not reported Yes Merchant/Business

E Date: Substance: Quantity Re BBLS: Not reported Oil Not reported Cups: CUFT:

TC3139641.1s Page 92 of 351

MAP FINDINGS Map ID Direction EDR ID Number Database(s) EPA ID Number

KING DELIVERY, INC (Continued)

3/30/2004 5/6/2004 Not reported Remedial Action Underway:
Post Remedial Action Monitoring Began:
Enforcement Action Date:
Enforcement Action Date:
Historical Max MTBE Date:
Hist Max MTBE Conc in Groundwater:
Hist Max MTBE Conc in Solt:
Hist Max MTBE Conc in Solt:
Significant Interim Remedial Action Taken:
GW Qualifier:
Not reported
Organization: Not reported 3/25/1988 3/15/2001 7/18/2003 500

al Action Taken: Not reported

Not reported
Not reported
Not reported
Not reported
Not reported
Not reported
Not reported
Not reported
Not reported
Not reported
Not reported
Not reported
Not reported
Not reported
Not reported
Not reported
Not reported
Not reported
Not reported
Not reported
Not reported
Not reported
Not reported
Not reported
Not reported Organization: Owner Contact:

Responsible Party: RP Address:

Program: Lat/Long: Local Agency Staff: Beneficial Use: Priority: Cleanup Fund Id: Suspended: Assigned Name: Summary:

Not reported Not reported REQUIRE GW ASSESSMENT WORKPLAN (FREE PRODUCT SITE); 5/12/00 RPT OF WELL INSTALL & SAMPLING; 7/25/00 QMR2; 10/23/00 3RD QTR GW MON RPT 2000; 1/15/01 4TH QTR GW MON RPT 2000

5630 ARBORVITAE ST 5630 ARBORVITAE ST LOS ANGELES, CA 29 ERNS 2007310146 N/A

Click this hyperlink while viewing on your computer to access additional ERNS detail in the EDR Site Report.

29 CHMIRS \$109039938 N/A

CHMIRS:
OES Incident Number:
OES notification:
OES Date:
OES Time:
Incident Date: 07-2452 4/21/2007 03:47:14 PM Not reported Not reported Not reported Incident Date:
Date Completed:
Property Use:
Agency Id Number:
Agency Incident Nu
Time Notified:
Time Completed: Not reported Not reported Not reported Not reported Not reported Not reported

Click here to access

LUST:
Global Id:
Contact Type:
Contact Name:
Organization Name:
Address:
City:
Email:
Phone Number:

Map ID Direction

30

Global Id: Contact Type: Contact Name: Organization Name: Address: City: Email: Phone Number: 200 North Main Street, Suite 1780 LOS ANGELES eloy.luna@lacity.org Not reported

MAP FINDINGS EDR ID Number

Database(s) EPA ID Number (Continued) S109039938

Tons:
Unknown:
Evacuations:
Number of Injuries:
Number of Fatalities:
Description:

THE CALLER IS REPORTING A HOSE BROKE ON AN OIL STORAGE TANK SPILLING OIL ONTO THE GROUND. THE CAUSE OF THE INCIDENT IS UNKNOWN.

NEUTROGENA FACILITY HIST CORTESE \$102434324 LUST N/A 5800 ARBOR VITAE AVE LOS ANGELES, CA 90045

CORTESE:
Region:
Facility County Code: CORTESE 19 LTNKA 900450334 Reg By: Reg Id:

LUST:

Region: Global Id: Latitude: Longitude: Case Type: STATE STATE
T0603701056
33.9526247
-118.3797929
LUST Cleanup Site
Completed - Case Closed
1997-01-14.00:00:00
LOS ANGELES RIVOCB (REGION 4)
YR
LOS ANGELES, CITY OF
900450334

 Case Type:
 LUST Cleanu

 Status:
 Completed - Completed - Status Date:

 Status Date:
 1997-01-14 of Los ANGELE

 Lead Agency:
 LOS ANGELE

 Case Worker:
 YR

 LOCal Agency:
 LOS ANGELE

 LOC Case Number:
 Not reported

 LOC Case Number:
 Not reported

 Potential Contaminants of Concern:
 Diesel

 Site History:
 Diesel

 Site History:
 Not reported
 900450334 Not reported Not reported Aquifer used for drinking water supply

Click here to access the California GeoTracker records for this facility

T0603701056
Regional Board Caseworker
YUE RONG
LOS ANGELES RWQCB (REGION 4)
320 W. 4TH ST., SUTE 200
Los Angeles
yrong@waterboards.ca.gov
Not reported T0603701056 Local Agency Caseworker ELOY LUNA LOS ANGELES, CITY OF

TC3139641.1s Page 93 of 351

TC3139641.1s Page 91 of 351

NEUTROGENA FACILITY (Continued) S102434324

LUST: Global Id: Action Type: Date: Action: T0603701056 Other 1950-01-01 00:00:00 Leak Stopped Global Id: Action Type: Date: Action: T0603701056 Other 1950-01-01 00:00:00 Leak Disc T0603701056 Other 1950-01-01 00:00:00 Leak Reported

LUST REG 4: UST REG 4:
Region:
Regional Board:
County:
facid:
Status:
Substance: 4 04 Los Angeles 900450334 Case Closed Diesel Status:
Substance:
Substance Quantity:
Not reported
Case No:
Not reported
Case Type:
Not reported
Case Type:
Not reported
Global ID:
Not reported
Staff:
UNK
1 ocal Agency:
ARPORT BLVD
Not reported
Not reported Not reported

Cross Street: AIRPORT ELD:
Inforcement Type: Not reported
Date Leak Discovered: 4/28/1993
Date Leak Roord Entered: 10/8/1996
Date Confirmation Began: Not reported
Date Leak Stopped: 4/28/1993
Date Case Last Changed on Database:
Date the Case was Closed:
How Leak Discovered: Tank Closure
How Leak Discovered: Tank Closure 9/18/1996

5062.6080257730121536321529797

How Leak Discovered: Tank Closure
How Leak Stoppod: Not reported
Cause of Leak: Not reported
Cause of Leak: Not reported
Operator: Not reported
Water System: Not reported
Water System: Not reported
Water System: Not reported
Water System: Not reported
For Production Well (Type
Source of Cleanup Funding:
Preliminary Site Assessment Workplan Su
Preliminary Site Assessment Began:
Remediation Plan Submitted:
Remedial Action Underway:
Post Remedial Action Monitoring Began: Not reported 10/26/1995 Not reported Not reported Not reported 1/8/1997 Not reported

TC3139641.1s Page 94 of 351

MAP FINDINGS Map ID EDR ID Numbe Distance (ft.)Site Database(s) EPA ID Number

AVIS RENT-A-CAR (Continued)

LOS ANGELES RWQCB (REGION 4) 320 WEST 4TH STREET, SUITE 200 LOS ANGELES jhuang@waterboards.ca.gov 2135766711 Organization Name: Address: City: Email: Phone Number

Global Id: Contact Type: Contact Name: Organization Name: Address: City: Email: Phone Number: T0603701057 Local Agency Caseworker ELOY LUNA LOS ANGELES, CITY OF 200 North Main Street, Suite 1780 LOS ANGELES eloy.luna@lacity.org Not reported

LUST: Global Id: Action Type: Date: Action: T0603701057 ENFORCEMENT 2006-09-22 00:00:00 Staff Letter

T0603701057 RESPONSE 2007-07-23 00:00:00 Global Id: Action Type: Date: Action: Soil and Water Investigation Report T0603701057

1950-01-01 00:00:00 Leak Stopped Date: Action: Global Id: Action Type: Date: Action: T0603701057 Other 1950-01-01 00:00:00 Leak Discovery Global Id T0603701057

Action Type: Date: Action: RESPONSE 2011-01-15 00:00:00 Monitoring Report - Semi-Annually

Global Id: T0603701057 Action Type: Date: Action: RESPONSE 2010-01-15 00:00:00 Monitoring Report - Quarterly

T0603701057 RESPONSE 2009-07-15 00:00:00 Monitoring Report - Semi-Annually Global Id:

T0603701057 ENFORCEMENT 2004-08-18 00:00:00 Staff Letter Global Id: Action Type Date: Action: T0603701057 Global Id:

TC3139641.1s Page 96 of 351

MAP FINDINGS

Map ID Direction ### STORY OF THE PROPERTY OF T EDR ID Number EPA ID Number

31

STATE T0603701057 33.9524041 Region: Global Id: Latitude: 33.9524041 -118.3859765 LUST Cleanup Site Open - Remediation 2006-09-22 00:00:00 Longitude: Case Type: Status: Status Date:

Status Date:
Lead Agency:
Los ANGELES NYULOU (NECCase Worker:
Local Agency:
LOS ANGELES, CITY OF
RB Case Number:
BO0450343
LOC Case Number:
Not reported
File Location:
Potential Media Alfect:
Aquifer used for drinking water supply
Potential Contaminants of Concern:
Gasoline
Not reported

"- ~ ^ Millornia Geo Tracker records for this facility:

LUST: Global Id: Contact Type: T0603701057 Regional Board Caseworker JAY HUANG Contact Name

MAP FINDINGS Map ID Direction

EDR ID Number EPA ID Number

S100698306

AVIS RENT-A-CAR (Continued)

Action Type: Date: Action: ENFORCEMENT 2004-04-26 00:00:00 Staff Letter Global Id: Action Type Date: Action:

T0603701057 RESPONSE 2006-12-15 00:00:00 Final Remedial Action Report / Corrective Action Report

Global Id: Action Type: Date: Action: T0603701057 RESPONSE 2006-12-15 00:00:00 Well Installation Report Global Id: Action Type: Date: Action: T0603701057 RESPONSE 2006-10-15 00:00:00 Monitoring Report - Quarterly T0603701057

Global Id: Action Type: Date: Action: Other 1950-01-01 00:00:00 Leak Reported Global Id: Action Type: Date: Action: T0603701057 RESPONSE 2006-07-15 00:00:00 Monitoring Report - Quarterly

Global Id: Action Type: Date: Action: T0603701057 RESPONSE 2006-07-24 00:00:00 CAP/RAP - Final Remediation / Design Plan

Global Id: T0603701057 Action Type: Date: Action: RESPONSE 2004-05-31 00:00:00 Other Report / Docum Global Id:

T0603701057 Action Type: Date: Action: ENFORCEMENT 2009-06-15 00:00:00 Staff Letter

T0603701057 RESPONSE 2004-11-01 00:00:00 Soil and Water Investi Global Id: Action Type: Date: Action:

T0603701057 RESPONSE 2010-07-15 00:00:00 Monitoring Report - Semi-Annually Action Type Date: Action:

stigation Workplan

LUST REG 4: Region:

TC3139641.1s Page 95 of 351

TC3139641.1s Page 97 of 351

AVIS RENT-A-CAR (Continued)

Regional Board: County: facid: Status: Substance: Substance Quantity: 04 Los Angeles 900450343 Preliminary site : Gasoline Not reported

Local Case No: Case Type: Abatement Method Used a Global ID: Not reported Soil the Site: T0603701057

Not reported

Global ID: W Global ID: Staff: Local Agency: Cross Street: Enforcement Type: Not reported JH 19050 CENTURY SEL

Enforcement Type: SEL
Date Leak Discovenet: 6/1/1990
Date Leak Pictorement: 6/1/1990
Date Leak First Reported:
Date Leak First Reported:
Not reported
Date Leak Roponed: 6/1/1990
Date Case Leat Changed on Database:
Date Leak Stopped: 6/1/1990
Date Case Leat Changed on Database:
Date the Case was Closed: Inventory Control How Leak Discovered: Inventory Control How Leak Discovered: Open Cause Of Leak:
Open Cause Company Control Cause Control C

5903.4435527490803771354138607

Cause of Leak

Other Gause

Leak Source:

Operator:

Not reported

Water System:

Not reported

Preliminary Site Assessment Began:

Preliminary Site Assessment Noropian Sub
Remedial Action Industry

Post Remedial Action Monitoring Began:

Enforcement Action Dates:

Historical Max MTBE Date:

Historical Max MTBE Date:

Historical Max MTBE Date:

Not reported

Soil Qualifier:

Not reported

Organization 5903.443552'
Piping
Not reported
6/1/1990
Not reported

Not reported
Not reported
Not reported
Not reported
MR. ED MARIOTTI
9217 AIRPORT BLVD.
LUST
33.9524041 / -1
PEJ
Not reported
Not reported Soil Qualifier: Organization: Owner Contact: Responsible Party: RP Address:

RP Address: Program: Lat/Long: Local Agency Staff: Beneficial Use: Priority: Cleanup Fund Id: Suspended: Assigned Name: Summary: Not reported Not reported Not reported Not reported Not reported

TC3139641.1s Page 98 of 351

MAP FINDINGS Map ID Direction EDR ID Numbe Distance (ft.)Site Database(s) EPA ID Number

NATIONAL CAR SALES (Continued)

Case Type:
Status:
Status Date:
Lead Agency:
Case Worker:
Local Agency:
RB Case Number:
LOC Case Number:
File Location:
Potential Media Affect:
Potential Contaminant LUST Cleanup Site Open - Remediation 1990-12-04 00:00:00 LOS ANGELES, CITY OF ML LOS ANGELES, CITY OF Not reported XS0000439 Not reported Soil Potential Contaminants of Concern: Gasoline
Site History: Not reported

Click here to access the California GeoTracker records for this facility:

LUST:
Global Id:
Contact Type:
Contact Name:
Organization Name:
Address: T0603776617 Local Agency Caseworker MARCUS LOOK LOS ANGELES, CITY OF 200 N. MAIN ST. RM. 970 LOS ANGELES City: Email: Phone Number:

Global Id: Contact Type: Contact Name: Organization Name: Address: City: Email: Phone Number: 10603776617
Regional Board Caseworker
YUE RONG
LOS ANGELES RWQCB (REGION 4)
320 W. 4TH ST., SUITE 20
Los Angeles
yrong@waterboards.ca.gov
Not reported

LUST: Global Id: Action Type: Date: Action: T0603776617 Other 1950-01-01 00:00:00 Leak Reported T0603776617

Global Id: Action Type: Date: Action: Other 1950-01-01 00:00:00 Leak Discovery

CHMIRS \$100278913

32

ARBOR VITRE(ARID) LA CIENEGA INGLEWOOD, CA
CHMRS:
OES incident Number:
SES netification:
NOES Date:
NOES Time:
Date Completed:
Property Use:
9 8802281 Not reported Not reported Not reported 20-JUL-88 20-JUL-88 962

TC3139641.1s Page 100 of 351

S100278913

MAP FINDINGS Map ID Direction Distance Distance (ft.)Site EDR ID Number Database(s) EPA ID Number

NATIONAL CAR SALES LUST S109117681

9204 S AIRPORT BLVD LOS ANGELES, CA LUST:

UST:

Region: STATE

Global id: T0603768170

Latitude: 3.8.09811

Longlude: LUST Cleanue

LUST Cleanue

Status: Open - Renne

ML

Local Agency: LOS ANGELE

ML

Local Agency: LOS ANGELE

Not reported

LOC Case Number: Not reported

LOC Case Number: Not reported

Potential Gortnaminants of Concern:

Status: Open - Renne

Status: O STATE T0603768170 33.808911 -118.154377 LUST Cleanup Site Open - Remediation 1990-12-04 00:00:00 LOS ANGELES, CITY OF MI ML LOS ANGELES, CITY OF

Click here to access the California GeoTracker records for this facility

Global Id:

Click field to access

LUST:
Global Id:
Contact Type:
Contact Name:
Organization Name:
Address:
City: T0603768170 Local Agency Caseworker MARCUS LOOK MARCUS LOOK LOS ANGELES, CITY OF 200 N. MAIN ST. RM. 970 LOS ANGELES Not reported Not reported City: Email: Phone Number:

Global Id: Contact Type: Contact Name: Organization Name: Address: T0603768170
Regional Board Caseworker
YUE RONG
LOS ANGELES RWOCB (REGION 4)
320 W. 4TH ST., SUITE 200
Los Angeles
yrong@waterboards.ca.gov
Not reported

T0603768170

City: Email: Phone Number:

T0603768170 Other 1950-01-01 00:00:00 Leak Reported Date: Action:

Action Type: Date: Action: Other 1950-01-01 00:00:00 Leak Discovery

STATE T0603776617 33.808911 -118.154377

MAP FINDINGS Map ID Direction Distance Distance (ft.)Site EDR ID Number EPA ID Number

Agency Indiant Number: 19090
Agency Incident Number: 88042284
Trine Notified: 1804
Trine Completed: 2210
Surrounding Area: 962
Estimated Temperature: 78
Property Management: C
Special Studies 1: Not reported
Special Studies 3: Not reported
Special Studies 4: Not reported
Special Studies 5: Not reported
More Than Two Substances Involved?:
Responding Agency Personel # Of Infairlies:
Chers Number Of Decontaminated:
Others Number Of Injuries:
Not reported
Not reported
Note Than Two Substances Involved?:
Responding Agency Personel # Of Tetatilities:
Others Number Of Injuries:
Others Number Of Injuries:
Others Number Of Injuries:
Not reported

(Continued)

Not reported Not reported Not reported Not reported OAPT PAUL MORGAN #13 22-JUL-88 Vehicle License Number:
Vehicle State:
Vehicle Id Number:
Vehicle Id Number:
Company Name:
Reporting Officer Name/ID:
Report Date:
Comments:
Facility Telephone:
Waterway Involved:
Waterway: Y 213 412-5356 Not reported Not reported

What Happened: Type: Measure: Other: Date/Time: Date/Time: Year: Agency: Incident Date: Admin Agency: Amount: Contained: Site Type: E Date: Not reported 88-92 Not reported Cups: CUFT:

TC3139641.1s Page 99 of 351

TC3139641.1s Page 101 of 351

S104163938

MAP FINDINGS Map ID EDR ID Numbe Direction Distance Distance (ft.)Site Database(s) EPA ID Number Ounces: Pints: Quarts: Sheen: Tons: Unknown: Not reported Not reported Not reported Not reported Not reported Not reported Evacuations: Number of Injuries Number of Fataliti Description: Not reported Not reported Not reported Not reported HONEYWELL INTERNATIONAL CORP. 9225 AVIATION LOS ANGELES, CA 90045 33 SLIC S104549281 N/A
 OS ANGELES, CA 90049

 SLIC:
 Region:
 4

 Facility Status:
 Post Remediation Monitoring SLIC:
 0379

 Substance:
 TPH/VOCs Staff:

 DBR
 DBR
 HONEYWELL INTERNATIONAL CORP. 9225 AVIATION BOULEVARD LOS ANGELES, CA SLIC: STATE
Open - Site Assessment
2000-06-30 00:00:00
SL204221522
LOS ANGELES RWQCB (REGION 4) Region: Facility Status: Status Date: Global Id: Global Id: SL204221522
Lead Agency: LOS ANGELE
Lead Agency Case Number: Not reported
Latitude: 0.15 ANGELE
Longitude: 0.118,780074
Case Type: Cleanup Prog
Case Worker: SR
Local Agency: Not reported
RB Case Number: 0.379
Potential Contaminants of Concern: Not reported
Site History: Not reported
Not reported
Not reported
Not reported
Not reported
Site History: Not reported LOS ANGELES RWQ Not reported 33.9514234490459 -118.378007411957 Cleanup Program Site SR Not reported 0379 Not reported

TC3139641.1s Page 102 of 351

TC3139641.1s Page 103 of 351

MAP FINDINGS Map ID EDR ID Numbe Database(s) EPA ID Number

AVIS/FORMER NATIONAL CAR RENTAL (Continued)

Action Type: Date: Action: RESPONSE 2008-07-15 00:00:00 Monitoring Report - Semi-Annually

Global Id: Action Type: T0603701065 RESPONSE 2003-01-15 00:00:00 CAP/RAP - Final Remediation / Design Plan Date: Action: Global Id: T0603701065

Action Type: Date: Action: RESPONSE 2008-12-27 00:00:00 Soil and Water Investi

Global Id: T0603701065 Action Type: Date: Action: RESPONSE 2005-04-15 00:00:00 Monitoring Report - Quarterly T0603701065

Other 1950-01-01 00:00:00 Leak Discovery Action Type Date: Action: T0603701065 ENFORCEMENT 2008-12-24 00:00:00 Staff Letter Global Id: Action Type: Date: Action:

Global Id:

T0603701065 Global Id: RESPONSE 2005-07-15 00:00:00 Monitoring Report - Quarterly Action Type Date: Action:

Global Id: Action Type Date: Action: T0603701065 RESPONSE 2005-10-15 00:00:00 Monitoring Report - Quarterly

T0603701065 ENFORCEMENT 2004-02-17 00:00:00 Staff Letter Global Id: Action Type Date: Action: T0603701065 RESPONSE 2006-01-15 00:00:00 Global Id: Action Type: Date: Action: Monitoring Report - Quarterly

Global Id: Action Type Date: Action: T0603701065 ENFORCEMENT 2002-10-30 00:00:00 Staff Letter

Global Id: Action Type: Date: T0603701065 ENFORCEMENT 2003-01-17 00:00:00

TC3139641.1s Page 104 of 351

MAP FINDINGS Map ID Direction EDR ID Number Database(s) EPA ID Number NATIONAL CAR RENTAL HIST CORTESE U001561875

Click here to access the California GeoTracker records for this facility

9419 AIRPORT BLVD LOS ANGELES, CA 90045 CORTESE: CORTESE Region: Facility County Code: Reg By: Reg Id: 19 LTNKA 900450498

AVIS/FORMER NATIONAL CAR RENTAL LUST S104163938 9419 AIRPORT BLVD WESTCHESTER, CA 90045

LUST: Region: Global Id:

STATE
T0603701065
33,9502601
-118,3860625
LUST Cleanup Site
Open - Verification Monitoring
2007-04-10 00:00-00
LOS ANGELES RWQCB (REGION 4)
DMR Not reported Site History:

Click here to access the California GeoTracker records for this facility:

Click field to access

LUST:
Global Id:
Contact Type:
Contact Name:
Organization Name
Address:
City: T0603701065 Regional Board Caseworker DAVID M. BJOSTAD LOS ANGELES RWOCB (REGION 4) 320 W. 4th Street, Suite 200 Los Angeles Not reported Not reported

Global Id: T0603701065 Contact Type: Contact Name: Organization Na Address: Local Agency Caseworker ELOY LUNA LOS ANGELES, CITY OF 200 North Main Street, Suite 1780 LOS ANGELES eloy.luna@lacity.org Not reported

LUST:

Global Id: T0603701065

MAP FINDINGS Map ID Direction Distance Distance (ft.)Site

EDR ID Number EPA ID Number

S104163938

AVIS/FORMER NATIONAL CAR RENTAL (Continued)

Global Id: Action Type: Date: Action: T0603701065 Other 1950-01-01 00:00:00 Leak Reported Global Id: Action Type: Date: Action:

T0603701065 RESPONSE 2006-07-15 00:00:00 Monitoring Report - Semi-Annually

T0603701065 RESPONSE 2004-07-15 00:00:00 Monitoring Report - Quarterly Global Id: Action Type: Date: Action: T0603701065 Global Id:

Action Type: Date: Action: RESPONSE 2002-04-15 00:00:00 Monitoring Report - Quarterly T0603701065 RESPONSE 2002-07-15 00:00:00 Monitoring Report - Quarterly Global Id: Action Type Date: Action:

Global Id: Action Type Date: Action: T0603701065 RESPONSE 2002-10-15 00:00:00 Monitoring Report - Quarterly

Global Id: Action Type: Date: Action: T0603701065 RESPONSE 2003-04-15 00:00:00 Monitoring Report - Quarterly

Date: Action: 2003-07-15 00:00:00 Monitoring Report - Quarterly

Global Id: Action Type: Date: Action: T0603701065 RESPONSE 2003-10-15 00:00:00 Monitoring Report - Quarterly Global Id: T0603701065

Action Type Date: Action: RESPONSE 2004-04-15 00:00:00 Monitoring Report - Quarterly Global Id: T0603701065

T0603/01065
RESPONSE
2007-07-15 00:00:00
Monitoring Report - Semi-Annually Action Type: Date: Action:

TC3139641.1s Page 105 of 351

AVIS/FORMER NATIONAL CAR RENTAL (Continued)

Global Id: Action Type: T0603701065 RESPONSE Date: Action: 2003-01-15 00:00:00 Monitoring Report - Quarterly

T0603701065 Global Id Action Type: Date: Action: RESPONSE 2003-04-15 00:00:00 CAP/RAP - Other Re

Global Id: Action Type: Date: Action: T0603701065 RESPONSE 2003-07-15 00:00:00 Remedial Progress R T0603701065 ENFORCEMENT 2009-06-15 00:00:00 Staff Letter Action Type: Date: Action:

Action Type: Date: Action: RESPONSE 2004-10-15 00:00:00 Monitoring Report - Quarterly

Global Id: Action Type Date: Action: T0603701065 REMEDIATION 1950-01-01 00:00:00 Soil Vapor Extraction w/Other

Global Id: Action Type: Date: Action: T0603701065 REMEDIATION 1950-01-01 00:00:00 Excavate and Dispose Global Id: Action Type: Date: Action: T0603701065 RESPONSE 2009-07-15 00:00:00 Remedial Progress Report

Global Id: Action Type: Date: Action: 2009-01-15 00:00:00 Remedial Progress Report

Global Id: Action Type: T0603701065 RESPONSE Date: Action: 2009-07-15 00:00:00 Monitoring Report - Semi-Annually

T0603701065 RESPONSE 2009-01-15 00:00:00 Monitoring Report - Semi-Annually Date: Action:

T0603701065 ENFORCEMENT Action Type:

TC3139641.1s Page 106 of 351

S104163938

MAP FINDINGS Map ID EDR ID Numbe Distance (ft.)Site Database(s) EPA ID Number

AVIS/FORMER NATIONAL CAR RENTAL (Continued)

5864.8941500267167298283096407 Other Source 3/1/1998

3/1/1998 3/1/1998 5/25/2001 10/9/2001 7/15/2003 Not reported Not reported 8/6/2003 6300 35000

Not reported

IS/FORMER NATIONAL CAR RENTAL (Continued Operator:

Not reported Water System:
Not reported Water System:
Not reported Not reported Not Reported Water System:
Not reported Water System:
Not reported N Not reported
Not reported
Not reported
DAVID FAVERO
DAVID FAVERO
1210 S. 5TH ST.
LUST
33.9502601 / -1
PEJ
Not reported
Not

34 CHMIRS \$105885980 N/A

9419 AIRPORT BLVD. LOS ANGELES, CA

02-4612
8/26/200201:31:06 PM
Not reported
Not reported OES Intilication:
OES Date:
OES Time:
Incident Date:
Date Completed: Date Completed:
Properly Use:
Agency Id Number:
Agency Indibern Number:
Time Notified:
Time Completed:
Time Completed:
Surrounding Area:
Estimated Temperature:
Property Management:
Special Studies 2:
Special Studies 2:
Special Studies 4:
Special Studies 4:
Special Studies 5: Not reported Not reported

TC3139641.1s Page 108 of 351

MAP FINDINGS

Map ID Direction EDR ID Number EPA ID Number

AVIS/FORMER NATIONAL CAR RENTAL (Continued)

2001-05-24 00:00:00 Staff Letter Date: Action: T0603701065 RESPONSE 2007-05-09 00:00:00 Soil and Water Investi Action Type: Date: Action: tigation Report

Global Id: Action Type: Date: Action: T0603701065 RESPONSE 2008-01-15 00:00:00 Monitoring Report - Semi-Annually

T0603701065 RESPONSE 2008-12-27 00:00:00 Other Report / Document Global Id: Action Type: Date: Action: T0603701065 RESPONSE 2007-01-15 00:00:00 Monitoring Report - Semi-Annually Global Id: Action Type Date: Action:

T0603701065 RESPONSE 2004-01-28 00:00:00 CAP/RAP - Feasibility Study Report Global Id: Action Type: Date: Action:

LUST REG 4: Region: Regional Board: County: facid:

Solutis: Remedial action
Solutis: Remedial action
Substance: Motor Oil
Substance Quantity: Not reported
Local Case No: Not reported
Case Type: Groundwater
Abatement Method Used at the Site:
Global ID: Not reported
Staff: TCS
I ocal Agency: 19906

Local Agency: 19050
Cross Street: 986TH ST.
Enforcement Type: SEL
Date Leak Discovered: 8/13/1992
Date Leak First Reported: 1/2/2/1992
Date Confirmation Began: 12/1/1997
Date Leak Stopped: 1/2/2/1992
Date Confirmation Began: 12/1/1997
Date Leak Stopped: 900 Are aported
Date Case Last Changed on Database: Date the Case was Closed:

Spill Other Source

4
04
Los Angeles
900450498
Remedial action (cleanup) Underway
Motor Oil
Not reported
Groundwater Not reported

8/19/1992

TC3139641.1s Page 107 of 351

MAP FINDINGS

Map ID Direction Distance Distance (ft.)Site EDR ID Number EPA ID Number

(Continued) S105885980

Special Studies 6: Not reported More Than Two Substances Involved?: Not reported Resp Agnop Personel # Of Decortaminated: Not reported Responding Agency Personel # Of Injuries: Not reported Responding Agency Personel # Of Injuries: Not reported Others Number Of Patallites: Not reported Vehicle Universe Number: Not reported Vehicle State: Number: Not reported Vehicle State: Number: Not reported Vehicle State: Number: Not reported CA/DOT/PUC/ICC Number: Not reported Number: N

Not reported CA/DOT/PUC/ICC Number:
Company Name:
Reporting Officer Name/ID:
Report Date:
Comments:
Facility Telephone:
Waterway Involved:
Waterway:
Spill Site:
Cleanup By:
Containment: Containment: What Happened Type: Measure: Not reported Not reported 2002

Other: Date/Time: Year: Agency: Incident Date: 2002
Paul Hastings for National Car Rental
8/21/200212:00:00 AM
Los Angeles City Fire Department
Not reported
Yes
Merchant/Business Admin Agency: Amount: Contained: Site Type:

E Date: Substance: Quantity Released: BBLS: Not reported Gasoline vapor Not reported Cups: CUFT:

Pounds: Liters: Ounces: Pints: Quarts: Sheen: Tons: Unknown: Evacuations: Number of Injuries: Number of Fatalities: Description:

0 HISTORICAL: An underground 20,000 gallon tank was releasing vapors of Aug. 21st. The release was stopped immediately upon discovery. The RP attempted contact with the CUPA on Aug. 21st & 22nd, the CUPA

TC3139641.1s Page 109 of 351


MAP FINDINGS Map ID EDR ID Numbe Distance (ft.)Site Database(s) EPA ID Number returned their call today advising them to call CA State OES. 35 CHMIRS \$110420372 N/A 5760 WEST 96 TH ST LOS ANGELES, CA 90045 CHMIRS: OES Incident Number: OES Incident Number:
OES notification:
OES Date:
OES Totalication:
OES Date:
OES Time:
Incident Date:
Date Completed:
Property Use:
Agency incident Number:
Agency incident Number:
Time Notified:
Surrounding Area:
Estimated Temperature:
Property Management:
Special Studies 1:
Special Studies 2:
Special Studies 3: '08-6887
9/22/2008 2-32:16 PM
Not reported
Not reported Special Studies 2: Not reported Special Studies 2: Not reported Special Studies 2: Not reported Special Studies 3: Not reported Special Studies 4: Not reported Special Studies 5: Not reported Special Studies 5: Not reported Special Studies 6: Not reported More Than Two Substances Involved?*
Resp Agncy Personel # Of Decontaminated: Others Number Of Decontaminated: Others Number Of Decontaminated: Others Number Of Patallities: Others Number Of Patallities: Vehicle Makedyear: Not reported Vehicle State: Not reported Not reported State: Not reported Not reported CA/DOTPUC/ICC Number: Not reported Not reported CA/DOTPUC/ICC Number: Not reported Not reported State: Not reported Not Report Date: Not reported Not Not Report Date: Not reported Not Report Not Not Repor Not reported Gal(s) Not reported 0200 2008 Reporting Officer Na Report Date: Comments: Facility Telephone: Waterway Involved: Waterway: Spill Site: Cleanup By: Containment: What Happened: Type: Measure: Other: Year: Agency: Year: Agency: Incident Date: Admin Agency: 2008 Nutrogena Corp 9/22/2008 Los Angeles City Fire Department

TC3139641.1s Page 110 of 351

MAP FINDINGS Map ID Direction Distance EDR ID Numbe Distance (ft.)Site Database(s) EPA ID Number Responding Agency Personel # Of Fatalities: Not reported Others Number Of Decontaminated: Not reported Others Number Of Injuries: Not reported Others Number Of Fatalities: Not reported Vehicle Makelyear: Not reported Vehicle License Number: Not reported Not R Vehicle License Number:
Vehicle State:
Vehicle State:
Vehicle Id Number:
CA/DOJFPUC/ICC Number:
Company Name:
Reporting Officer Name/ID:
Report Date:
Comments:
Facility Telephone:
Waterway Involved:
Waterway:
Spill Site:
Cleanup By:
Containment:
What Happened: What Happened Type: Measure: Other: Date/Time: 1997
Neutrogena Corporation
4/25/1997/1:2-00:00 AM
Los Angeles City Fire Department
Not reported
Yes
Road
Not reported
Coaltar
Not reported
0 Year:
Agency:
Incident Date:
Admin Agency:
Amount:
Contained:
Site Type:
E Date:
Substance:
Ougstift Pales: Substance:
Quantity Released:
BBLS:
Cups:
CUFT:
Gallons:
Grams:
Pounds:
Liters:
Ounces:
Pints:
Sheen:
Tons:
Unknown:
Evacuations: Evacuations: Number of Injuries: Number of Fatalities: Description: U Material was loaded onto a truck. The truck left and went to pick up something at another location. Somewhere along the way, 1-3 drums opened up and dripped substance onto the roadway. TC3139641.1s Page 112 of 351

MAP FINDINGS Map ID Direction EDR ID Number Distance Distance (ft.)Site Database(s) EPA ID Number (Continued) S110420372 Amount: Contained: Site Type: E Date: Substance: Quantity Ro BBLS: Not reported Yes Storm drain Not reported Water 42,300 Not reported Cups: CUFT: Gallons: Grams: Pounds: Pounds: Liters: Ounces: Pints: Quarts: Sheen: Tons: Unknown: Evacuations: Number of Injuries: Number of Patalities: Description: Of Caller states a 12 inch Stand Pipe which feeds the buildings fire sprinklers broke due to unknown causes. Caller states the water went into the storm drain. Caller states there is a repair crow on site repairing broken pipe. Caller states release started at 0200 Hrs and was controlled at 0200 Hrs this norming. Caller states the building affected will not have personnel working in it until repairs are made (estimated at 2 days). Description: 35 CHMIRS \$105651257 N/A 5735 96TH STREET LOS ANGELES, CA CHMIRS:
OES Incident Number:
OES notification:
OES Date:
OES Time: 97-1655 4/25/199702:45:07 PM Not reported Not reported Not reported Not reported Not reported Incident Date: Date Completed: Property Use: Agency Id Number: Agency Jul Number
Agency Incident Number
Not reported
Not reported
Surrounding Area:
Estimated Temperature:
Not reported
Property Management:
Not reported
Special Studies 1:
Not reported
Special Studies 2:
Not reported
Special Studies 3:
Not reported
Special Studies 5:
Not reported
More Than Two Substances Involved?:
Resp Agnoy Personel # O'Decontaminated:
Responding Agency Personel # O'Decontaminated: TC3139641.1s Page 111 of 351

MAP FINDINGS Map ID Direction Distance Distance (ft.)Site EDR ID Number Database(s) EPA ID Number CHMIRS \$107450436 35 5735 WEST 96TH ST LOS ANGELES, CA 90045 04-1976
4/13200402-00:01 PM
Not reported
Not reported CHMIRS: OES Incident Number: OES notification: OES Date: OES Time: OES Time Incident Date: Date Completed: Date Completed: Property Use: Agency Id Number: Agency Id Number: Time Notified: Time Completed: Surrounding Area: Estimated Temperature: Special Studies 1: Special Studies 2: Special Studies 3: Special Studies 4: Special Studies 4: Special Studies 5: Special Studies 5: Special Studies 6: Specia Special Studies 5: Not reported Special Studies 5: Not reported Not Than Two Substances Involved?: Responding Agency Fersonel 61 Of Decordinariated: Not reported Responding Agency Personel # 07 linjuries: Not reported Responding Agency Personel # 07 linjuries: Not reported Others Number 08 linjuries: Not reported Vehicle Makey Number: Not reported Vehicle Makey Number: Not reported Vehicle Makey Number: Not reported Vehicle Indianame: Not reported Vehicle Indianame: Not reported Vehicle Indianame: Not reported CA/DOT/FUC/ICC Number: Not reported Vehicle Indianame: Not repo Not reported Company Name:
Reporting Officer Name/ID:
Report Date:
Comments:
Facility Telephone: Facility Telephone: Waterway Involved: Waterway: Spill Site: Cleanup By: Containment: What Happened: Type: Not reported Not reported Storm Drain/Pac Not reported Reporting Party Not reported Not reported Not reported Not reported Type: Measure: Not reported Not reported Not reported 2004 Neutrogena Corp 4/13/200412:00:00 AM Other: Date/Time: Year:
Agency:
Incident Date:
Admin Agency:
Amount:
Contained:
Site Type: Los Angeles City Fire Department Not reported Yes Industrial Plant TC3139641.1s Page 113 of 351



MAP FINDINGS Map ID Direction Distance EDR ID Numbe Distance (ft.)Site Database(s) EPA ID Number (Continued) Agency Id Number: Agency Incident Number: Time Notified: Time Completed: Surrounding Area: Estimated Temperature: Not reported Not reported Not reported Not reported Not reported Not reported Property Management: Special Studies 1: Special Studies 2: Special Studies 3: Not reported Special Studies 3: Not reported Special Studies 4: Not reported Special Studies 4: Not reported Special Studies 6: Not reported Special Studies 6: Not reported More Than Two Substances Involved?: Resp Agnoy Personel # Of Demotraminated: Responding Agency Personel # Of Infairlies: Responding Agency Personel # Of Infairlies: Others Number Of Decontaminated: Others Number Of Injuries: Others Number Others Othe Not reported Vehicle Id Number: CA/DOT/PUC/ICC Number: CA/DOT/PUC/ICC Number: Company Name: Reporting Officer Name/ID: Report Date: Comments: Facility Telephone: Waterway: Involved: Waterway: Spill Site: Cleanup By: Containment: Not reported 1944 I a city fd 1 a city fd 1 2/13/94 0330 Cleanup By:
Containment:
What Happened:
Type:
Measure:
Other:
Agency:
Incident Date:
Admin Agency: Admin Agency: Amount: Contained: Site Type: Not reported unknown YES OTHER OTHER
Not reported
gasoline
Not reported
Not reported Site Type: E Date: Substance: Quantity Released BBLS: Cups: CUFT: Gallons: TC3139641.1s Page 116 of 351

MAP FINDINGS Map ID Direction Distance Distance (ft.)Site EDR ID Number Database(s) EPA ID Number (Continued) S105641058 CA/DOT/PUC/ICC Number: Company Name: Reporting Officer Name/ID: Report Date: Not reported Not reported Not reported Not reported Not reported Not reported YES Report Date:
Comments:
Facility Telephone:
Waterway Involved:
Waterway:
Spill Site:
Cleanup By:
Containment:
What Happened:
Type:
Measure:
Other:
Date/Time:
Year:
Agency: Not reported YES storm drain - less than 1 gal. Not reported neutrogena corp. Not reported OrtEMICAL Not reported Okt reported Not reported Not reported Not reported STORM WATER MANAGEMENT DIV. 2030 2, Apr 95 Not reported 1000 GALS. YES Year: Agency: Incident Date: Admin Agency: Amount: Contained: PL
Not reported
SOAP SLUDGE
Not reported
Not reported Site Type: E Date: Substance: Quantity Rele BBLS: Cups: CUFT: Gallons: Grams: Pounds: Liters: Ounces: Pints: Quarts: Sheen: Tons: Unknown: Evacuation BBLS Not reported Not No Evacuations Number of Injuries: Number of Fatalities. Description: NO NO water pipe leading the ionized water system broke pumping water into the storage tank containing soap sludge causing overflow into street. less than 1 gal. entered the storm drain. 36 CHMIRS \$105632538 9620 SOUTH AIRPORT BLVD LOS ANGELES, CA CHMIRS:
OES Incident Number:
OES notification:
OES Date:
OES Time:
Incident Date: Not reported 12/13/1994 06:11:28 AM Not reported Not reported Property Use Not reported TC3139641.1s Page 115 of 351

MAP FINDINGS Map ID Direction Distance Distance (ft.)Site EDR ID Number EPA ID Number (Continued) S105632538 Ounces:
Pints:
Quarts:
Sheen:
Tons:
Unknown:
Evacuations Not reported Not reported Not reported Not reported Not reported Not reported NO Evacuations: Number of Injuries: Number of Fatalities: Description: NO NO ved report of odor. investigated and discovered spill. 6221 W. 96TH STREET 6221 W. 96TH STREET LOS ANGELES, CA 90045 Click this hyperlink while viewing on your computer to access additional ERNS detail in the EDR Site Report. 37 CHMIRS \$105669815 N/A 6221 W. 96TH ST LOS ANGELES, CA 90031 CHMIRS: OES Incident Number: DES Incident Number:
DES notification:
DES Date:
DES 2016:
DES Time:
Incident Date:
Date Completed:
Property Use:
Agency Incident Number:
Agency Incident Number:
Time Notified:
Surrounding Area:
Estimated Temperature:
Property Management:
Special Studies 1:
Special Studies 2:
Special Studies 3: 01-7391
12/22/200112-23:55 AM
Not reported
Not reported 01.7301 Special Studies 2: Not reported Special Studies 3: Not reported Special Studies 4: Not reported Special Studies 6: Not reported Special Studies 6: Not reported More Than Two Substances Involved?: Not reported Resp, annoy Personel # Of Decortamariated: Not reported Responding Agency Personel # Of Injuries: Not reported Others Number Of Decortaminated: Not reported Others Number Of Injuries: Not reported Number Other Number Others Number Of Decontain Others Number Of Injuries: Others Number Of Fatalities: Vehicle Make/year: Vehicle License Number: Vehicle State: Vehicle Id Number: Not reported TC3139641.1s Page 117 of 351

MAP FINDINGS Map ID EDR ID Numbe Direction Distance Distance (ft.)Site Database(s) EPA ID Number (Continued) ontinued CA/DOT/PUC/ICC Number: Not reported Company Name: Not reported Reporting Officer Name/ID: Not reported Company Name: Not reported Not reported Pacility Telephone: Not reported Vaterway Involved: Yes Waterway: Storm Drain Spill Site: Not reported Cleanup By: Unknown Cleanup By:
Containment:
What Happened:
Type:
Measure:
Other:
Date/Time:
Year:
Agency:
Incident Date:
Admin Agency:
Amount:
Contained:
Site Type:
E Date:
Substance:
Quantity Released Substance:
Quantity Released:
BBLS:
Cups:
Cups:
Cupr:
Cupr:
CuFT:
Gallone:
Grams:
Pounds:
Liters:
Ounces:
Pints:
Ounces:
Pints:
Sheen:
Tons:
Unknown:
Evacuations:
Number of Injuries:
Number of Fatalities:
Description: 5792 0.000000 MAIN LINE SEWER WAS BLOCKED BY GREASE RELEASED MATERIAL 37 CHMIRS \$110980604 6221 WEST 96TH STREET, PARKING LOT FOR LAX AIRPORT. LOS ANGELES, CA $\,$ 90045 $\,$ OS ANGELES, CA 90045
CHMIRS:
OES Incident Number:
OES notification:
OES Date:
OES Time:
Incident Date:
Date Completed:
Property Use:
Agency Id Number:
Agency Incident Number: '10-4352 7/19/2010 10:21:00 PM Not reported Not reported Not reported Not reported Not reported Not reported Not reported

MAP FINDINGS Map ID Direction EDR ID Numbe Database(s) EPA ID Number Not reported Not reported Not reported Not reported Not reported Not reported Quarts: Sheen: Sheen:
Tons:
Unknown:
Evacuations:
Number of Injuries:
Number of Fatalities:
Description: Not reported A sewer main ove rflowed due to a grease blockage BUDGET RENT-A-CAR 9775 AIRPORT BLVD WESTCHESTER, CA 90045 LUST S102425845 38 LUST: STATE T0603701038 33.9473602 -118.3861304 LUST Cleanup Site Region: Global Id: Latitude: Longitude: Case Type: Status: Status Date: Lead Agency: Case Worker: Open - Remediation 2011-04-29 00:00:00 LOS ANGELES RWQCB (REGION 4) MSH LOS ANGELES, CITY OF Case Worker: MSH
Local Agency: LOS ANGELES, CITY OF
RB Case Number: 900450125
LOC Case Number: Not reported
File Location: Regional Board
Potential Medic Affect: Aguifer used for drinking water supply
Potential Medic Affect: Gasoline
Site History: Gasoline
Vot reported Click here to access the California GeoTracker records for this facility: Click here to access!

LUST:
Global Id:
Contact Type:
Contact Name:
Organization Name:
Address:
City:
Email:
Phone Number: T0603701038 T0603701038 Local Agency Caseworker ELOY LUNA LOS ANGELES, CITY OF 200 North Main Street, Suite 1780 LOS ANGELES eloy.luna @lacity.org Not reported T0603701038 Regional Board Caseworker CHANDRA CANSLER LOS ANGELES RWQCB (REGION 4) Organization Name: Address: City: Email: Phone Number: Not reported
R4 UNKNOWN
ccansler@waterboards.ca.gov
Not reported T0603701038 ENFORCEMENT 2006-06-13 00:00:00 Staff Letter TC3139641.1s Page 120 of 351

MAP FINDINGS EDR ID Number EPA ID Number (Continued) intinued)
Time Notified: Not reported
Time Completed: Not reported
Time Completed: Not reported
Time Completed: Not reported
Estimated Temperature: Not reported
Froperty Management: Not reported
Special Studies 1: Not reported
Special Studies 2: Not reported
Special Studies 2: Not reported
Special Studies 3: Not reported
Special Studies 4: Not reported
Special Studies 6: Not reported
More Than Two Substances Involved?:
Responding Agency Personel # Of Patallities:
Others Number Of Patallities:
Vehicle Makelywar: Not reported
Vehicle State: Number Not reported
Not reported
Not reported
Vehicle State: Number Not reported
Not reported S110980604 Not reported Vehicle Id Number: CA/DOT/PUC/ICC Number: Not reported Not reported Not reported Not reported Not reported Not reported Yes Ballona Creek Airport Company Name: Reporting Officer Name/ID: Report Date: Comments: Facility Telephone: Waterway Involved: Waterway: Spill Site: Spill Site.
Cleanup By:
Cleanup By:
Containment:
What Happener
Type:
Other:
Date/Time:
Year:
Agency:
Incident Date:
Admin Agency:
Amount:
Contained:
Site Type: Airport Arean Airport Responsible Party Not reported Not reported Not reported Gal(s) Not reported 1830 2010 L.A. City Sewer Maintenance 7/19/2010 L.A. City Sewer Maintenance
7/19/20/10
Los Angeles City Fire Department
Not reported
Yes
Balliona Creek
Not reported
Sewage
655
Not reported
Not reported Site Type: E Date: Substance: Quantity Re BBLS: Cups: CUFT: Gallons: Grams: Pounds: Liters: Ounces: Pints:

Map ID Direction

MAP FINDINGS Map ID Direction Distance Distance (ft.)Site EDR ID Number EPA ID Number BUDGET RENT-A-CAR (Continued) S102425845 Global Id: Action Type: Date: Action: T0603701038 RESPONSE 2007-12-15 00:00:00 Interim Remedial Action Global Id: Action Type: Date: Action: T0603701038 RESPONSE 2009-04-15 00:00:00 Monitoring Report - Quarterly Global Id: T0603701038 Action Type: Date: Action: RESPONSE 2008-02-14 00:00:00 Request for Closure Global Id: Action Type: Date: Action: T0603701038 RESPONSE 2004-10-15 00:00:00 Monitoring Report - Quarterly Global Id: T0603701038 RESPONSE 2008-04-15 00:00:00 Monitoring Report - Quarterly Action Type Date: Action: T0603701038 Global Id: Action Type: Date: Action: RESPONSE 2008-01-15 00:00:00 Monitoring Report - Quarterly T0603701038 REMEDIATION 1950-01-01 00:00:00 Vacuum Extract Global Id: Action Type: Date: Action: T0603701038 Global Id: RESPONSE 2002-10-15 00:00:00 Monitoring Report - Quarterly Action Type Date: Action: T0603701038 RESPONSE 2005-10-15 00:00:00 Monitoring Report - Quarterly Global Id: Action Type: Date: Action: Global Id: Action Type Date: Action: T0603701038 ENFORCEMENT 2007-10-12 00:00:00 Staff Letter T0603701038 Action Type: Date: Action: RESPONSE 2006-01-15 00:00:00 Monitoring Report - Quarterly

TC3139641.1s Page 119 of 351

TC3139641.1s Page 118 of 351

TC3139641.1s Page 121 of 351

36

MAP FINDINGS Map ID

EDR ID Numbe Distance (ft.)Site Database(s) EPA ID Number

BUDGET RENT-A-CAR (Continued) S102425845

Date: Action: 2008-11-06 00:00:00 Request for Closure Global Id: Action Type Date: Action: T0603701038 ENFORCEMENT 2004-04-26 00:00:00 Staff Letter Global Id: Action Type: Date: Action: T0603701038 RESPONSE

2009-08-26 00:00:00 Request for Closure Global Id: Action Type: Date: Action: 1999-07-13 00:00:00 13267 Requirement

Global Id: Action Type: Date: Action: RESPONSE 2010-07-15 00:00:00 Soil and Water Invest

T0603701038 RESPONSE 2010-04-15 00:00:00 Monitoring Report - Quarterly Action Type Date: Action:

Global Id: Action Type: Date: Action: T0603701038 RESPONSE 2010-07-15 00:00:00 Monitoring Report - Semi-Annually

T0603701038 RESPONSE 2008-10-15 00:00:00 Monitoring Report - Quarterly Action Type: Date: Action:

T0603701038 Global Id Action Type: Date: Action: RESPONSE 2009-01-15 00:00:00 Monitoring Report - Quarterly

T0603701038 RESPONSE 2003-04-15 00:00:00 Monitoring Report - Quarterly Global Id: Action Type: Date: Action: T0603701038 RESPONSE 2002-07-31 00:00:00 Other Report / Docum Global Id: Action Type Date: Action:

T0603701038 RESPONSE 2002-07-15 00:00:00 Monitoring Report - Quarterly

TC3139641.1s Page 122 of 351

MAP FINDINGS Map ID Direction EDR ID Number Database(s) EPA ID Number

BUDGET RENT-A-CAR (Continued) S102425845 Date: Action: 2006-08-15 00:00:00 Other Report / Document

Global Id: Action Type Date: Action: T0603701038 RESPONSE 2005-07-15 00:00:00 Monitoring Report - Quarterly

Global Id: Action Type: Date: Action: T0603701038 RESPONSE 2003-10-15 00:00:00 Monitoring Report - Quarterly

Date: Action: 2004-01-30 00:00:00 Interim Remedial Action Plan

Global Id: Action Type: Date: Action: T0603701038 RESPONSE 2004-07-15 00:00:00 Monitoring Report - Quarterly

Global Id:

T0603701038 RESPONSE 2006-04-14 00:00:00 Soil and Water Investi Action Type Date: Action:

Global Id:

T0603701038 RESPONSE 2006-07-15 00:00:00 Monitoring Report - Quarterly Action Type Date: Action: Global Id:

T0603701038 ENFORCEMENT 2010-04-01 00:00:00 Staff Letter Action Type Date: Action: T0603701038 Global Id: Action Type Date: Action: ENFORCEMENT 2002-06-25 00:00:00 Staff Letter

Global Id: Action Type Date: Action: T0603701038 RESPONSE 2007-07-15 00:00:00 Monitoring Report - Quarterly

T0603701038 REMEDIATION 1950-01-01 00:00:00 Soil Vapor Extraction w/Other

T0603701038 RESPONSE 2007-04-15 00:00:00 Monitoring Report - Quarterly Global Id: Action Type Date: Action:

TC3139641.1s Page 124 of 351

S102425845

MAP FINDINGS

Map ID Direction EDR ID Number EPA ID Number

BUDGET RENT-A-CAR (Continued) S102425845

Global Id: Action Type: Date: Action: T0603701038 RESPONSE 2006-10-15 00:00:00 Monitoring Report - Quarterly

Global Id: Action Type: Date: Action: T0603701038 RESPONSE 2002-10-15 00:00:00 Remedial Progress Report

Global Id-T0603701038 Action Type Date: Action: ENFORCEMENT 2009-03-12 00:00:00 Staff Letter T0603701038

Global Id: Action Type: Date: Action: Other 1950-01-01 00:00:00 Leak Reported T0603701038 Action Type RESPONSE

2006-04-15 00:00:00 Monitoring Report - Quarterly Date: Action: T0603701038 Global Id Action Type: Date: Action: RESPONSE 2006-04-18 00:00:00 Request for Closure

Action Type: Date: Action:

Global Id: Action Type: Date: Action: T0603701038 RESPONSE 2003-01-15 00:00:00 Monitoring Report - Quarterly

T0603701038 RESPONSE 2004-04-15 00:00:00 Monitoring Report - Quarterly

T0603701038 RESPONSE 2003-07-15 00:00:00 Global Id: Action Type Date: Action: Monitoring Report - Quarterly

T0603701038 RESPONSE 2007-01-15 00:00:00 Monitoring Report - Quarterly Global Id: Action Type: Date: Action:

MAP FINDINGS

Map ID Direction EDR ID Number EPA ID Number

BUDGET RENT-A-CAR (Continued)

Global Id: Action Type Date: Action: T0603701038 RESPONSE 2007-10-15 00:00:00 Monitoring Report - Quarterly

Global Id: Action Type: Date: Action: T0603701038 RESPONSE 2003-01-15 00:00:00 Remedial Progress Report

Global Id: T0603701038 Action Type Date: Action: RESPONSE 2003-04-15 00:00:00 Remedial Progress Report

Global Id: Action Type: Date: Action: T0603701038 ENFORCEMENT 2009-06-15 00:00:00 Staff Letter

Global Id: T0603701038 RESPONSE Action Type 2005-04-15 00:00:00 Monitoring Report - Quarterly Date: Action: T0603701038

Global Id: Action Type: Date: Action: RESPONSE 2009-07-15 00:00:00 Monitoring Report - Semi-Annually

T0603701038 RESPONSE 2004-01-15 00:00:00 Monitoring Report - Quarterly Global Id: Action Type: Date: Action:

T0603701038 RESPONSE 2003-10-15 00:00:00 Remedial Progress Report Global Id: Action Type Date: Action:

T0603701038 RESPONSE 2005-01-15 00:00:00 Monitoring Report - Quarterly Global Id: Action Type: Date: Action:

T0603701038 RESPONSE 2003-07-15 00:00:00 Remedial Progress Report Global Id: Action Type Date:

LUST REG 4:

Region:
Regional Board:
County:
facid:
Status:

Not reported

5962.8914044493064116533678947

Not reported 4/1/1993

Local Case No: Case Type: Abatement Metho Global ID: Not reported Groundwater the Site: T0603701038 W Global ID: Staff: Local Agency: Cross Street: Not reported MSH 19050 96TH ST

4/1/1993 3/20/1998 7/13/1999 4/26/2004 Not reported 7/13/1999 8/10/2000 120000 Not reported No

al Action Taken:
Not reported
Not reported
Not reported
Not reported
MR. SCOTT GREEN
P.O. BOX 747
LUST
33.9473602 / -1
PEJ
Not reported RP Address: Program: Lat/Long: Local Agency Staff: Beneficial Use: Priority: Cleanup Fund Id: Suspended: Assigned Name: Summary: Not reported Not reported Not reported Not reported Not reported

NOT reported
GW MON RPT & FP REMOVAL; 8/30/00 3RD QTR GW MON; 12/18/00 4TH QTR GW
MON & GRADIENT ASSESSM.; 3/20/01 1ST QTR GW MON RPT & GRADIENT
ASSESSM.; 3/26/01 WP FEASIBILITY STUDY REMED. SYSTEM INSTALL.

TC3139641.1s Page 126 of 351

MAP FINDINGS Map ID Direction EDR ID Numbe Distance (ft.)Site Database(s) EPA ID Number

BUDGET RENT-A-CAR-LAX (Continued) Ocean Blue Environmental 4/5/2008

Agency: Incident Date: Admin Agency: Amount: Contained: Site Type: E Date: Substance: Quantity Releas BBLS: 4/5/2008 Los Angeles City Fire Department Not reported Yes Not reported Not reported Diesel Fuel 50 Not reported Cups: CUFT:

Not reported Liters: Ounces: Pints:
Quarts:
Sheen:
Tons:
Unknown:
Evacuations:
Number of Injuries:
Number of Patalities:
Description:

RP states that mechanical failure of fuel port caused a separation of fuel line at the truck which caused a release of diesel fuel. The release went onto the parking lot and into a catch basin. All diesel was recovered from the catch basin. No release into any waterway. Description:

9775 AIRPORT BLVD 9775 AIRPORT BLVD LOS ANGELES, CA 38 ERNS 2008867105 N/A

Click this hyperlink while viewing on your computer to access additional ERNS detail in the EDR Site Report.

RESORT RENT A CAR 6151 W 98TH ST LOS ANGELES, CA 90045 39 LUST S109117712

MAP FINDINGS

LUST: STATE T0603790524 33.947341 -118.393047 LUST Cleanup Site Open - Site Assessment 1991-09-30 00:00:00 LOS ANGELES, CITY OF WR UST:
Region:
Global Id:
Latitude:
Longitude:
Case Type:
Status:
Status Date:
Lead Agency:
Case Worker:
Local Agency:
RB Case Number:
LOC Case Number: WR LOS ANGELES, CITY OF Not reported Not reported

TC3139641.1s Page 128 of 351

EDR ID Number

EPA ID Number

S109117712

MAP FINDINGS Map ID Direction Distance Distance (ft.)Site

HIST CORTESE U001561823 BUDGET RENT-A-CAR-LAX 9775 AIRPORT BLVD LOS ANGELES, CA 90045

> CORTESE Region: Facility County Code: Reg By: Reg Id: 19 LTNKA 900450125 '08-2583

CORTESE:

CHMIRS:
OES Incident Number:
OES Incident Number:
OES Date:
OES Date:
OES Date:
OES Time:
Incident Date:
Date Completed:
Property Use:
Agency Incident Number:
Time Notified:
Time Completed:
Surrounding Area:
Expense Number:
Special Studies 1:
Special Studies 2:
Special Studies 3:
Special Studies 3:
Special Studies 3:
Special Studies 3:

CHMIRS*
CHES Incident Number: '08-2583

OES Incident Number: '08-2583

OES Detection: '4/3/2008 2-44-32 PM

OES Detection: 'A/3/2008 2-44-32 PM

OES Detection: Not reported Company Name: Reporting Officer Name/ID: Report Date:

Report Date:
Comments:
Facility Telephone:
Waterway Involved:
Waterway:
Spill Site:
Cleanup By:
Containment:
What Happened:
Type:
Measure:
Other:
Date/Time:
Year: Not reported Not reported Not reported No Not reported Airport Contractor Not reported Not reported Gal(s) Not reported 1130 2008

EDR ID Number Database(s) EPA ID Number

Potential Media Affect: Soil
Potential Contaminants of Concern: Diesel
Site History: Not reported Click here to access the California GeoTracker records for this facility: LUST: Global Id: Contact Type: Contact Name: Organization Name: Address: City: Email: Phone Number Global Id: Global Id: Contact Type: Contact Name: Organization Name: Address: City: Email: Phone Number:

Map ID Direction Distance Distance (ft.)Site

RESORT RENT A CAR (Continued)

File Location: Potential Media Affect:

T0603790524
Regional Board Caseworker
YUE RONG
LOS ANGELES RWOCB (REGION 4)
320 W. 41h ST., SUITE 200
Los Angeles
yrong@waterboards.ca.gov
Not reported T0603790524 Local Agency Caseworker TBD LOS ANGELES, CITY OF 200 N. MAIN ST. RM. 970 LOS ANGELES

T0603790524 Other 1950-01-01 00:00:00 Leak Reported T0603790524 Other 1950-01-01 00:00:00 Leak Discovery

40 5900 WEST 98TH S LOS ANGELES, CA

LUST: Global ld: Action Type: Date: Action:

Global Id: Action Type: Date: Action:

CHMIRS: OES Incident Number: 99-3775 OES Incident Number:
OES notification:
OES Date:
OES Time:
Incident Date:
Date Completed:
Property Use:
Agency Id Number:
Agency Incident Number:
Time Notified:
Time Completed:
Surrounding Areaure:
Estimated Temperature:
Special Studies 1: 99-3775 9/8/199904:07:59 PM Not reported Not reported Not reported Not reported Not reported Not reported Not reported

Not reported

TC3139641.1s Page 129 of 351

CHMIRS \$105660045

TC3139641.1s Page 127 of 351

(Continued)

Special Studies 2: Not reported
Special Studies 3: Not reported
Special Studies 4: Not reported
Special Studies 5: Not reported
Special Studies 6: Not reported
More Than Two Substances Involved?: Resp Agncy Personel # Of Decontaminated: Responding Agency Personel # Of Injuries: Responding Agency Personel # Of Fatalities: Others Number Of Decontaminated: Others Number Of Decontarn
Others Number Of Injuries:
Others Number Of Fatalities:
Vehicle Make/year:
Vehicle License Number:
Vehicle State:

Vehicle Id Number: CA/DOT/PUC/ICC Number: Company Name:
Reporting Officer Name/ID:
Report Date:
Comments:
Facility Telephone:
Waterway Involved:
Waterway:
Spill Site:
Cleanup By:

Cleanup By: Containment: What Happened: What Happene Type: Measure: Other: Date/Time: Year: Agency: Incident Date: Admin Agency: Amount: Contained: Site Type:

Cups: CUFT: Gallons: Grams: Pounds:

Number of Injuries

Not reported Not reported Not reported Not reported

Not reported
Not reported
Not reported
Not reported
Not reported
Not reported
Not reported
Not reported
Not reported
Not reported
Not reported
Not reported
Not reported
Not reported
Not reported
Not reported
Not reported
Not reported
Not reported
Not reported
Not reported
Not reported
Not reported
Not reported
Not reported
Not reported
Not reported
Not reported
Not reported
Not reported
Not reported
Not reported
Not reported
Not reported
Not reported
Not reported
Not reported
Not reported
Not reported
Not reported
Not reported
Not reported
Not reported
Not reported
Not reported
Not reported
Not reported
Not reported
Not reported
Not reported
Not reported
Not reported
Not reported
Not reported
Not reported
Not reported
Not reported
Not reported
Not reported
Not reported
Not reported
Not reported
Not reported
Not reported
Not reported
Not reported
Not reported
Not reported
Not reported
Not reported
Not reported
Not reported
Not reported
Not reported
Not reported
Not reported
Not reported
Not reported
Not reported
Not reported
Not reported
Not reported
Not reported
Not reported
Not reported
Not reported
Not reported
Not reported
Not reported
Not reported
Not reported
Not reported
Not reported
Not reported
Not reported
Not reported
Not reported
Not reported
Not reported
Not reported
Not reported
Not reported
Not reported
Not reported
Not reported
Not reported
Not reported
Not reported
Not reported
Not reported
Not reported
Not reported
Not reported
Not reported
Not reported
Not reported
Not reported
Not reported
Not reported
Not reported
Not reported
Not reported
Not reported
Not reported
Not reported
Not reported
Not reported
Not reported
Not reported
Not reported
Not reported
Not reported
Not reported
Not reported
Not reported
Not reported
Not reported
Not reported
Not reported
Not reported
Not reported
Not reported
Not reported
Not reported
Not reported
Not reported
Not reported
Not reported
Not reported
Not reported
Not reported
Not reported
Not reported
Not reported
Not reported
Not reported
Not reported
Not r

E Date: Substance: Quantity Re BBLS: Not reported Unk Not reported

Liters:
Ounces:
Pints:
Quarts:
Sheen:
Tons:
Unknown:
Evacuatio

TC3139641.1s Page 130 of 351

MAP FINDINGS Map ID Direction Distance

EDR ID Numbe Distance (ft.)Site Database(s) EPA ID Number

HONEYWELL, INC. (Continued) Not reported Not reported Structure Failure Tank PARK ONE Not reported How Leak Discovered: How Leak Stopped: Cause of Leak: Leak Source: Operator: Water System:

9055.738714298570376090945651

Water System: Mot reported Well Name: Terported Approx. Dist To Production for reported Approx. Dist To Production Well (ft): Source of Cleanup Funding: Preliminary Site Assessment Workplan Submit Preliminary Site Assessment Workplan Submit Preliminary Site Assessment Began: Pollution Characterization Began: Pollution Characterization Began: Remedial Action Monitoring Began: Enforcement Action Date in Professional State Office (State On Date Information Action Monitoring Began: Enforcement Action Date: 9055.738714
Tank
Not reported
Not reported
5/10/1991
9/11/1995
9/23/1998
Not reported
Not reported
Not reported
Not reported
Not reported
Verported
Not reported
Not reported
Not reported oii: dial Action Taken:

Not reported Not reported Not reported Not reported TRW TRW 2525 190TH ST W, TORRANCE, CA 90504-6099 SLIC 33.94699 / -1

Remedial Action Underway:
Post Remedial Action Monitoring Begat
Enforcement Action Date:
Hist Max MTBE Date:
Hist Max MTBE Conc in Grundwater:
Soil Qualifier:
Not report
Organization:
Owner Contact:
Not report
Responsible Party:
TRW
RP Address:
2255 1907
Program:
Luccal Agency Staff:
Beneficial Use:
Not report
Ficting:
33,94699 /
Local Agency Staff:
PEJ
Beneficial Use:
Not report
Suspended:
Not report
Summary:
Hist Is A PEJ Not reported

1 Not reported
Not reported
Not reported
Not reported
THIS IS A COST RECOVERY CASE (SLIC).
SLIC #346

SLIC: Region: Facility Status: Status Date: Global Id: STATE Open - Remediation 1998-09-23 00:00:00 T0603701048

Global Id:
Leand Agency:
Long Aude:
Local Agency:
RB Case Number:
Local Agency:
RB Case Number:
RB Case Number:
Local Agency:
RD Case Number:
RD Case Number:
Not Reported
Aguiller used for drinking water supply
Potential Contaminants of Concern:
Solvents
Site History:
Not reported

Click here to access the California GeoTracker records for this facility

TC3139641.1s Page 132 of 351

EDR ID Number

MAP FINDINGS Map ID Direction EDR ID Number Database(s) EPA ID Number

> (Continued) S105660045

0 Irritant in air that was reported and 3 persons were transported to the hospital. Fire Department did not detect anything

41 HONEYWELL INTERNATIONAL INC. (SEPULVEDA) SLIC 1000249111 CAD028445237 9851 SOUTH SEPULVEDA BLVD. LOS ANGELES, CA 90045

SLIC: LIC:
Region:
Facility Status:
Status Date:
Global Id:
Lead Agency:
Lead Agency Case Number:
Latitude:
Longitude:
Case Type:
Case Worker:
Loreal Agency: STATE
Open - Site Assessment
2002-06-30 00:00:00
SL184101393
LOS ANGELES RWQCB (REGION 4)
Not reported
3:0.30469734695595
-118.307941589355
Cleanup Program Site
SR
Not reported
Not reported

Case Worker: Local Agency: RB Case Number: File Location: Potential Media Affected: Potential Contaminants o SR Not reported : 0346 Not reported ! Not reported Ifected: Not reported nants of Concern: Aviation Site History: Not reported Click here to access the California GeoTracker records for this facility:

HONEYWELL, INC. 9851 SEPULVEDA BLVD LOS ANGELES, CA 9000 LUST REG 4: Region: Regional Board: County: facid: 4 04 Los Angeles 900450225

W Global ID.

Staff: SLC
Local Agency: 1955
Cross Street: CENTURY B
Enforcement Type: Not reported
Date Leak First Reported:
Date Leak First Reported:
Date Leak First Reported:
Date Leak First Reported:
Date Leak Stopped: Not reported
Date Leak Stopped: Not reported
Date Case Last Changed on Database:
Date the Case Last Changed on Database: 1/27/1989

3/20/1996

TC3139641.1s Page 131 of 351

MAP FINDINGS Map ID Direction Distance Distance (ft.)Site Database(s) EPA ID Number

HONEYWELL INTERNATIONAL CORP. 42 SLIC S104549312 9851 SEPULVEDA LOS ANGELES, CA 90045

SLIC: Region: 4
Facility Status: Remediation 0346
Substance: VOCs
Staff: AS

42 ALLIED-SIGNAL INC. (PARK HIST CORTESE \$103677809

9851 SEPULVEDA LOS ANGELES, CA 90045 CORTESE: Region: Facility County Code: Reg By: Reg Id: CORTESE

9851 SEPULVADA BLVD 1ST FLOOR OF BLDG #1 9851 SEPULVADA BLVD 1ST FLOOR OF BLDG #1 LOS ANGELES, CA

Click this hyperlink while viewing on your computer to access additional ERNS detail in the EDR Site Report.


43 LACEY 20 LLC ENVIROSTOR S103677978 9920 LA CIENEGA BLVD INGLEWOOD, CA 90301

ENVIROSTOR: Site Type: Site Type Detailed: Corrective Action Corrective Action Acres: NPL: Regulatory Agencies: Lead Agency: 0 NO NONE SPECIFIED NONE SPECIFIED Not reported * Unknown Cleanup Chatsworth 80001320

Lead Agency:
Program Manager:
Supervisor:
Division Branch:
Facility ID:
Site Code:
Assembly:
Senate:
Special Program:
Status:
Status:
Status:
Status:
Date: 80001320 Not reported 51 51 Not reported * Inactive 2008-01-01 00:00:00 NO NONE SPECIFIED Not reported

Status Date: Restricted Use: Site Mgmt. Req.: Funding: Not reported 33.945709655304803 -118.36914539337199 Longitude:

TC3139641.1s Page 133 of 351



Map ID	MAP FINDINGS		
Direction Distance Distance (tt)Site	Database(s)	EPA ID Number
45	FEDERAL EXPRESS LAX HUB FEDERAL EXPRESS LAX HUB LOS ANGELES, CA Clink: his hyperlink while viewing on your computer to access additional ERNS detail in the EDR Site Report.	ERNS	90466049 N/A
45	LAX SERVICE RD POST 2	ERNS	90186428
	LAX SERVICE RD POST 2 LOS ANGELES, CA Click this hypedink while viewing on your computer to access additional ERNS detail in the EDR Site Report.		N/A
45	FEDERAL EXPRESS LAX HUB 5927 W. IMPERIAL HIGHWAY FEDERAL EXPRESS LAX HUB 5927 W. IMPERIAL HIGHWAY LOS ANGELES, CA Click.this.typedfink while viewing on your computer to access additional ERNS detail in the EDR Site Report.	ERNS	90185499 N/A
45	AREA-10 HANGER/DELTA LAX AREA-10 HANGER/DELTA LAX LOS ANGELES, CA Click: this: bypedlink: while viewing on your computer to access additional ERNS detail in the EDR Site Report.	ERNS	8714698 N/A
45	GATE 105 AT LAX TERMINAL GATE 105 AT LAX TERMINAL LOS ANGELES, CA Click this hypediak while viewing on your computer to access additional ERNS detail in the EDR Site Report.	ERNS	98467315 N/A
	occurrence in the course of the Lore report.		

Map ID	MAP FINDINGS		
Direction			EDR ID N
	e (ft.)Site	Database(s)	EPA ID N
44	HYATT L A X 6225 W CENTURY BLVD LOS ANGELES, CA 90045	SLIC	1000421 CAD9823
	SLIC: Region: 4 Facility Status: No further action required 0977 SUC: 0977 Substance: TPH/VOCs Staff: John Geroch		
45	GATE 119 - LAX GATE 119 - LAX LOS ANGELES, CA 90045	ERNS	9334633 N/A
	Click this hyperlink while viewing on your computer to access additional ERNS detail in the EDR Site Report.		
45	GATE 123 LAX AIRPORT GATE 123 LAX AIRPORT LOS ANGELES, CA	ERNS	9330934 N/A
	Click this hyperlink while viewing on your computer to access additional ERNS detail in the EDR Site Report.		
45	LAX AIRPORT, GATE 123 LAX AIRPORT, GATE 123 LOS ANGELES, CA	ERNS	9330934 N/A
	Click this hyperlink while viewing on your computer to access additional ERNS detail in the EDR Site Report.		
45	RUNWAY 25 RIGHT AT LAX RUNWAY 25 RIGHT AT LAX LOS ANGELES, CA	ERNS	9123466 N/A
	Click this hyperlink while viewing on your computer to access		

Map ID Direction	MAP FINDINGS		EDR ID Number
Distance Distance (ft.)Site	Database(s)	EPA ID Number
45	EASTERN REFUELING AREA/@ LAX. EASTERN REFUELING AREA/@ LAX. LOS ANGELES, CA	ERNS	8715818 N/A
	Click this hypadind while viewing on your computer to access additional ERNS detail in the EDR Site Report.		
45	TAXIWAY AZ SPOT 6 LAX TAXIWAY AZ SPOT 6 LAX LOS ANGELES, CA 90045	ERNS	99649942 N/A
	Click this hyperlink while viewing on your computer to access additional ERNS detail in the EDR Site Report.		
45	ICC SPOT TEN LAX AIRPORT ICC SPOT TEN LAX AIRPORT LOS ANGELES, CA	ERNS	99647166 N/A
	Click this hyperlink while viewing on your computer to access additional ERNS detail in the EDR Site Report.		
45	PAC OCEAN/END LAX RUNWAY TO S. BUOY E.S. PAC OCEAN/END LAX RUNWAY TO S. BUOY E.S. LOS ANGELES, CA	ERNS	8715277 N/A
	Click this hyperlink while viewing on your computer to access additional ERNS detail in the EDR Site Report.		
45	LAX AIRPORTITAXIWAY:K-32 LAX AIRPORTITAXIWAY:K-32 LOS ANGELES, CA	ERNS	8714369 N/A
	Click this hypediful while viewing on your computer to access additional ERNS detail in the EDR Site Report.		

MAP FINDINGS Map ID EDR ID Number Distance (ft.)Site Database(s) EPA ID Number LAX, SATELLITE-3,GATE-34 LAX, SATELLITE-3,GATE-34 LOS ANGELES, CA Click this hyperlink while viewing on your computer to access additional ERNS detail in the EDR Site Report. 10MI OFFSHORE/270 DEGREES FROM LAX TOWER 10MI OFFSHORE/270 DEGREES FROM LAX TOWER LOS ANGELES, CA 45 ERNS 8872993 N/A Click this hyperlink while viewing on your computer to access additional ERNS detail in the EDR Site Report. TRANSPORTATION SECURITY ADMINISTRATION AT LAX 5757 W. CENTURY BLVD LOS ANGELES, CA 90045 CERCLIS 1014202333 CAN000908947 LOS ANGELES, CA 90045
CERCLIS:
Site ID:
EPA ID:
Facility County:
Short Name:
Congressional District:
SMSA Number:
USGC Hydro Init:
Federal Facility:
DMINS Number:
Site Orphan Flig:
RCRA ID:
USGS Quadrangle:
USGS Guadrangle:
Site Init By Prog: 0908947
CAN000908947
LOS ANGELES
TRANSPORTATION SECURITY A
Not reported
S
Not reported Site Init By Prog S Not reported Not reported Not reported 09 NFRAP Flag: Parent ID: RST Code: EPA Region: 09
Not reported
Not reported
Not on the NPL
Not reported
Not reported
Not reported
Fed Fac Prelimi
20100907
06037
Not reported Classification: Site Settings Code: NPL Status: DMNSN Unit Code: DMNSN Unit Code: RBRAC Code: RResp Fed Agency Code: Non NPL Status: Non NPL Status Date: Site Fips Code: CC Concurrence Date: CC Concurrence FY: Alias EPA ID: Site FUDS Fiag: Assessment Review Start Needed Not reported Not reported Not reported N CERCLIS Site Contact Name(s):
Contact ID: 9270438.00000 TC3139641.1s Page 138 of 351

40

MAP FINDINGS Map ID EDR ID Numbe Database(s) EPA ID Number Not reported Not reported Not reported Not reported Not reported Not reported Agency Incident Number: Time Notified: Time Notified:
Time Completed:
Surrounding Area:
Estimated Temperature:
Property Management:
Special Studies 1:
Special Studies 2:
Special Studies 3:
Special Studies 4: Not reported Unocal Not reported Unocal Not reported Not reported Not reported Not reported Comments:
Facility Telephone:
Waterway Involved:
Waterway:
Spill Site:
Cleanup By:
Containment:
What Happened:
Type:
Measure:
Other:
Date/Time:
Year: Not reported Not reported PETROLEUM Not reported Not reported Not reported 1994 unocal 1705/14june94 Not reported Year: Agency: Incident Date: Admin Agency: Amount: Contained: Site Type: E Date: Substance: unknown NO S/S Not reported petroleum hydro carbons Not reported Not reported Not reported Not reported Not reported Quantity Re BBLS: Cups: CUFT: Gallons: Grams: Pounds: Liters: Ounces: Not reported Not reported Not reported Not reported Not reported TC3139641.1s Page 140 of 351

MAP FINDINGS Map ID Direction EDR ID Number Database(s) EPA ID Number TRANSPORTATION SECURITY ADMINISTRATION AT LAX (Continued) 1014202333 Dawn Richmond (415) 972-3097 Site Assessment Manager (SAM) Not reported Contact Name: Contact Tel: Contact Title: Contact Email: ...anne: 13000119
...anne: TRANSPORTATION SECURITY ADMINISTRATION AT LAX Alias Address: 5757 W. CENTURY BLVD
LIGS ANGELES, CA 90045
Alias Comments: Not reported
Site Description: Not reported
ERCUS Assessment Hier-CERCLIS Site Alias Name(s): CERCLIS Assessment History: Action Code 001 DISCOVERY Action Code: Action: Date Started: Date Completed: Priority Level: Operable Unit: Primary Responsibility: Not reported 11/25/2008 Not reported SITEWIDE EPA Fund-Financed Planning Status: Urgency Indicator Action Anomaly: For detailed financial records, contact EDR for a Site Report. Action Code Action Code: Action: Date Started: Date Completed: Priority Level: Operable Unit: Primary Responsibility: Planning Status: Urgency Indicator: Action Anomaly: 001
PRE-CERCLIS SCREENING
Not reported
08/31/2010
Not reported
SITE/MIDE
EPA Fund-Financed For detailed financial records, contact EDR for a Site Report.: Click this hyperlink while viewing on your computer to access additional US CERCLIS Financial: detail in the EDR Site Report. CHMIRS \$105635220 #3272 5552 WEST CENTURY BLVD LOS ANGELES, CA 90045 OS ANGELES, CA 90045
CHMIRS:
OES Incident Number.
OES notification:
OES Date:
OES Time:
Incident Date:
Date Completed:
Property Use:
Agency Id Number: 2791 Not reported 6/21/1994 02:15:59 PM Not reported Not reported Not reported TC3139641.1s Page 139 of 351

47

MAP FINDINGS Map ID Direction Distance Distance (ft.)Site EDR ID Number Database(s) EPA ID Number S105635220 (Continued) ontinued)
Pints:
Quarts:
Sheen:
Tons:
Unknown:
Evacuations:
Number of Injuries:
Description: NO during construction project soil sample shows contamination 76 PRODUCTS STATION #3272 47 HIST CORTESE \$105024594 5552 CENTURY LOS ANGELES, CA 90045 CORTESE: CORTESE 19 LTNKA 900450389 Reg By: Reg Id: 47 5552 WEST CENTURY BLVD, SERVICE STATION #3272 5552 WEST CENTURY BLVD, SERVICE STATION #3272 ERNS 94381056 LOS ANGELES, CA 90045 Click this hyperlink while viewing on your computer to access additional ERNS detail in the EDR Site Report. 76 PRODUCTS STATION #3272 5552 CENTURY BLVD W WESTCHESTER, CA 90045 47 LUST S102439910 LUST: STATE STATE
T0603701061
33.9451603
-118.3779282
LUST Cleanup Site
Completed - Case Closed
2009-11-12 00:00:00
LOS ANGELES RWQCB (REGION 4)
YR Global Id: Latitude: Longitude: Case Type: Status: Status Date: Lead Agency: Case Worker: Local Agency: RB Case Number: LOC Case Number: File Location: Potential Media Affect: LOS ANGELES, CITY OF Potential Contaminants of Concern: Other Solvent or Non-Petroleum Hydrocarbon
Site History: CASE CLOSED BY LA CITY FD. PRIOR 1/12/1999 Click here to access the California GeoTracker records for this facility: LUST: Global Id: T0603701061 TC3139641.1s Page 141 of 351

76 PRODUCTS STATION #3272 (Continued)

Contact Type: Contact Name

Regional Board Caseworker
JAY HUANG
LOS ANGELES RWQCB (REGION 4)
320 WEST 4TH STREET, SUITE 200
LOS ANGELES
jhuang@waterboards.ca.gov
2135766711 Organization Name Address: City: Email: Phone Number:

T0603701061 Local Agency Caseworker ELOY LUNA LOS ANGELES, CITY OF 200 North Main Street, Suite 1780 LOS ANGELES soly, Juna@lacity.org Global Id: Contact Type: Contact Name: Organization Name Address: City: Email: Phone Number:

LUST: Global Id: Action Type:

Global Id:

T0603701061 ENFORCEMENT Date: Action: 2009-01-16 00:00:00 Staff Letter T0603701061

Global Id: Action Type: Date: Action: RESPONSE 2009-08-27 00:00:00 Soil and Water Invest ation Report

Global Id: Action Type: Date: Action: T0603701061 RESPONSE 2008-11-15 00:00:00 Other Report / Docum

T0603701061

Global Id: Action Type: Date: Action: Other 1950-01-01 00:00:00 Leak Discovery T0603701061 ENFORCEMENT 2009-10-27 00:00:00 Site Visit / Inspection / Sampling Global Id: Action Type: Date: Action:

Global Id: Action Type Date: Action: T0603701061 ENFORCEMENT 2009-10-21 00:00:00 Notification - Preclosure Global Id: Action Type: Date: Action: T0603701061 ENFORCEMENT

2008-10-14 00:00:00 Staff Letter

TC3139641.1s Page 142 of 351

EDR ID Numbe

MAP FINDINGS Map ID Direction EDR ID Numbe Distance (ft.)Site Database(s) EPA ID Number

76 PRODUCTS STATION #3272 (Continued) 3834.6969471704130000658959976

Approx. Dist To Production Well (ft): 3834.696947
Source of Cleanup Funding: UNK
Preliminary Site Assessment Workplan Submitted: Not reported
Preliminary Site Assessment Began: Not reported
Preliminary Site Assessment Began: Not reported
Remediation Plan Submitted: Not reported
Not reported
Not reported Not reported Not reported Not reported Not reported Not reported Not reported Not reported Not reported Remedial Action Underway:
Post Remedial Action Monitoring Began:
Enforcement Action Date:
Historical Max MTBE Date:

Enforcement Action Date:

Not reported
Historical Max MTBE Date:
Not reported
Hist Max MTBE Conc in Groundwater:
Not reported
Hist Max MTBE Conc in Groundwater:
Not reported
Significant Interfire Remedial Action Taken:
Not reported
Not reported
Not reported
Not reported
Owner Contact:
Not reported
Owner Contact:
Not reported

TEXACO 5551 CENTURY LOS ANGELES, CA 90045 47 HIST CORTESE \$105024593

LUST:

CORTESE:
Region:
Facility County Code: CORTESE 19 LTNKA 900450534 Reg By Reg Id:

47 TEXACO SVC STA LUST 1000144849 CAD981436355 5551 W CENTURY LOS ANGELES, CA 90045

MAP FINDINGS

STATE
T0603701069
33.9455593
-118.3771472
LUST Cleanup Site
Completed - Case Closed
1996-09-20 00:00:00
LOS ANGELES, CITY OF
EL Region: Global Id: Latitude: Longitude: Case Type: Status: Status Date: Lead Agency: Case Worker: Local Agency: RB Case Number: LOC Case Numbe LOS ANGELES, CITY OF 900450534 Not reported

TC3139641.1s Page 144 of 351

EDR ID Number

EPA ID Number

1000144849

MAP FINDINGS

Map ID Direction EDR ID Number EPA ID Number

1950-01-01 00:00:00 Leak Reported

76 PRODUCTS STATION #3272 (Continued) S102439910

Global Id: Action Type: Date: Action: T0603701061 ENFORCEMENT 2009-06-15 00:00:00 Staff Letter

Global Id: Action Type: Date: Action: T0603701061 RESPONSE 2009-04-15 00:00:00 Monitoring Report - Quarterly Global Id-T0603701061

Action Type: Date: Action: RESPONSE 2008-12-01 00:00:00 Request for Closure Global Id: Action Type: Date: Action: T0603701061 REMEDIATION 1950-01-01 00:00:00 Excavate and Dispose T0603701061

Action Type ENFORCEMENT Date: Action: 2009-11-12 00:00:00 Closure/No Further Action Lette

LUST REG 4:

UST REG 4:
Region:

4 Regional Board:

4 Regional Board:

4 Segional Board:

5 Statis.

5 Statis.

5 Statis.

5 Substance:

5 Hydrocathon

6 Vice Incoal Clase No.

6 Vice Incoal Clase No.

6 Vice Incoal Clase No.

7 Segional Substance:

7 Substance:

7 Hydrocathon

7 Hydroca To Los Angeles 900450389 Case Closed Hydrocarbons Not reported Not reported Soil it the Site: T0603701061 Not reported UNK 19050 AVIATION BLVD Not reported 6/12/1994

Not reported 6/12/1994

1/12/1999 1/12/1999

OM Not reported
UNK
UNK
OLD CASE #951102-09
Not reported
Not reported

Map ID Direction

TEXACO SVC STA (Continued) File Location: Not reported
Potential Media Affect: Soil
Potential Contaminants of Concern: Waste Oil / Motor / Hydraulic / Lubricating
Not reported

Click here to access the California GeoTracker records for this facility

LUST:

T0603701069
Regional Board Caseworker
YUE RONG
LOS ANGELES RWOCB (REGION 4)
320 W. 41h ST., SUITE 200
Los Angeles
yrong@waterboards.ca.gov
Not reported Global Id: Contact Type: Contact Name: Organization Name: Address:

City: Email: Phone Number Global Id:

T0603701069 Local Agency Caseworker ELOY LUNA LOS ANGELES, CITY OF Global Id: Contact Type: Contact Name: Organization Name: Address: City: Email: Phone Number: LOS ANGELES, CITY OF 200 North Main Street, Suite 1780 LOS ANGELES eloy.luna@lacity.org Not reported

LUST: Global Id: Action Type Date: Action:

T0603701069 Other 1950-01-01 00:00:00 Leak Stopped Global Id: Action Type: Date: Action: T0603701069 Other 1950-01-01 00:00:00 Leak Discovery

T0603701069 Other 1950-01-01 00:00:00 Global Id: Action Type: Date: Action: Leak Reported

LUST REG 4:

Region: Regional Board: County: facid: Status: 4 04 Los Angeles 900450534 Case Closed Waste Oil Not reported Not reported Soil Status:
Substance:
Substance Quantity:
Local Case No:
Case Type:
Abatement Method U
Global ID:
W Global ID:
Staff:

sed at the Site: T0603701069 Not reported UNK

Not reported

TC3139641.1s Page 145 of 351

TC3139641.1s Page 143 of 351

MAP FINDINGS Map ID EDR ID Numbe

Distance (ft.)Site Database(s) EPA ID Number

> Local Agency: Cross Street: 19050 AVIATION Enforcement Type: Not reporte
> Date Leak Discovered: 7/7/1988
> Date Leak First Reported:
> Date Leak Record Entered: 9/11/1988 Not reported 7/7/1988 7/8/1988

i: 9/20/1996
Tank Closure
Not reported
Overfill
Piping
OLD CASENO WAS 091688-17

TEXACO SVC STA (Continued)

Operator: OLD ČASENO WAS 0
Water System: Not reported
Well Name: Not reported
Approx. Dist To Production Well (Pil):
Source of Cleanup Funding:
Preliminary Site Assessment Workplan Submitted:
Preliminary Site Assessment Began:
Pollution Characterization Began:
Remediation Plan Submitted:
Remedial Action Underway:
Post Remedial Action Underway:
Post Remedial Action Date:
Enforcement Action Date: 3558.1859425020449047595917267
Piping
Ivaliance
Not reported
Not reported
Not reported
Sylfs/1888
Not reported
Not reported Post Remedial Action Monitoring Began: Enforcement Action Date: Historical Max MTBE Date: Historical Max MTBE Date: Hist Max MTBE Cone in Solit. Significant Interim Remedial Action Taken: Significant Interim Remedial Action Taken: Soli Qualifier: Not reported Owner Contact: Not reported Owner Contact:

Not reported
Not reported
Not reported
Not reported
TEXACO USA
SAME AS ABOVE
LUST
33.9455593 / -1
PEJ
Not reported Responsible Party: RP Address: Program: Lat/Long: Local Agency Staff: Beneficial Use: Priority: Cleanup Fund Id: Suspended: Not reported Not reported Not reported Not reported

Assigned Name: Summary: Not reported WHILE REMOVING OLD TANK TO REPLACE WITH NEW TANK CONTAMINATION WAS OBSERVED TEXACO WILL REMEDIATE.

ARCO #0003 5201 CENTURY BLVD W WESTCHESTER, CA 90045 LUST \$102424129 N/A

LUST: STATE T0603701053 33.9454755 -118.370067 LUST Cleanup Site Open - Site Assessment Region: Global Id: Latitude: Longitude: Case Type: Status:

TC3139641.1s Page 146 of 351

MAP FINDINGS Map ID EDR ID Numbe Database(s) EPA ID Number

> ARCO #0003 (Continued) S102424129

Global Id: Action Type: Date: Action: T0603701053 ENFORCEMENT 2006-05-18 00:00:00 Staff Letter T0603701053 Global Id: RESPONSE 2005-01-15 00:00:00 Monitoring Report - Quarterly Action Type Date: Action:

Global Id: Action Type: Date: Action:

T0603701053 ENFORCEMENT 2002-04-02 00:00:00 Site Visit / Inspection / Sampling Global Id: Action Type Date: Action:

ENFORCEMENT 2003-01-16 00:00:00 Staff Letter Action Type: Date: Action: T0603701053 RESPONSE 2009-01-15 00:00:00 Monitoring Report - Quarterly Global Id: Action Type Date: Action:

Global Id: Action Type Date: Action: T0603701053 RESPONSE 2007-07-15 00:00:00 Monitoring Report - Quarterly

Global Id: Action Type Date: Action: T0603701053 RESPONSE 2009-07-15 00:00:00 Monitoring Report - Semi-Annually

Action T Date: Action: 2009-04-15 00:00:00 Monitoring Report - Quarterly

Global Id: Action Type: Date: Action: T0603701053 Other 1950-01-01 00:00:00 Leak Discovery T0603701053 RESPONSE 2005-10-15 00:00:00 Monitoring Report - Quarterly Date: Action:

Global Id: Action Type: T0603701053 ENFORCEMENT

TC3139641.1s Page 148 of 351

S102424129

MAP FINDINGS

Map ID Direction EDR ID Number EPA ID Number

ARCO #0003 (Continued) S102424129

Status Date:
Lead Agency:
Case Worker:
Local Agency:
RB Case Number:
LOC Case Number:
File Location: 2003-01-16 00:00:00 LOS ANGELES RWQCB (REGION 4) MSH LOS ANGELES, CITY OF LOS ANGELES, CITY OF 900450307 Not reported Regional Board Aquifer used for drinking water supply Gasoline Not reported Potential Media Affect:
Potential Contaminants of Concern:
Site History:

Click here to access the California GeoTracker records for this facility

LUST:
Global Id:
Contact Type:
Contact Name:
Organization Name:
Address: T0603701053 Local Agency Caseworker ELOY LUNA LOS ANGELES, CITY OF 200 North Main Street, Suite 1780 LOS ANGELES LOS ANGELES LOS ANGELES loy, Juna @ Jacity.org City: Email: Phone Number:

Global Id: Contact Type: Contact Name: Organization Name Address: T0603701053 Regional Board Caseworker CHANDRA CANSLER LOS ANGELES RWQCB (REGION 4) Not reported
R4 UNKNOWN

Not reported Phone Number

LUST: Global Id: Action Type: Date: Action: T0603701053 ENFORCEMENT 2006-05-09 00:00:00 Site Visit / Inspection / Sampling

Global Id T0603701053 RESPONSE Action Type Date: Action: 2007-10-15 00:00:00 Monitoring Report - Quarterly

Global Id: T0603701053 Action Type: Date: Action: RESPONSE 2008-10-15 00:00:00 Monitoring Report - Quarterly

Action Type: Date: Action: 2008-07-15 00:00:00 Monitoring Report - Quarterly T0603701053

Global Id: Action Type: Date: Action: RESPONSE 2004-10-15 00:00:00 Monitoring Report - Quarterly MAP FINDINGS

Map ID Direction EDR ID Number EPA ID Number

ARCO #0003 (Continued)

2004-10-22 00:00:00 Site Visit / Inspection / Sampling Date: Action:

Global Id: T0603701053 Action Type: Date: Action: RESPONSE 2005-07-15 00:00:00 Monitoring Report - Quarterly

T0603701053 RESPONSE 2009-10-15 00:00:00 Monitoring Report - Semi-Annually Action Type Date: Action:

T0603701053 RESPONSE 2011-01-15 00:00:00 Monitoring Report - Semi-Annually Global Id: Action Type Date: Action:

T0603701053 RESPONSE 2006-04-19 00:00:00 Request for Closure Global Id: Action Type Date: Action:

T0603701053 RESPONSE 2006-07-15 00:00:00 Global Id: Action Type: Date: Action: Monitoring Report - Quarterly

Global Id: T0603701053 RESPONSE 2006-04-15 00:00:00 Monitoring Report - Quarterly Action Type Date: Action:

Global Id: Action Type: Date: Action: T0603701053 ENFORCEMENT 1998-03-02 00:00:00 Staff Letter

Global Id T0603701053 RESPONSE 2011-04-15 00:00:00 Monitoring Report - Quarterly Date: Action:

Global Id: T0603701053 Action Type: Date: Action: RESPONSE 2010-07-15 00:00:00 Monitoring Report - Semi-Annually

T0603701053 RESPONSE 2002-10-15 00:00:00 Monitoring Report - Quarterly Global Id:

T0603701053 RESPONSE 2007-01-15 00:00:00 Monitoring Report - Quarterly Global Id: Action Type Date:

ARCO #0003 (Continued) T0603701053

Global Id: Action Type: 1950-01-01 00:00:00 Leak Reported Date: Action: T0603701053 Global Id Action Type: Date: Action: RESPONSE 2007-04-15 00:00:00 Monitoring Report - Quarterly

Global Id: Action Type: Date: Action: T0603701053 RESPONSE 2006-10-15 00:00:00 Monitoring Report - C T0603701053

Action Type: Date: Action: Action Type: Date: Action: RESPONSE 2006-01-15 00:00:00 Monitoring Report - Quarterly

Global Id: Action Type Date: Action: T0603701053 RESPONSE 2002-07-15 00:00:00 Monitoring Report - Quarterly

Global Id: Action Type: Date: Action: T0603701053 RESPONSE 2004-01-15 00:00:00 Monitoring Report - Quarterly T0603701053

Global Id: Action Type: Date: Action: RESPONSE 2004-04-15 00:00:00 Monitoring Report - Quarterly Global Id: Action Type: Date: Action: 2008-04-15 00:00:00

Monitoring Report - Quarterly Global Id: Action Type: T0603701053 RESPONSE Date: Action: 2008-01-15 00:00:00 Monitoring Report - Quarterly

T0603701053 RESPONSE 2004-07-15 00:00:00 Monitoring Report - Quarterly Date: Action:

T0603701053 RESPONSE Action Type

TC3139641.1s Page 150 of 351

MAP FINDINGS Map ID EDR ID Numbe Distance (ft.)Site Database(s) EPA ID Number

ARCO #0003 (Continued) S102424129

Operator: Not reported
Water System: Not reported
Wall Name: Not reported
Approx. Dist To Production Well (ft):
Source of Cleanup Funding:
Preliminary Site Assessment Workplan Submit 1943.2854980568464566456768898 UNK 4/2/1990

3/4/1992 1/16/2003 Not reported Not reported NOT reporte 4/2/1990 3/2/1998 12/11/2003 1500

Not reported

Source of Cleanup Funding:
Preliminary Site Assessment Began:
Preliminary Site Assessment Began:
Preliminary Site Assessment Began:
Remediation Plan Submitted:
Remedial Action Underway:
Post Remedial Action Monitoring Began:
Enforcement Action Date:
Historical Max MTBE Date:
Historical Max MTBE Date:
Historical Max MTBE Date:
Historical Max MTBE Date:
Hist Max MTBE Cone in Groundwater:
Hist Max MTBE Cone in Soil:
Significant Interim Remedial Action Taken:
GW Qualifier:
Owner Contact:
Not reported
Organization:
Owner Contact:
Not reported
Organization:
Not reported
Organization:
Owner Contact:
Not reported
Contact:
Not reported
Action Size
Lust Long:
Lu lad Action Taken: Not reported

Not reported
Not reported
Not reported
Not reported
TONY BROWN
4 CENTERPOINTE DR.
LUST
33.3494755 /- 1
PEJ
Not reported
2A4
Not reported
Not reported
Not reported
Not reported
Ont reported
Not reported

BP WEST COAST PRODUCTS LLC 0003 5201 CENTURY BLVD LOS ANGELES, CA 90045 48 HIST CORTESE \$103663398 N/A

CORTESE:

CORTESE 19 LTNKA 900450307 Region: Facility County Code: Reg By: Reg Id:

HIST CORTESE \$101583680 LUST N/A SLIC 49 **DELTA AIRLINES** 6150 CENTURY LOS ANGELES, CA

CORTESE: Region: Facility County Code: Reg By: Reg Id: CORTESE

LUST REG 4: Region: Regional Board:

TC3139641.1s Page 152 of 351

MAP FINDINGS Map ID Direction EDR ID Number Database(s) EPA ID Number

ARCO #0003 (Continued) S102424129

2003-01-14 00:00:00 Soil and Water Investigation Report Date: Action:

Action Type: Date: Action: RESPONSE 2003-01-15 00:00:00 Monitoring Report - Quarterly

Global Id: Action Type: Date: Action: RESPONSE 2003-07-15 00:00:00 Monitoring Report - Quarterly

T0603701053 RESPONSE 2005-04-15 00:00:00 Monitoring Report - Quarterly Global Id: Action Type: Date: Action: T0603701053 RESPONSE 2003-04-15 00:00:00 Monitoring Report - Quarterly Global Id: Action Type Date: Action:

T0603701053 RESPONSE 2003-10-15 00:00:00

Global Id: Action Type: Date: Action: Monitoring Report - Quarterly

4
04
Los Angeles
900450307
Pollution Characterization
Gasoline
Not reported
Not reported
Groundwater
~ Site: V
~1053 Region: Regional Board: County: facid: 4/2/1990

LUST REG 4:

Local Agency: 19050
Cross Street: Stell Contraction
Enforcement Type: SEL
Date Leak Discovered: SEL
Date Leak First Reported: 3/13/1992
Date Confirmation Began: Not reported
Date Leak Stopped: Not reported
Date Case Last Changed on Database:
Date the Case was Closed:

Map ID Direction

EDR ID Number EPA ID Number

S101583680

MAP FINDINGS

DELTA AIRLINES (Continued)

County: facid: Status: Substance: Los Angeles 094-44 Post remedial action monitoring Solvents facio:
Status:
Substance Quantity:
Local Case No:
Case Type:
Abstement Method Used at the Site:
Global ID:
Variable Staff:
Var

Not reported

Staff: SLC
Local Agency: 19050
Cross Street: Not reported
Enforcement Type: Not reported
Date Leak Discovered: 6/24/1993
Date Leak Retra Reported: 6/24/1993
Date Confirmation Began: Not reported
Date Leak Stopped: Not reported
Date the Case was Closed:
Date the Case was Closed: Not reported
How Leak Stopped: Not reported
Date the Case was Closed: Not reported
How Leak Stopped: Not reported

6/24/1993

5/1/1998 Not repor

How Leak Stopped: Cause of Leak: Leak Source: Operator: Not reported UNK UNK Not reported

Leak Source: UNK
Operator: Not reported
Water System: Not reported
Water System: Not reported
Water System: Not reported
Approx. Dist To Production Well (It):
Source of Cleanup Funding:
Source of Cleanup Funding:
Operator Source of Cleanup Funding:
Preliminary Site Assessment Began:
Pollution Characterization Began:
Remedial Action Underway:
Post Remedial Action Underway:
Post Remedial Action Underway:
Historical Max MTBE Date:
Historical Max MTBE Date:
Hist Max MTBE Cone in Groundwater:
Hist Max MTBE Cone in Soil:
Significant Interim Remedial Action Taken: 8108.77310569052068572809179 UNK Not reported Not reported Not reported Not reported Not reported 8/1/1995 5/1/1998 Not reported Not reported Not reported Yes

Hist Max M IBE Coro in SolfHist Max MTBE Coro in SolfHist Max MTBE Coro in SolfMaximum Maximum M

Not reported

DELTA AIR LINES, INC.
6150 W. CENTURY BLVD.,4TH FL., RM #446, LOS ANGELES 90045
SLIC

SLIC 33,9454281/-1
PEJ Not reported LOPHLOW- MINOR OR NO POTENTIAL WATER RESOURCE IMPACT Not reported Not reported Not reported Not sported Not SLIC COST RECOVERY CASE.
SLIC 0503T RECOVERY CASE.
PART OF SITE

PART OF SITE

TC3139641.1s Page 151 of 351

TC3139641.1s Page 153 of 351

44 MAP FINDINGS

Map ID EDR ID Numbe Distance (ft.)Site Database(s) EPA ID Number

DELTA AIRLINES (Continued) CLOSED-AVION BUILDING MAY 1, 1998

SLIC:
Region:
Facility Status:
Status Date:
Global Id:
Lead Agency:
Lead Agency Case Number:
Latitude:
Lenditude: STATE
Open - Verification Monitoring
1998-05-01 00:00:00
T0603700113
LOS ANGELES RWQCB (REGION 4)
Not reported Not reported 33.9454281 -118.3929136

Laittude: 33.9454281 |
Longitude: -118.3929136 |
Case Type: Cleanup Program Site
SLC
Scase Worker: SLC
Local Agency: LOS ANGELES, CITY OF
094-44 |
File Location: Not reported
Potential Media Affected: Aguiler used for drinking water supply
Potential Contaminants of Concern: Solvents
Not reported

Click here to access the California GeoTracker records for this facility

SLIC:
Region: 4
Facility Status: No further action required
SLIC: 0644A
Substance: VOCs
Staff: John Geroch

DELTA AIRLINES 6150 CENTURY BOULEVARD W LOS ANGELES, CA 49 SLIC \$106483731 N/A

STATE STATE
Completed - Case Closed
1999-09-11 00:00:00
SL184131398
LOS ANGELES RWOCB (REGION 4)
Not reported
33,945746
-118.261652
Cleanup Program Site
JG Region: Facility Status: Status Date: Global Id: Lead Agency: Lead Agency Case Number:

Latitude: Longitude: Case Type: Case Worker: Case Worker:
Local Agency:
RB Case Number:
File Location:
Potential Media Affected:
Potential Contaminants of Site History: Not reported 0644A nants of Concern

Click here to access the California GeoTracker records for this facility:

TC3139641.1s Page 154 of 351

MAP FINDINGS Map ID EDR ID Numbe Distance (ft.)Site Database(s) EPA ID Number

THRIFTY CAR RENTAL (Continued)

Global Id: Action Type: Date: Action: T0603701068 RESPONSE 2008-01-15 00:00:00 Monitoring Report - Quarterly

T0603701068 Global Id: Action Type: Date: Action: RESPONSE 2005-01-26 00:00:00 CAP/RAP - Feasibility Study Report

Global Id: Action Type: Date: Action: T0603701068 RESPONSE 2004-04-20 00:00:00 Well Installation Rep T0603701068 REMEDIATION 1950-01-01 00:00:00 Soil Vapor Extraction w/Other Global Id: Action Type Date: Action:

T0603701068 ENFORCEMENT 2003-03-10 00:00:00 Staff Letter Action Type: Date: Action: T0603701068 ENFORCEMENT 2010-05-10 00:00:00 Staff Letter Global Id: Action Type Date: Action:

Global Id: Action Type Date: Action: T0603701068 RESPONSE 2003-07-15 00:00:00 Well Installation Repo

Global Id: Action Type: Date: Action: T0603701068 RESPONSE 2007-07-15 00:00:00 Monitoring Report - Quarterly

Global Id: Action Type: Date: Action: 2005-07-15 00:00:00 Monitoring Report - Quarterly

Global Id: Action Type: Date: Action: T0603701068 RESPONSE 2005-04-15 00:00:00 Monitoring Report - Quarterly

Global Id: Action Type: Date: Action: T0603701068 RESPONSE 2009-10-15 00:00:00 Monitoring Report - Semi-Annually

Global Id: T0603701068 Other Action Type

TC3139641.1s Page 156 of 351

S101296949

MAP FINDINGS

Map ID Direction EDR ID Number Database(s) EPA ID Number

THRIFTY CAR RENTAL LUST S101296949 5440 CENTURY BLVD W WESTCHESTER, CA 90045

UST:
Region:
Global td:
Lathude:
Lathude:
Longlande:
Longlande:
Longlande:
Longlande:
Status:
Status: LUST: STATE T0603701068 33.9439562803138 -118.375620245934 -118.3/5620245934 LUST Cleanup Site Open - Remediation 2009-12-21 00:00:00 LOS ANGELES RWQCB (REGION 4) LOS ANGELES RWQCB (REGION 4) DMB LOS ANGELES, CITY OF 900450525 Not reported Regional Board Aquifer used for drinking water supply Aviation

Aviation Not reported

Click here to access the California GeoTracker records for this facility

Click field to access

LUST:
Global Id:
Contact Type:
Contact Name:
Organization Name:
Address:
City: T0603701068 Regional Board Caseworker DAVID M. BJOSTAD LOS ANGELES RWOCB (REGION 4) 320 W. 4th Street, Suite 200 Los Angeles Not reported City: Email: Phone Number:

Global Id: Contact Type: Contact Name: Organization Name Address: T0603701068
Local Agency Caseworker
ELOY LUNA
LOS ANGELES, CITY OF
200 North Main Street, Suite 1780
LOS ANGELES
LOS ANGELES
LOS ANGELES
Oby, Luna @ Lacity.org
Not reported

City: Email: Phone Number:

T0603701068 ENFORCEMENT Date: Action: 2003-04-21 00:00:00 Staff Letter Global Id: T0603701068

Action Type: Date: Action: ENFORCEMENT 2008-11-18 00:00:00 Staff Letter T0603701068 RESPONSE 2004-10-15 00:00:00 Monitoring Report - Quarterly Global Id Action Type: Date: Action:

MAP FINDINGS

Map ID Direction Distance Distance (ft.)Site EDR ID Number EPA ID Number

THRIFTY CAR RENTAL (Continued)

Date: Action: T0603701068 ENFORCEMENT 2003-10-28 00:00:00 Staff Letter Global Id: Action Type: Date: Action:

Global Id: T0603701068 RESPONSE 2010-10-15 00:00:00 Remedial Progress Report Action Type Date: Action:

Global Id: Action Type Date: Action: T0603701068 RESPONSE 2010-04-05 00:00:00 Soil and Water Investigation Workplan

T0603701068 RESPONSE 2010-07-15 00:00:00 Monitoring Report - Semi-Annually Global Id: Action Type Date: Action:

T0603701068 RESPONSE 2010-04-30 00:00:00 Well Installation Workplan Global Id: Action Type: Date: Action:

Global Id: Action Type: Date: Action: T0603701068 RESPONSE 2011-04-15 00:00:00 Monitoring Report - Semi-Annually

Global Id: Action Type: Date: Action: T0603701068 RESPONSE 2007-04-15 00:00:00 Monitoring Report - Quarterly

Global Id T0603701068 Action Type RESPONSE 2006-04-15 00:00:00 Monitoring Report - Quarterly Date: Action:

Global Id: T0603701068 Action Type: Date: Action: ENFORCEMENT 2003-10-06 00:00:00 Staff Letter

T0603701068 RESPONSE 2005-10-15 00:00:00 Monitoring Report - Quarterly Global Id: Action Type: Date: Action:

T0603701068 RESPONSE 2010-03-03 00:00:00 CAP/RAP - Feasibility Study Report Global Id: Action Type Date:

TC3139641.1s Page 155 of 351

TC3139641.1s Page 157 of 351

THRIFTY CAR RENTAL (Continued)

ation Workplan

Global Id: Action Type: T0603701068 RESPONSE 2010-07-15 00:00:00 Other Report / Document Date: Action: Global Id T0603701068 Action Type: Date: Action: RESPONSE 2006-06-06 00:00:00 CAP/RAP - Feasibility Study Report

Global Id: Action Type: Date: Action: T0603701068 RESPONSE 2010-08-30 00:00:00 Well Installation Rep T0603701068 ENFORCEMENT 2004-01-20 00:00:00 Staff Letter Action Type: Date: Action:

Action Type: Date: Action: RESPONSE 2006-04-03 00:00:00 Soil and Water Invest

Global Id: Action Type Date: Action: T0603701068 Other 1950-01-01 00:00:00 Leak Reported Global Id: Action Type: Date: Action: T0603701068 RESPONSE 2004-07-15 00:00:00 Monitoring Report - Quarterly

Global Id: Action Type: Date: Action: T0603701068 RESPONSE 2004-01-15 00:00:00 Monitoring Report - Quarterly

Global Id: Action Type: Date: Action: 2004-04-15 00:00:00 Monitoring Report - Quarterly Global Id: Action Type: T0603701068 RESPONSE

Date: Action: 2003-10-15 00:00:00 Monitoring Report - Quarterly T0603701068 RESPONSE 2003-07-15 00:00:00 Monitoring Report - Quarterly Date: Action:

T0603701068 RESPONSE Action Type

TC3139641.1s Page 158 of 351

MAP FINDINGS Map ID Direction EDR ID Numbe Distance (ft.)Site Database(s) EPA ID Number

THRIFTY CAR RENTAL (Continued)

Local Case No: Not reported Case Type: Soil Abatement Method Used at the Site: Global ID: T0603701068 W Global ID: Not reported Staff: WXT Not reported Staff: Local Agency: Cross Street: Enforcement Type: Date Leak Discovered: 19050 AVIATION BLVD DLSEL 5/25/1993

5/26/1993

6/7/1993

2962.8503839746474839042005749

2962.850383 UNK Not reported 5/26/1993 5/10/2002 Not reported Preliminary user or Preliminary one or Pollution Characterization Began: Remediation Plan Submitted: Remedial Action Underway: Post Remedial Action Monitoring Began: Enforcement Action Date: Historical Max MTBE Date: Historical Max MTBE Date: Hist Max MTBE Cone in Groundwater: Hist Max MTBE Cone in Soil: Significant Interim Remedial Action Taken: GW Qualifier: Not reported Organization: Not reported Organization: Not reported Organization: Not reported

Soil Qualifier: Organization: Owner Contact: Responsible Party: RP Address: Program: Not reported MR. GREGG GERVAIS 5440 W. CENTRAL BLVD. LUST

LUST
33.9454534 / -1
PEJ
Not reported
Not reported Program: Lat/Long: Local Agency Staff: Beneficial Use: Priority: Cleanup Fund Id: Suspended: Assigned Name: Summary:

TC3139641.1s Page 160 of 351

HIST CORTESE \$105024592

MAP FINDINGS

Map ID Direction EDR ID Number Database(s) EPA ID Number

THRIFTY CAR RENTAL (Continued) S101296949

Date: Action: T0603701068 ENFORCEMENT 2009-06-15 00:00:00 Staff Letter Action Type: Date: Action: Global Id: Action Type: Date: Action: T0603701068 RESPONSE 2006-07-15 00:00:00 Monitoring Report - Quarterly

T0603701068 ENFORCEMENT 2010-03-22 00:00:00 Staff Letter Global Id: Action Type: Date: Action:

T0603701068 RESPONSE 2008-10-15 00:00:00 Monitoring Report - Quarterly Global Id: Action Type Date: Action:

T0603701068 RESPONSE 2007-01-15 00:00:00 Global Id: Action Type: Date: Action: Monitoring Report - Quarterly Global Id: Action Type: Date: Action: T0603701068

RESPONSE 2006-10-15 00:00:00 Monitoring Report - Quarterly Global Id: Action Type: Date: Action: T0603701068 RESPONSE

2003-04-11 00:00:00 Other Report / Docum Global Id T0603701068 RESPONSE Action Type

2003-12-01 00:00:00 Soil and Water Investi Date: Action: Global Id: T0603701068

Action Type: Date: Action: RESPONSE 2003-12-01 00:00:00 Soil and Water Investigation Workplar

Region: Regional Board: County: facid: Status: Substance: Substance Quantity:

Not reported

MAP FINDINGS Map ID Direction

EDR ID Number Database(s) EPA ID Number

THRIFTY CAR RENTAL 5440 CENTURY LOS ANGELES, CA 90045

CORTESE: CORTESE Region: Facility County Code: Reg By: Reg Id: 19 LTNKA 900450525

51 FAA LAX CONTROL TOWER LUST S102429637

1 WORLD WAY WESTCHESTER, CA 90045

LUST: Region: Global Id: STATE
T0603701050
33.944248
-118.4001617
LUST Cleanup Site
Completed - Case Closed
1996-06-26 00:00:00
LOS ANGELES RWQCB (REGION 4)
YR Global Id: Latitude: Longitude: Case Type: Status: Status Date: Lead Agency: Case Worker: Local Agency: RB Case Numb

YR LOS ANGELES, CITY OF onn450270 RB Case Number: LOC Case Number: File Location: Potential Media Affect: Potential Contaminants of Concern: Not reported Not reported Not reported Site History

Click here to access the California GeoTracker records for this facility:

Click field to access

LUST:
Global Id:
Contact Type:
Contact Name:
Organization Name:
Address:
City: T0603701050 Regional Board Caseworker YUE RONG LOS ANGELES RWQCB (REGION 4) 320 W. 4TH ST., SUITE 200 Los Angeles

Address: City: Email: Phone Number yrong@waterboards.ca.gov Not reported Global Id: T0603701050 T0603701050 Local Agency Caseworker ELOY LUNA LOS ANGELES, CITY OF 200 North Main Street, Suite 1780 LOS ANGELES eloy.Luna@lacity.org Not reported Contact Type: Contact Name: Organization Name: Address:

LUST:

Global Id: Action Type Date: Action: T0603701050 Other 1950-01-01 00:00:00 Leak Reported

FAA LAX CONTROL TOWER (Continued)

Not reported

10341.950216908443267151511886

LUST REG 4: Region: Regional Board: County: facid: Status: 4 04 Los Angeles 900450270 Case Closed Status:
Substance:
Substance Quantity:
Local Case No:
Case Type:
Abatement Method Used at
Global ID:
W Global ID:
Staff:
Local Agency:
Cross Street: Soil
the Site:
T0603701050
Not reported
UNK
19050
Not reported
Not reported
Not reported
Not reported

Cross Street: Not reporte
Enforcement Type: Not reporte
Date Leak Discovered: Not reporte
Date Leak First Reported:
Date Leak Record Entered: 5/30/1996

And Entered: S2011996
Anterpon
Not repone
Anterior Began: Not reported
As Stopped: Not reported
How Leak Blacovered: Not reported
How Leak Blacovered: Not reported
How Leak Stopped: Not reported
Approx. Dist To Production Well (1):

Operator: FAA
Water System: Not reported
Well Name: Not reported
Approx. Dist To Production Well (1):

Source of Cleanup Funding: Pipin
Preliminary Site Assessment Began: Not rep
Pullution Characterization Began: Not rep
Pullution Characterization Began: Not rep
Remedial Action Underway:
Post Remedial Action Monitoring Began: Not reporte
Enforcement Action Date: Not reported
Hist Max MTBE Conc in Groundwater: Not reported
Hist Max MTBE Conc in Soil: Not reported
Significant Interfire Remedial Action Taken: Not reported
Not reported
Owner Contact: Not reported

TC3139641.1s Page 162 of 351

S102429637

MAP FINDINGS Map ID Direction EDR ID Numbe Distance (ft.)Site Database(s) EPA ID Number

LAX AIR TRAFFIC CONTROL TOWER (Continued) Admin Agency: Amount: Los Angeles City Fire Department Not reported

Amount: Contained: Site Type: E Date: Substance: Yes Airport Not repo Diesel Quantity Released: BBLS: Cups: CUFT:

CUFT:
Gallons:
Grams:
Pounds:
Liters:
Ounces:
Pints:
Quarts:
Sheen:
Tons:
Unknown:
Evacuations:
Number of Injuries:
Number of Fatalities:
Description:

Une Central Plant at LAX airport received an alarm from an underground pipeline indicating a release. The fuel went to the secondary containment area but that was not secure allowing the fuel to leak to the soil. An airport contractor is on scene determining cleanup and extent of soil contamination.

51 1 WORLD WAY ERNS 2010929275

LOS ANGELES, CA 90045 Click this hyperlink while viewing on your computer to access additional ERNS detail in the EDR Site Report.

FAA LAX CONTROL TOWER HIST CORTESE \$100851406 CHMIRS

1 WORLD LOS ANGELES, CA 90045

51

CORTESE: CORTESE

19 LTNKA 900450270

CHMIRS:
OES Incident Number
OES notification:
OES Date:
OES Time: '10-0532 1/21/2010 1:23:00 PM Not reported Not reported Not reported Not reported

TC3139641.1s Page 164 of 351

S100851406

U001561860

MAP FINDINGS

Map ID Direction EDR ID Number Database(s) EPA ID Number

FAA LAX CONTROL TOWER (Continued)

Not reported SITE RETREIVED FROM EH'S OFFICE HEAP(S) DURING ORGANIZATION

LAX AIR TRAFFIC CONTROL TOWER 1 WORLD WAY CHMIRS U001561860 N/A

LOS ANGELES, CA 90045

OS ANGELES, CA 90045
CHMIRS:
OES indignation:
OES Dation
OES Time:
Incident Date:
Date Completed:
Property Use:
Agency Icident Number:
Time Notified:
Surrounding Area:
Entrouching Area:
Entrou S ANGELES, CA 90045

HAIRIES.

OES incident Number:

Not reported

Not reported Not reported Not reported Not reported Not reported Not reported Not reported Not reported Company Name: Reporting Officer Name/ID: Report Date:

Report Date:
Comments:
Facility Telephone:
Waterway Involved:
Waterway:
Spill Site:
Cleanup By:
Containment:
What Happened:
Type:
Measure:
Other:
Date/Time:
Year:
Agency:
Incident Date: Not reported Not reported No reported No reported Not reported Contractor Not reported Not reported Not reported LA City Fire 10/27/199812:00:00 AM MAP FINDINGS

Map ID Direction Distance Distance (ft.)Site EDR ID Number EPA ID Number

FAA LAX CONTROL TOWER (Continued)

A LAX CONTROL TOWER (Continued)

Property Use:
Agency I Alwaher:
Agency I Alwaher:
Not reported
Agency I Completed:
Not reported
Time Completed:
Not reported

Not reported Not reported Not reported Not reported Not reported Not reported Not reported Not reported Not reported Not reported Company Name:
Reporting Officer Name/ID:
Report Date:
Comments:
Facility Telephone: Facility Telephone: Waterway Involved: Waterway: Spill Site: Cleanup By: Containment: What Happened: Not reported Yes Storm Drain Airport Responsible Party Not reported Not reported Gal(s) Not reported 1530 Type: Measure: 1530 2010 NRC 1/21/2010 Date/Time:

Year: Agency: Incident Date: Admin Agency: Amount: Contained: Site Type: E Date: Not reported
Yes
Storm Drain

Storm Drain Not reported Jet Fuel Not reported Cups: CUFT:

TC3139641.1s Page 163 of 351

TC3139641.1s Page 165 of 351

FAA LAX CONTROL TOWER (Continued)

Liters: Ounces: Not reported Not reported Ounces:
Pints:
Quarts:
Sheen:
Tons:
Unknown:
Evacuations:
Number of Injuries:
Number of Fatalities: Not reported Not reported

PER NRC REPORT: "CALLER STATED THAT THERE WAS A RELEASE OF AN UNKNOWN AMOUNT OF JET-A FUEL INTO A STORM DRAIN WHICH LEADS TO THE DOMINGUEZ CHANNEL. THE CAUSE IS UNKNOWN. REMEDIAL ACTIONS: ABSORBENTS APPLIED." Description:

TERMINAL #1 LAX 100 WORLD WY WESTCHESTER, CA 90045 LUST:

JUST:

Region:

STATE

TO60370107

Salatilude:

118.4001611

Case Type:

LUST Cleanue

LUST Cleanue

Status:

Open - Site A

Status:

Copen - Site A

Status:

Copen - Site A

Status:

Open - Site A

Status:

Not reported

Not reported

Potential Media Affect:

Potential Cortaminaris of Concern:

Site History:

Not reported

Not reported

Not reported

Status:

Sta STATE T0603701075 33.944248 -118.4001617 -118.4001617 LUST Cleanup Site Open - Site Assessment 2002-12-03 00:00:00 LOS ANGELES, CITY OF PK LOS ANGELES, CITY OF 900450598 Not reported Not reported

Click here to access the California GeoTracker records for this facility:

LUST: Global Id: Contact Type: Contact Name

T0603701075 Renional Board Caseworker

T0603701075
Regional Board Caseworker
YUE RONG
LOS ANGELES RWQCB (REGION 4)
320 W. 4TH ST., SUITE 200
Los Angeles
yrong@waterboards.ca.gov
Not reported Organization Name: Address: City: Email: Phone Number:

Global Id: T0603701075 Local Agency Case PATRICK KILLIAN PATRICK KILLIAN
LOS ANGELES, CITY OF
221 N FIGUREOA ST STE 1500
LOS ANGELES
Not reported Organization Name Address:

City: Email: Phone Number: 2134826527

TC3139641.1s Page 166 of 351

MAP FINDINGS Map ID EDR ID Numbe Distance (ft.)Site Database(s) EPA ID Number

TERMINAL #1 LAX (Continued)

52

Not reported Not reported Not reported Not reported Not reported Enforcement Action Date: Historical Max MTBE Date:

Histoncal Max MI BE Date:
Hist Max MTBE Conc in Groundwater:
Hist Max MTBE Conc in Soil:
Significant Interim Remedial Action Taken.
GW Qualifier: Not reported.
Organization: Not reported.
Overer Contact: Not reported.
Responsible Party: U.S., AR. U.S. AIR
SAME AS SITE
LUST
33.944248 / -1
PEJ
Not reported
Not reported RP Address: Program: Lat/Long: Local Agency Staff: Beneficial Use: Priority: Cleanup Fund Id: Suspended: Assigned Name: Summary:

LOS ANGELES MUNICIPAL AIRPORT 1 WORLD WAY LOS ANGELES, CA 90045

Cortese S104891042 LUST N/A

CORTESE 80000841
MILITARY EVALUATION ACTIVE 1/19/2010
Not reported 33,941 666666667 - 118,375
Not reported Not repo Cortese:
Region:
Envirostor Id:
Site/Facility Type
Cleanup Status:
Status Date:
Site Code:
Latitude:
Longitude:
EPA Id:
Owner: EPA Id:
Owner:
Enf Type:
Effective Date:
Order No:
Region:
WDID:
Swat R:
Waste Discharger System Num:
Solid Waste Id Num:

Waste Management Unit Name: Agency Name:

LUST REG 4: UST REG 4.
Region:
Regional Board:
County:
facid:
Status:
Substance:
Substance Qua

04 Los Angeles 900450098 Remedial action (cleanup) Underway

Hydrocarbons Not reported Not reported

TC3139641.1s Page 168 of 351

S104891042

MAP FINDINGS

Map ID Direction EDR ID Number EPA ID Number

> TERMINAL #1 LAX (Continued) S106517233

LUST: Global Id: Action Type: T0603701075 Other 1950-01-01 00:00:00 Leak Stopped Date: Action: Global Id: T0603701075 Action Type: Date: Action: Other 1950-01-01 00:00:00 Leak Discovery Global Id: T0603701075 Action Type: Date: Action: Other 1950-01-01 00:00:00 Leak Reported

Region: Regional Board: County: facid: Status: Substance: Substance Quantity:

Substance Quantity: Not reported Case Type: Soil Abstance The Site: Global ID: T063376107 W Global ID: Not reported Staff: UNK Local Agency: 19950 Cross Street: SEPULVED: Not reported Staff: UNK Local Agency: 19950 Cross Street: SEPULVED: Not reported Staff: 19950 Cross Street: SEPULVED: Not reported Date Lask Discovered: 11/6/1990 Date Lask Record Entered: 10/26/1991 Date Confirmation Began: Not reported Date Lask Stopped: 11/6/1990 Date Case Lask Stopped: 11/6/1990 Date Case

Date Leak Stopped: 11/6/1990
Date Case Last Changed on Database:
Date the Case was Closed:
How Leak Discovered: OM
How Leak Stopped: Not reporte 10/28/1991

i: Not reports
OM
Not reported
Other Cause
Piping
OLD CASENO WAS 102891-02
Not reported Cause of Leak: Leak Source: Operator: Water System:

Well Name: Not reported Approx. Dist To Production Well (ft): Source of Cleanup Funding: Preliminary Site Assessment Workplan St Preliminary Site Assessment Began: 10341.950216908443267151511886

Piping : 11/6/1990 Not reported Not reported Not reported Not reported Not reported Preliminary Site Assessment Began: Pollution Characterization Began: Remediation Plan Submitted: Remedial Action Underway: Post Remedial Action Monitoring Began:

MAP FINDINGS

Map ID Direction EDR ID Number EPA ID Number

LOS ANGELES MUNICIPAL AIRPORT (Continued)

S ANGELES MUNICIPAL AIRPORT (Contir Case Type: Groundwater Abatement Method Used at the Site: Global ID: T0603701035 W Global ID: Not reported Staff: SLC Local Agency: 19000 Cross Street: Not reported Enforcement Type: Not reported Date Leak Firs Recorted: Not reported Not reported

Local Agency: 19000

Cross Streat: Valve Not Reported

Cross Streat: Not Reported

Cross Streat: Not Reported

Date Lask Discovered: Soft Reported

Date Lask Discovered: 1901988

Date Confirmation Began: Not reported

Date Cask Record Entered: 3/10/1988

Date Chee Cask Stopped: Not reported

Date Case Last Changed on Database:

Date the Case was Closed:

How Leak Stopped: Not reported

How Leak Stopped: Not reported

How Leak Stopped: Not reported

Well Name: Not reported

Operator: Not reported

Water System: Not reported

Well Name: Not r

8169.347253161363421457257064
Not reported
Not reported
Not reported
Not reported
Not reported
3718/1988
Not reported
171/1965
1
1
1
1 Well Name: Not reported Approx. Dist To Production Well (ft): Source of Cleanup Funding: Preliminary Site Assessment Workplan Su Preliminary Site Assessment Began:

Preliminary Site Assessment Began:
Pollution Characterization Began:
Remediation Plan Submitted:
Remedial Action Underway:
Post Remedial Action Monitoring Began:
Enforcement Action Date:
Historical Max MTBE Date:
Historical Max MTBE Date:
Historical Max MTBE Cone in Soil:
Significant Interim Remedial Action Taken:
GW Qualifier:
Soil Qualifier:
Not reported
Organization:
Owner Contact:
Not reported
Responsible Party:
BLANK RP
BLANK RP
BLANK RP
BLANK RP
BLANK RP
BLANK RP
BA ddress:
Not reported

Responsible Party: RP Address: Program: Lat/Long: Local Agency Staff: Beneficial Use: Priority: Cleanup Fund Id: Suspended: Assigned Name: Summary: Not reported SLIC 33.9598568 / -1 Not reported

Not reported
Not reported
LOP/HIGH - KNOWN HEALTH/SAFETY/ENVIRONMENTAL IMPACT
Not reported
Not reported

Not reported
Not reported
THIS IS PART OF THE LAX BULK FUEL STORAGE FACILITY.

SAME SITE
REFER TO SLIC #303A-LAXFUEL-BFSF

STATE Open - Remediation 1998-02-13 00:00:00 T0603701035

TC3139641.1s Page 167 of 351

TC3139641.1s Page 169 of 351

MAP FINDINGS Map ID

EDR ID Numbe Distance (ft.)Site Database(s) EPA ID Number

LOS ANGELES MUNICIPAL AIRPORT (Continued)

Lead Agency: Lead Agency Case Number: LOS ANGELES RWQCB (REGION 4) Not reported 33.9598568 -118.3924138 Cleanup Program Site SLC Latitude: Longitude: Case Type: Case Worker: Case Worker: SLC
LOSA NOSELES COUNTY
RB Case Number: 900450098
File Location: Not reported
Potential Media Affected: Aquifer used for drinking water supply
Potential Contaminants of Concern: Other Solvent or Non-Petroleum Hydrocarbon
Not reported

Click here to access the California GeoTracker records for this facility

ENVIROSTOR:

Military Evaluation FUDS 640 NO SMBRP SMBRP Site Type: Site Type Detailed: Acres: NPL: NPL:
Regulatory Agencies:
Lead Agency:
Program Manager:
Supervisor:
Division Branch:
Facility ID:
Site Code:
Assembly:
Sanath: SMBRP OMORUYI PATRICK Shelia Lowe Cleanup Cypress 80000841 Not reported 53

Senate: Special Program: Status: Status Date: Restricted Use: 28 Not reported Active 2010-01-19 00:00:00 NO NO NONE SPECIFIED DERA 33 941666666666698 -118.375 NONE SPECIFIED FIRING RANGE - SMALL ARMS ETC... 3200-NO, 30011-NO Restricted Use:
Site Mgmt. Req.:
Funding:
Latitude:
Longitude:
APN:
Past Use:
Potential COC:
Confirmed COC:
Potential Description:
Alias Name:

SOIL Potential Des Alias Name: Alias Type: Alias Name: Alias Type: Alias Name: Alias Type: IL CA99799F549000 Federal Facility ID J09CA7139 INPR 80000841 Envirostor ID Number

Alias Type:

Completed Info:
Completed Area Name:
Completed Sub Area Name:
Completed Document Type:
Completed Date:
Comments: PROJECT WIDE Not reported Inventory Project Report (INPR) 1999-03-30 00:00:00 Not reported

Future Area Name: Not reported

TC3139641.1s Page 170 of 351

S104891042

MAP FINDINGS Map ID EDR ID Numbe Database(s) EPA ID Number

LAFD - FIRE STATION 95 (Continued) S109117656

Address: City: Email: Phone Number 320 W. 4TH ST., SUITE 200 Los Angeles yrong@waterboards.ca.gov Not reported

LUST: Global ld: Action Type: Date: Action: T0603794280

Other 1950-01-01 00:00:00 Leak Reported T0603794280 Other 1950-01-01 00:00:00 Leak Discovery

LAX TERMINAL 2 HIST CORTESE \$101297376 LUST N/A 54 200 WORLD WY WESTCHESTER, CA 90045

CORTESE: Region: Facility County Code: Reg By: Reg Id: CORTESE

STATE
T0603701076
33.944248
-118.4001617
LUST Cleanup Site
Completed - Case Closed
2008-11-03 00:00:00
LOS ANGELES, CITY OF
BC Lead Agency: Case Worker: Local Agency: RB Case Number: LOC Case Number: LOS ANGELES, CITY OF BC LOS ANGELES, CITY OF 900450807 Not reported Not reported Other Groundwater (uses Aviation Not reported

File Location:
Potential Media Affect:
Potential Contaminants of ConSite History: ter (uses other than drinking water)

Click here to access the California GeoTracker records for this facility:

Click here to access
LUST:
Global Id:
Contact Type:
Contact Name:
Organization Name:
Address:
City:
Email:
Phone Number: T0603701076 Regional Board Caseworker YUE RONG LOS ANGELES RWQCB (REGION 4) 320 W. 4TH ST., SUITE 200 Los Angeles yrong@waterboards.ca.gov Not reported

TC3139641.1s Page 172 of 351

MAP FINDINGS

Map ID Direction EDR ID Number Database(s) EPA ID Number

LOS ANGELES MUNICIPAL AIRPORT (Continued)

Future Sub Area Name:
Future Document Type:
Future Due Date:
Schedule Area Name:
Schedule Sub Area Name:
Schedule Document Type:
Schedule Due Date:
Schedule Revised Date: Not reported Not reported

5700 W. CENTURY BLVD. 5700 W. CENTURY BLVD. LOS ANGELES, CA 90009 53 ERNS 90175756

Click this hyperlink while viewing on your computer to access additional ERNS detail in the EDR Site Report.

LAFD - FIRE STATION 95 10010 S INTERNATIONAL RD LOS ANGELES, CA 90045 53 LUST S109117656

LUST: 33.945258
-118.381557
LUST Cleanup Site
Open - Verification Monitoring
1994-09-15 00:00:00
LOS ANGELES, CITY OF NR LOS ANGELES, CITY OF

Click here to access the California GeoTracker records for this facility:

LUST: Global Id: Contact Type: T0603794280 Local Agency Caseworker NEAL REITZELL LOS ANGELES, CITY OF 221 N FIGUEROA ST, STE 1500 LOS ANGELES neil reitzell@lacity.org Contact N Organization Name: Address: City: Email: Phone Number: 2134826528 T0603794280 Global Id: Contact Type: Contact Name: Organization Name Regional Board Cabonium... YUE RONG LOS ANGELES RWQCB (REGION 4)

TC3139641.1s Page 171 of 351

MAP FINDINGS Map ID Direction

EDR ID Number EPA ID Number

LAX TERMINAL 2 (Continued) S101297376

Global Id: Contact Type: Contact Name: Organization Name Address: City: Email: T0603701076 Local Agency Caseworker BRAXTON CLARK LOS ANGELES, CITY OF 221 N FIGUEROA ST, STE 1500 LOS ANGELES Not reported Not reported Phone Number

LUST:

Global Id: Action Type: Date: Action: T0603701076 Other 1950-01-01 00:00:00 Leak Discovery Global Id T0603701076 Action Type: Date: Action: Other 1950-01-01 00:00:00 Leak Reported

LUST REG 4: 900450607 Pollution Characterizatio

Groundwater the Site: T0603701076

UST REG 4:
Region:

4 Region:
4 O4
General Beard:
Los Angeles
Floriding:
1 Substance:
1 Pollution Chai
Substance:
1 Not reported
Local Case No:
Not reported
Local Case No:
Not reported
Case Type:
Global ID:
T0693791076
W Global ID:
Not reported
Local Case No:
Date Leak Place No:
Date Leak Place No:
Date Leak Place No:
Date Leak Place No:
Date Leak Record Entered:
1/1/6/1987
Date Case Mac Local Case No:
Date Case Sate Changed on Databes
Date the Case was Closed:
Date Leak Stopped:
Date

10341.950216908443267151511886

7/7/1986

7/7/1986 Not reported

How Leak Stopped: Not reported
Cause of Leak: UNK
Leak Source: UNK
Operator: UNL
Operator: OLD CASENO WAS 080007
Water System: Not reported
Well Name: Not reported
Approx. Dist To Production Velle (flg: 10341.
Source of Cleanup Funding: UNK
Preliminary Site Assessment Workplan Submitted: Not rep
Preliminary Site Assessment Began: Not rep UNK Not reported Not reported

TC3139641.1s Page 173 of 351

49 MAP FINDINGS Map ID EDR ID Number Database(s) EPA ID Number 5500 WEST CENTURY BLVD INGLEWOOD, CA Click this hyperlink while viewing on your computer to access additional HMIRS detail in the EDR Site Report. 56 HMIRS 2000024236 N/A 5628 W CENTURY BLVD LOS ANGELES, CA Click this hyperlink while viewing on your computer to access additional HMIRS detail in the EDR Site Report. 56 HMIRS 2000024235 5628 W CENTURY BLVD LOS ANGELES, CA Click this hyperlink while viewing on your computer to access additional HMIRS detail in the EDR Site Report. 57 HMIRS 2002066939 N/A 5932 W CENTURY BLVD LOS ANGELES, CA Click this hyperlink while viewing on your computer to access additional HMIRS detail in the EDR Site Report. 5758 CENTURY BLVD 5758 CENTURY BLVD LOS ANGELES, CA 90045 58 ERNS 96497632 N/A Click this hyperlink while viewing on your computer to access additional ERNS detail in the EDR Site Report. TC3139641.1s Page 176 of 351

MAP FINDINGS Map ID Direction EDR ID Number Database(s) EPA ID Number 55 HMIRS 92110328 5500 WEST CENTURY BLVD LOS ANGELES, CA Click this hyperlink while viewing on your computer to access additional HMIRS detail in the EDR Site Report. 55 HMIRS 97090323 5500 WEST CENTURY BLVD LOS ANGELES, CA 55 HMIRS 90040156 Click this hyperlink while viewing on your computer to access additional HMIRS detail in the EDR Site Report. 5500 WEST CENTURY BLVD Click this hyperlink while viewing on your computer to access additional HMIRS detail in the EDR Site Report. 55 HMIRS 91080479 5500 W CENTURY BLVD LOS ANGELES, CA Click this hyperlink while viewing on your computer to access additional HMIRS detail in the EDR Site Report.

MAP FINDINGS Map ID Direction EDR ID Number Database(s) EPA ID Number 300 WORLD WAY HMIRS 2009049581 Click this hyperlink while viewing on your computer to access additional HMIRS detail in the EDR Site Report. 59 CHMIRS S110982489 N/A LOS ANGELES INTERNATIONAL AIRPORT, 300 WORLD WAY LOS ANGELES, CA OS ANGELES, CA
CHMIRS:
OES Incident Number:
OES notification:
OES Date:
OES Time:
Incident Date:
Date Completed:
Property Use:
Agency Id Number:
Agency Id Number:
Agency Incident Number: '10-6732 11/8/2010 3:51:00 PM Not reported Not reported Not reported Not reported Not reported Property Use:
Agency Id Number:
Agency Id Number:
Agency Id Number:
Agency Indident Indiance Ind Not reported Venice License Trainium.
Vehicle State:
Vehicle Sta Not reported Airport Fire Dept. Not reported Not reported Not reported

TC3139641.1s Page 175 of 351

TC3139641.1s Page 174 of 351

TC3139641.1s Page 177 of 351

MAP FINDINGS Map ID EDR ID Number Distance (ft.)Site Database(s) EPA ID Number (Continued) Not reported 1516 2010 Holizon Air 11/8/2010 Los Angeles City Fire Department Los Angeles City Fire Department Not Not reported Not reported Not February (1997) Other: Date/Time: Year:
Agency:
Incident Date:
Admin Agency:
Amount:
Contained:
Site Type:
E Date: E Date: Substance: Quantity Rel BBLS: Cups: CUPT: Jet A Fuel
Not reported
Not reported Liters: Ounces: Pints: Quarts: Sheen: Tons: Unknown: Not reported

Not reported

Not reported

Not reported

Not reported

RP reports an in-flight bird stake on a Bombardier C-400, twin

RP reports an in-flight bird stake on a Bombardier C-400, twin

RP reports and the stake of the wing was damaged

causing the fall leak. The front edge of the wing was damaged

causing the fall leak of the form the AC in flight and the RP

landed, taxed and septed. LAX Fire Department is on-scene to

evacuate the passengers and clean-up the spill. Description 59 HMIRS 97090971 N/A 300 WORLD WAY TERMINAL #3 LOS ANGELES, CA Click this hyperlink while viewing on your computer to access additional HMIRS detail in the EDR Site Report. 59 DOT OPS 1009634872 N/A 300 WORLD WAY LOS ANGELES, CA 90045 DOT OPS: Report ID: Facility name: Address: 1830647 Not reported 300 WORLD WAY LOS ANGELES, CA 90045 Not reported Not reported Latitude: Longitude:

50

MAP FINDINGS Map ID EDR ID Numbe Distance (ft.)Site Database(s) EPA ID Number Dist. of other fac. contributing:
Other fac. contributing:
Dist. of other fac. impaired:
Other facility impaired:
Location of leak or failure:
Location other comment: Not reported 0 Not reported BELOW ROAD (PAVED) Not reported Location other comment:
Cover depth:
Soil at pipe depth:
Soil temperature at soil leak:
Report by:
Report other comment:
Cause of Corrosion:
Cause of Corrosion Other:
Coating:
Operator rec prior notification pate 24 SOIL 60 AGENCY CAUSING DAMAGE Not reported Not reported Not reported NO DATA Operator rec prior noti Notification Date: Notification Hr: Was pipeline marked: Type mark: Type mark other: Stat Req mark: damerthmve: damerthmo: emcoth: emcothdesc: causikcons: Not reported 0 YES MAP FURNISHED NO Not reported NO DATA Not reported Not reported Not reported causikcons: steel_clas: Plastic: plastreinf: castiron: othmat: intialtest: tstmedinit: tstmedioit: tstmedioit: initstyr: minitstyres: tmehldpres: pressikini: subseqtst: stmedsubs: tstmedubt: subseqtyr: subseqtyr: minitstpsub: Not reported NO DATA Not reported NO DATA Not reported Not reported Not reported Not reported thpresssub: presslksub: Not reported Not reported SHELL SVC STATION S A P NO 129519 304 CENTURY LOS ANGELES, CA 90003 CORTESE: HIST CORTESE \$105024590 Region: Facility County Code: Reg By: Reg Id: CORTESE 19 LTNKA 900440034 TC3139641.1s Page 180 of 351

MAP FINDINGS Map ID Direction EDR ID Number Distance Distance (ft.)Site Database(s) EPA ID Number (Continued) 1009634872 EDR type: Cause of incident: Operator code: Operator name: Incident address: NATURAL GAS DISTRIBUTION DAMAGE BY OUTSIDE FORCES DAMAGE BY OUTSIDE FORCES 18484 SOUTHERN CALIFORNIA GAS COMPANY 300 WORLD WAY LOS ANGELES, CA 90045 LOS ANGELES Incident county:
Incident county:
Incident date:
Incident date:
Detection time:
Stoppage hours:
Stoppage hours:
Stoppage minutes:
Estimated pressure at incident time:
Max. allowable operating preassure:
Part of operation that failed:
Part of operation of the comment:
Part of system that failed:
Part of system that failed:
Where leak originated:
Where leak originated:
Leak other comment:
Real nominal pipe diameter:
Real nominal pipe diameter:
Real nominal pipe diameter: Incident county: Not reported 19830407 30.00 35.00 Not reported Not reported FITTING Not reported 60 BASE MATERIAL FRACTURE Not reporte 0.000 0.000 Not reported Not reported CLAMP Pipe wall thickness (inches): Pipe specifications: Pipe grade: Type of repair done: Type of repair done:
Type other comment:
Length of replaced pipe:
Component replaced/recond
Component other comment:
Employee fatalities: Not reported 0.00 NO DATA Not reported Employee stalities:
Employees injured:
Non-empl. fatalities:
Non-empl. inured:
Did a rupture occur:
Did gas ignite:
Did an explosion occur:
Secondary fires/explosions
Operator property damage:
Structure adjacent to leak:
Structure adjacent to leak: Structure adjacent to leak:
Structure adjacent to leak:
Structure other comment:
Dist to nearest structure:
Underground facility involved:
Underground facility other comment:
Dist of other gas fac. contributing:
Dist of other gas fac. impaired:
Dist of other gas fac. impaired:
Dist of telephone fac. contributing:
Dist of telephone fac. impaired:
Dist of electric fac. contributing:
Dist of electric fac. contributing:
Dist of electric fac. impaired:
Dist of other sewer fac. contributing:
Dist of other sewer fac. impaired:
Dist of other sewer fac. impaired:
Dist of other sewer fac. impaired:
Dist of water fac. contributing:
Dist of water fac. contributing:
Dist of water fac. contributing:
Dist of water fac. contributing: Not reported 50 NO Not reported NO

MAP FINDINGS Map ID Direction Distance Distance (ft.)Site EDR ID Number Database(s) EPA ID Number DOCKWEILER BEACH SERVICE YARD LUST \$106517294 8255 VISTA DEL MAR PL PLAYA DEL REY, CA 90293 STATE T0603701356 33.9531322 -118.4470683 LUST Cleanup Site Completed - Case Closed 1997-10-01 00:00:00 LOS ANGELES RWQCB (REGION 4) MSH LOS ANGELES, CITY OF Click here to access the California GeoTracker records for this facility: LUST: Global Id: Contact Type: Contact Name: T0603701356 Regional Board Caseworke MERCEDES HSU MERCLEUES HSU
LOS ANGELES RWOCB (REGION 4)
320 WEST 4TH STREET, SUITE 200
LOS ANGELES
mbsu @waterboards.ca.gov
2135766600 Organization Name: Address: City: Email: Phone Number T0603701356 Local Agency Caseworker ELOY LUNA LOS ANGELES, CITY OF 200 North Main Street, Suite 1780 LOS ANGELES cloy, Luna @lacity.org Not reported Global Id: Contact Type: Contact Name: Organization Name: Address: City: Email: Phone Number: LUST: Global Id: Action Type: Date: Action: T0603701356 Other 1950-01-01 00:00:00 Leak Reported LUST REG 4: UST REG 4:
Region:
Regional Board:
County:
facid:
Status:
Substance:
Substance Quantity:
Local Case No: 4 04 Los Angeles 902930043 Case Closed Gasoline Not reported Not reported

TC3139641.1s Page 179 of 351

TC3139641.1s Page 178 of 351

TC3139641.1s Page 181 of 351

MAP FINDINGS Map ID EDR ID Numbe Distance (ft.)Site Database(s) EPA ID Number DOCKWEILER BEACH SERVICE YARD (Continued) Case Type: Soil
Abatement Method Used at the Site:
Global ID: T0603701356
W Global ID: Not reported
Staff: MSH
Local Agency: 19050 Not reported Local Agency: 15090
Cross Street: IMPERIAL HI
Enforcement Type: Not reported
Date Leak Discovened: Not reported
Date Leak Piset Reported:
Date Leak First Reported:
Date Leak First Reported:
Date Leak Stropped: Not reported
Date Leak Stopped: Not reported
Date Leak Stopped: Not reported
How Leak Stopped: Not reported
How Leak Stopped: Not reported
Leak Storice: Not reported
Water System: Not reported
Water System: Not reported IMPERIAL HWY Not reported Not reported 8/8/1988 Date Leak Stopped: Not reported
Date Case Last Changed on Database: 9/24/1997
Date the Case was Closed: reported
How Leak Discovered: Not reported
How Leak Discovered: Not reported
How Leak Stopped: Not reported
How Leak How Leak How Leak How Leak How Leak
How Leak How Leak How Leak How Leak
How Leak How Leak How Leak
How Leak How Leak How Leak
How Leak How Leak
How Leak How Leak
How Leak How Leak
How Leak How Leak
How Leak How Leak
How Leak How Leak
How Leak How Leak
How Leak How Leak
How Leak
How Leak How Leak
How Leak
How Leak How Leak
How Leak
How Leak
How Leak
How Leak
How Leak
How Leak
How Leak
How Leak
How Leak
How Leak
How Leak
How Leak
How Leak
How Leak
How Leak
How Leak
How Leak
How Leak
How Leak
How Leak
How Leak
How Leak
How Leak
How Leak
How Leak
How Leak
How Leak
How Leak
How Leak
How Leak
How Leak
How Leak
How Leak
How Leak
How Leak
How Leak
How Leak
How Leak
How Leak
How Leak
How Leak
How Leak
How Leak
How Leak
How Leak
How Leak
How Leak
How Leak
How Leak
How Leak
How Leak
How Leak
How Leak
How Leak
How Leak
How Leak
How Leak
How Leak
How Leak
How Leak
How Leak
How Leak
How Leak
How Leak
How Leak
How Leak
How Leak
How Leak
How Leak
How Leak
How Leak
How Leak
How Leak
How Leak
How Leak
How Leak
How Leak
How Leak
How Leak
How Leak
How Leak
How Leak
How Leak
How Leak
How Leak
How Leak
How Leak
How Leak
How Leak
How Leak
How Leak
How Leak
How Leak
How Leak
How 24146.842444535361198553130898 33.9944/93/-1
PEI
Not reported
Not repo Local Agency Staff: Beneficial Use: Priority: Cleanup Fund Id: Suspended: Assigned Name: Summary: OLD CASE

MAP FINDINGS Map ID EDR ID Number Database(s) EPA ID Number LOS ANGLES INTERNATIONAL AIRPORT (LAX) LOS ANGLES INTERNATIONAL AIRPORT (LAX) LOS ANGELES, CA Click this hyperlink while viewing on your computer to access additional ERNS detail in the EDR Site Report. ADJACENT TO TERMINAL 2 LA INTL AIRPORT ADJACENT TO TERMINAL 2 LA INTL AIRPORT LOS ANGELES, CA 62 ERNS 92260000 N/A Click this hyperlink while viewing on your computer to access additional ERNS detail in the EDR Site Report. LOS ANGELES AIRPORT LOS ANGELES AIRPORT LOS ANGELES, CA 90009 62 ERNS 92266200 Click this hyperlink while viewing on your computer to access additional ERNS detail in the EDR Site Report. LOS ANGELES INT'L AIRPORT GATE 33 SATILITE 3 LOS ANGELES INT'L AIRPORT GATE 33 SATILITE 3 LOS ANGELES, CA 62 ERNS 90158642 N/A Click this hyperlink while viewing on your computer to access additional ERNS detail in the EDR Site Report. LOS ANGELES INT'L AIRPORT GATE 33 LOS ANGELES INT'L AIRPORT GATE 33 LOS ANGELES, CA 62 ERNS 90465460 N/A Click this hyperlink while viewing on your computer to access additional ERNS detail in the EDR Site Report. TC3139641.1s Page 184 of 351

MAP FINDINGS Map ID Direction EDR ID Number Distance Distance (ft.)Site Database(s) EPA ID Number LOS ANGELES AIRPORT, SATELLITE 3 GATE 30 LOS ANGELES AIRPORT, SATELLITE 3 GATE 30 LOS ANGELES, CA ERNS 8855239 Click this hyperlink while viewing on your computer to access additional ERNS detail in the EDR Site Report. LOS ANGELES INTERNATIONAL AIRPORT LOS ANGELES INTERNATIONAL AIRPORT LOS ANGELES, CA 62 ERNS 87463841 LOS ANGELES INTERNATIONAL AIRPORT LOS ANGELES INTERNATIONAL AIRPORT LOS ANGELES, CA 62 ERNS 98427117 Click this hyperlink while viewing on your computer to access additional ERNS detail in the EDR Site Report. FEDERAL EXPRESS HUB L.A. INTL AIRPORT FEDERAL EXPRESS HUB L.A. INTL AIRPORT LOS ANGELES, CA <u>Click this hyperlink</u> while viewing on your computer to access additional ERNS detail in the EDR Site Report. 62 TWA GATE 31/LOS ANGELES INTL AIRPORT TWA GATE 31/LOS ANGELES INTL AIRPORT FRNS 87464072 LOS ANGELES, CA Click this hyperlink while viewing on your computer to access additional ERNS detail in the EDR Site Report.

MAP FINDINGS Map ID Direction EDR ID Number Database(s) EPA ID Number CHMIRS \$100275743 62 LAX-SATELLITE 9 LOS ANGELES, CA 90045 CHMIRS: OES Incident Number: 9010718 OES notification: OES Date: OES Time: Not reported Not reported Not reported OES Time Incident Date: Date Completed: Date Completed: Property Use: Agency Id Number: Agency Id Number: Agency Incident Number: Time Notified: Time Completed: Surrounding Area: Estimated Temperature: Special Studies 2: Special Studies 3: Special Studies 4: Special Studies 5: Special Studies 6: 20-APR-90 20-APR-90 20-APR-90
500
19105
303
1146
1300
400
70
C
Not reported
Not reported Special Studies 5: Not reported Special Studies 5: Not reported More Than Two Substances Involved?: Resp Agnory Personal # Of Decontaminated: Responding Agency Personal # Of I Faiatilies: Others Number of Teatilies: Others Number of Teatilies: Others Number of Teatilies: Others Number of Paiatilies: Others Number of Paiatilies: Others Number of Neuroperson of Paiatilies: Others Number of Neuroperson of Paiatilies: Others Number of Neuroperson of Neuroperson of Paiatilies: Others Number of Neuroperson of Neurope Company Name:
Reporting Officer Name/ID:
Report Date:
Comments:
Facility Telephone: 213 485-6003 Facility Telephone: Waterway Involved: Waterway: Spill Site: Cleanup By: Containment: What Happened: Type: Measure: 213 485-6003 Not reported Other: Date/Time: Year:
Agency:
Incident Date:
Admin Agency:
Amount:
Contained:
Site Type:

TC3139641.1s Page 182 of 351

63

MAP FINDINGS Map ID EDR ID Numbe Distance (ft.)Site Database(s) EPA ID Number S100275743 E Date: Substance: 10-MAY-91 Not reported Not reported Not reported Not reported Not reported Quantity Rele BBLS: Cups: CUFT: Not reported Gallons: Grams: Pounds: Liters: Liters:
Ounces:
Pints:
Quarts:
Sheen:
Tons:
Unknown:
Evacuations:
Number of Injuries
Number of Fatalitie
Description: Not reported Not reported DELTA AIRLINES - AVION BLDG SLIC \$103427355 6060 AVION LOS ANGELES, CA 90045 SLIC: Region: Facility Status: No further action required SLIC: 0644B
Substance: TPH
Staff: John Geroch DELTA AIRLINES - AVION BLDG 6060 AVION DR LOS ANGELES, CA 90045 SLIC \$101583514 N/A SLIC: LIC: Region: Facility Status: Status Date: STATE

MAP FINDINGS Map ID EDR ID Numbe Database(s) EPA ID Number UNITED AIRLINES, LAXGQ/LAX INT'L AIRPORT (Continued) S110494421 Schedule Due Date: Not reported Schedule Revised Date: Not reported UNITED AIRLINES MAINTENANCE OPERATIONS CTR. 64 SLIC S106717795 6020 AVION DR. LOS ANGELES, CA SLIC LIC:
Region:
Facility Status:
Status Date:
Global Id:
Lead Agency:
Lead Agency Case Number:
Latitude: STATE
Open - Site Assessment
2004-09-23 00:00:00
SL0603744922
LOS ANGELES RWQCB (REGION 4)
Not reported
33-9425944971546
-118.389165401459
Cleanup Program Site
LM
Mot reported Latitude: Longitude: Case Type: Case Worker Case Worker: Local Agency: RB Case Number: File Location: Potential Media Affected: Potential Contaminants of Concern: Not reported 1162 Regional Board Aquifer used for drinking water supply Aviation Regional Board
Aquifer used for drinking water supply:

Aviation
Areview of Regional Board files indicates the presence of Volatile
Organic Compounds (VOCs) and petroleum hydrocarbons in the soil and
Organic Compounds (VOCs) and petroleum hydrocarbons in the soil and
groundwater. Several environmental investigations to assess the VOCs
and petroleum hydrocarbons soil have been conducted. Groundwater
assessment of VOCs and petroleum hydrocarbons has been conducted by
sampling a series of onsite groundwater menioring wells. The
subject site is leased from the LAWA by United Air Lines (DAL). UAL
operates a Maintenance Operations Center (MOC) at the Los Angeles
subject site is leased from the LAWA by United Air Lines (DAL). UAL
operates a Maintenance Operations Center (MOC) at the Los Angeles
sight aircraft and wholice maintenance, three underground storage
tanks (USTs), six active clarifiers, a network of floor drains and
collection trenches, titurator, an active, obseed-in-place jet
fuel hydrant system, various other aboveground or underground
features (i.e., paint syray booths, bazardous storage areas, etc.).
The areas of concern within the MOC include, two hangars used for
light aircraft and wholice maintenance, three underground storage
tanks (USTs), six active clarifiers, a network of floor drains and
collection trenches, titurator, an inactive, obseed-in-place jet
fuel hydrant system, various other aboveground or underground
features (i.e., paint syray booths, bazardous storage areas, etc.).
In 2004, LAWA, which administers LAX on behalf of the City of Los
Angeles, requested UAL investigate the source of floring product
features (i.e., paint syray booths, bazardous storage areas, etc.).
In 2004, LAWA, which administers LAX on behalf of the City of Los
Angeles, requested UAL investigate the source of floring product
features (i.e., paint syray booths, bazardous storage areas, etc.).
In 2004, LAWA, which administers LAX on behalf of the City of Los
Angeles, requested UAL investigate the source of floring produc Site History:

TC3139641.1s Page 188 of 351

MAP FINDINGS Map ID Direction EDR ID Number Distance Distance (ft.)Site Database(s) EPA ID Number HIST CORTESE 1000399389 CAT080012693 UNITED AIRLINES

Open 1965-01-01 00:00:00

-118.3879981 Cleanup Program Site JG Not reported 0644B

Not reported 33.9450415

Not reported Not reported Not reported Not reported

Click here to access the California GeoTracker records for this facility

SLT43390388 LOS ANGELES RWQCB (REGION 4)

6020 AVION DRIVE LOS ANGELES, CA 90045 CORTESE: CORTESE Region: Facility County Code: Reg By: Reg Id: 19 LTNKA 900450407

64

Global Id: Lead Agency: Lead Agency Case Number: Latitude:

File Location:
Potential Media Affected:
Potential Contaminants of Concern:
Site History:

Longitude: Case Type: Case Worker: Local Agency: RB Case Number:

UNITED AIRLINES, LAXGQ/LAX INT'L AIRPORT ENVIROSTOR S110494421 6020 AVION DRIVE LOS ANGELES, CA 90045

ENVIRGOTOR.
Site Type:
Site Type Detailed:
Acres:
NPL:
Regulatory Agencies:
Lead Agency:
Program Manager:
Division Stanch:
Facility ID:
Site Code:
Assembly:
Senate:
Special Program:
Status:
Status Date:
Restricted Use:
Site Mgmt. Req.:
Funding:
Longitude:
APN:
Past Use:
Potential COC:
Confirmed CoC:
Alias Name:
Alias Type:
Alias Name:
Alias Type: Tiered Permit Tiered Permit Not reported NO NONE SPECIFIED NONE SPECIFIED Not reported Not reported Cleanup Cypress 71003528 Not reported 53 28 Not reported Refer: Other Agency Not reported NO NONE SPECIFIED Not reported Not reported 33.945041500000002 33.9450415000000
-118.3879981
NONE SPECIFIED
NONE SPECIFIED
NONE SPECIFIED
NONE SPECIFIED
NONE SPECIFIED
CATORODASSE CAT080012693 EPA Identification Nur 71003528 Envirostor ID Number Completed Info: Completed Area Name: Completed Sub Area Nar PROJECT WIDE Completed Sub Area Name: Completed Document Type: Completed Date: Comments: Phase I Verification 1997-12-18 00:00:00 Not reported Future Area Nam Future Area Name: Future Sub Area Name: Future Document Type: Future Due Date: Schedule Area Name: Schedule Sub Area Name: Schedule Document Type:

MAP FINDINGS Map ID Direction EDR ID Number Database(s) EPA ID Number

UNITED AIRLINES MAINTENANCE OPERATIONS CTR. (Continued)

ERATIONS CTR. (Continued)

Areas A, C, and F. Soll within these areas does not contain significant VOC or TPH impacts nor is groundwater impacted by the vadoes zone constituents in these areas. Area B is the only study area with confirmed impacts to be tool and groundwater including free floating product (TPH) and elevated chlorinated VOCs in groundwater. Pere product recovery is ongoing. Soll and groundwater sampling in been conducted in Areas D and E. Solls groundwater sampling has been conducted in Areas D and E. Solls or groundwater. Solls underlying Area H impacted by TPM is not known whether these impacts are just in vadoes zone; groundwater impacts have not been confirmed. Concludwater underlying the subject site is impacted with chlorinated VOCs (s.e., TCE) ranging from 1.2 to 880 (gl... The source of the chlorinated VOCs is Area B. Downgradient TCE concentrations have not ye been fully evaluated. Concentrations detected along the upgradient properly boundary have ranged from 1.2 to 71 [gl... Floating hydrocarbon product observed in MW-1 and -9 consists of relatively unweathered mineral spirits, which do not contain an appreciable fraction of either jet fuel or desies. Approximately 1.530 gallons of product have been removed at a recovery rate of 2 gab. S106717795

Click here to access the California GeoTracker records for this facility:

UNITED AIRLINES 64 6020 AVION DR WESTCHESTER, CA 90045

LUST:

UST:
Region:
Global Id:
Latitude:
Longitude:
Case Type:
Status:
Status:
Status:
Status:
Date:
Lead Agency:
Case Worker:
Local Agency:
Local Agency:
IOC Gase Number:
LOC Gase Number:
File Location:
Potential Media Affect: STATE T0603701063 33.9426572 -118.3874024 LUST Cleanup Site Open - Site Assessment 1987-10-28 00:00:00 LOS ANGELES, CITY OF TP LOS ANGELES, CITY OF 900450407 Not reported Not reported Soil Potential Media Ariect.

Potential Contaminants of Concern:

Site History: Not reported Click here to access the California GeoTracker records for this facility

LUST: Global Id:
Contact Type:
Contact Name:
Organization Name:
Address:
City:
Email:
Phone Number:

T0603701063
Regional Board Caseworker
YUE RONG
LOS ANGELES RWOCB (REGION 4)
320 W. 4TH ST., SUITE 200
Los Angeles
yrong@waterboards.ca.gov
Not reported

Global Id: T0603701063

TC3139641.1s Page 189 of 351

LUST S102439620

TC3139641.1s Page 186 of 351

MAP FINDINGS Map ID EDR ID Numbe Direction Distance Distance (ft.)Site Database(s) EPA ID Number UNITED AIRLINES (Continued) Local Agency Caseworker TERRENCE PALMER LOS ANGELES, CITY OF 221 N FIGUEROA ST STE 1500 LOS ANGELES Not reported 2134826520 Contact Type: Contact Name Organization Name Address: City: Email: Phone Number:

LUST: Global Id: Action Type: Date: Action: T0603701063 Other 1950-01-01 00:00:00 Leak Stopped T0603701063 Global Id Action Type: Date: Action: Other 1950-01-01 00:00:00 Leak Discovery T0603701063 Global Id: Other 1950-01-01 00:00:00 Leak Reported Action Type: Date: Action: LUST REG 4: UST REG 4: Region: Regional Board: County: facid: Status: Substance: Substance: Substance Quantity: Local Case No: Case Type: Abatement Method L Global ID: W Global ID: Staff: 4 04 Los Angeles 900450407 Leak being confirmed 1 Not reported Not reported Soil the Site: T0603701063 Not reported UNK 19050 CENTURY Not reported

Not reported 3/17/1987

Staff: Local Agency: Cross Street: Enforcement Type:

Date Leak Discovered:
Date Leak First Reported:
Date Leak Record Entered:
Date Confirmation Began:

Date Confirmation Began: 3/17/1987
Date Lask Slopped: 3/17/1987
Date Case Last Changed on Database:
Date the Case was Closed:
How Leak Discovered:
How Leak Discovered:
How Leak Discovered:
Cause of Leak:
Case of Leak:
Corrosion
Case OLD Corrosion
Case OLD Corrosion
Coperator:
OLD CASE
Water System:
Well Name:
Not reporte Tank Closure
Not reported
Corrosion
Tank
OLD CASE #005042
Not reported
Not reported

TC3139641.1s Page 190 of 351

MAP FINDINGS Map ID EDR ID Numbe Database(s) EPA ID Number

Others Number Of Decontaminated:
Others Number Of Injuries:
Others Number Of Fatalities:
Vehicle Make/year:
Vehicle License Number:
Not re
Vehicle State:
Not re Not reported Vehicle Id Number: CA/DOT/PUC/ICC Number: Company Name: Reporting Officer Name/ID: Reporting Officer Report Date: Comments: Facility Telephon Waterway Involve Waterway: Spill Site: Cleanup By: Containment: What Happened: Type: Not reported
Not reported
Not reported
Reporting Party
Not reported
Vot reported
Not reported
Love reported
Not reported
Not repo What Happener Type:
Weasure: Other:
Date/Time: Year:
Agency:
Incident Date:
Admin Agency:
Amount:
Contained:
Site Type:
E Date:
Substance:
Quantity Release
BBLS:
Cups: Not reported Yes Airport Not reported R22 Not reported Cups: CUFT: Gallons . 000000 Gallons: Grams: Pounds: Liters: Ounces: Pints: Quarts:

Sheen: Tons: Unknown: Evacuations

Number of Injuries Number of Fatalitie Description:

TC3139641.1s Page 192 of 351

TC3139641.1s Page 193 of 351

MAP FINDINGS Map ID Direction EDR ID Number Database(s) EPA ID Number UNITED AIRLINES (Continued) S102439620

Approx. Dist To-foundation Well (tt):
Source of Cleanup Funding:
Tank
Source of Cleanup Funding:
Tank
Preliminary Site Assessment Workplan Submitted: Not reported
Preliminary Site Assessment Began:
Pollution Characterization Began:
Not reported
Remediation Plan Submitted:
Not reported
Not reported
Remediation Underway:
Not reported Remedial Action Underweiter
Poor Remedia Action Underweiter
Poor Remedia Action Norge
Foor Remedia Action Dales
Enforcement Action Dales
Historical Max MTBE Date
Historical Max MTBE Cone in Groundwater:
Hist Max MTBE Cone in Soil:
Hist Max MTBE Cone in Soil:
Significant Interim Remedial Action Taken:
Significant Interim Remedial Action Taken:
Old Qualifier:
Not reported
Owner Contact:
Not reported al Action Taken: Not reported N Responsible Party: RP Address: Program: Lat/Long: Local Agency Staff: Beneficial Use: Priority: Cleanup Fund Id: Suspended: Assigned Name: Summary: Not reported 04/06/98 - TRANSM. OF FINAL RPT SUBSURFACE INVESTIGATION

CHMIRS \$107450456 N/A

5930 AVION DR. LOS ANGELES, CA 90045 CHMIRS: OES Incident Number: OES Incident Number:
OES notification:
OES Date:
OES Time:
Incident Date:
Date Completed:
Property Use:
Agency Id Number:
Agency Incident Number:
Time Notified:

04-3191 6/18/200411:25:49 AM Not reported Not reported Not reported Not reported Not reported Not reported Not reported

Agency Incident Museum

Not reported

Time Notified.

Not reported

Time Completed:

Not reported


Special Studies 1:

Not reported

Not repor TC3139641.1s Page 191 of 351

MAP FINDINGS Map ID Direction EDR ID Number Database(s) EPA ID Number 65 HMIRS 20011812 5950 AVION DR LOS ANGELES, CA Click this hyperlink while viewing on your computer to access additional HMIRS detail in the EDR Site Report. 65 HMIRS 2001040399 5950 AVION DR LOS ANGELES, CA LOS ANGELES INTERNATIONAL AIRP ALONG SEPULVEDA LOS ANGELES, CA 66 WMUDS/SWAT \$103441399 WMUDS/SWAT: Edit Date: Not reported Edit Date:
Complexity:
Primary Waste:
Primary Waste Type:
Secondary Waste Type:
Secondary Waste Type:
Base Meridian:
NPID:
Tonnage:
Regional Board ID:
Municipal Solid Waste:
Superorder: Not reported Not reported Not reported Not reported Not reported 0 Not reported False False False False Municipal Solid Wast Superorder: Open To Public: Waste List: Agency Type: Agency Name: Agency Popartment: Agency Address: Agency City St.Zip: Agency Contact: Agency Telephone: Land Owner Name: Land Owner City, St.Zi False
Not reported
LOS ANGELES INTERNATIONAL AIRP
Not reported
CA
CA Land Owner Address:
Land Owner City,St,Zip:
Land Owner Contact:
Land Owner Phone:
Region:
Facility Type:
Facility Description:
Facility Pelphone:
SWAT Facility Name:
Primary SIC:
Secondary SIC:
Comments: CA Not reported Not reported A Not reported Not reported Not reported Not reported Not reported Not reported Not reported

A valve on an air-conditioning unit lifted and released substance



500 19105

MAP FINDINGS Map ID Direction EDR ID Numbe Distance (ft.)Site Database(s) EPA ID Number Not reported Not reported Not reported Not reported Not reported Not reported Tons: Unknown: Evacuations: Number of Injuries: Number of Fatalities: Description: 70 400 WORLD WAY WEST HMIRS 2008453802 400 WORLD WAY WEST LOS ANGELES, CA N/A Click this hyperlink while viewing on your computer to access additional HMIRS detail in the EDR Site Report. 400 WORLD WAY LAX 70 HMIRS 2008434132 400 WORLD WAY LAX LOS ANGELES, CA <u>Click this hyperlink</u> while viewing on your computer to access additional HMIRS detail in the EDR Site Report. 70 HMIRS 2000022812 400 WORLD WAY LOS ANGELES, CA <u>Click this hyperlink</u> while viewing on your computer to access additional HMIRS detail in the EDR Site Report. 70 HMIRS 2000022811 400 WORLD WAY LOS ANGELES, CA Click this hyperlink while viewing on your computer to access additional HMIRS detail in the EDR Site Report. TC3139641.1s Page 196 of 351

MAP FINDINGS Map ID Direction EDR ID Number Database(s) EPA ID Number S100279392 (Continued) Surrounding Area: Estimated Temper Property Manager Special Studies 1: Special Studies 2: Special Studies 3: Special Studies 4: 500
75
P
Not reported
Not reported
Not reported
Not reported
Not reported
Not reported
Involved?: Special Studies 3: Not reported Special Studies 4: Not reported Special Studies 4: Not reported Special Studies 6: Not reported Special Studies 6: Not reported More Than Two Substances Involved?: Resp Agnoy Personel # Of Inpuries: Responding Agency Personel # Of Infarities: Others Number Of Decontaminated: Others Number Of Inquiries: Others Number Of Inquiries: Not reported Vehicle License Number: Not reported Vehicle License Number: Not reported Vehicle Id Number: Not reported Septiminary Name: Not reported Vehicle Id Number: Not repor Not reported
BRUCE R. BARBER BB1209 FS 27-C
13-CCT-89
Not reported
213 485-7480
Not reported Facility Telephone:
Waterway Involved:
Waterway:
Spill Site:
Cleanup By:
Containment:
What Happend:
Type:
Measure:
Other:
Date/Time:
Year:
Agency:
Incident Date:
Admin Agency:
Amount: 213 485-7480
Not reported
Not reported Amount: Contained: Site Type: E Date: Not reported Not reported 22-MAY-90 Not reported E Date:
Substance:
Quantity Rel
BBLS:
Cups:
CUFT:
Gallons:
Grams:
Pounds:
Liters:
Ounces:
Pints:
Quarts:
Sheen:

MAP FINDINGS Map ID Direction Distance Distance (ft.)Site EDR ID Number Database(s) EPA ID Number 400 WORLD WAY LOS ANGELES CA 400 WORLD WAY LOS ANGELES CA LAX, CA 90045 HMIRS 2010102650 Click this hyperlink while viewing on your computer to access additional HMIRS detail in the EDR Site Report. LOS ANGELES WORLD AIRPORTS 380 WORLD WAY WEST LOS ANGELES, CA 90045 70 LUST S109348418 N/A STATE T10000000483 33.9441407 -118.4082494 LUST Cleanup Site Completed - Case Closed 2007-06-20 00:00:00 LOS ANGELES, CITY OF BC BC LOS ANGELES, CITY OF Not reported Soil Not reported Not reported File Location:
Potential Media Affect:
Potential Contaminants of Concern:
Site History: Click here to access the California GeoTracker records for this facility: LUST: UST:
Global Id:
Contact Type:
Contact Name:
Organization Name:
Address:
City:
Email:
Phone Number: T10000000483 Local Agency Caseworker BRAXTON CLARK LOS ANGELES, CITY OF 221 N FIGUEROA ST, STE 1500 LOS ANGELES Not reported Not reported LUST: Global Id: Action Type: Date: Action: T10000000483 Other 1950-01-01 00:00:00 Leak Stopped T10000000483 Action Type: Date: Action: Other 1950-01-01 00:00:00 Leak Reported

TC3139641.1s Page 194 of 351

700 WORLD WAY LAX - TERMINAL #7 700 WORLD WAY LAX - TERMINAL #7 LOS ANGELES, CA 90009

Click this hyperlink while viewing on your computer to access additional ERNS detail in the EDR Site Report.

71 TERMINAL #7, LAX TERMINAL AIRPORT 700 WORLD WAY LOS ANGELES, CA 90009

OS ANGELLO,

CHMIRS:
OES Incident Number:
OES notification:
OES Date:
OES Time:
Incident Date:

CHMIRS: 4051

OES neident Number: 4051

OES neident Number: 4051

OES neident Number: 9/8/1994

OES Time: 03:55:09 PM Incident Date: Not reported Property Market Property Use: Not reported Property Use: Not reported Agency of Number: Not reported Property Use: Not reported Property Use: Not reported Property Use: Not reported Not reported Property Use: Not reported Not reported Not sported Property Market Not reported Surrounding Area: Not reported Property Management: Not reported Property Management: Not reported Special Studies 1: Not reported Special Studies 2: Not reported Special Studies 2: Not reported Special Studies 3: Not reported Poperial Studies 4: Not reported Special Studies 4: Not reported More Then Two Substances Involved?: Not reported More Then Two Substances Involved?: Not reported Responding Agency Personel of Off Entailities: Not reported Cheris Number Of Injuries: Not reported Public State: Not reported Not reported Public State: Not reported Not reported Not reported Public State: Not reported Not reported Not reported Public State: Number Of Injuries: Not reported Vehicle State: Number Of Inju

Not reported Vehicle License Number:
Vehicle State:
Vehicle Id Number:
CA/DOT/PL/C/CC Number:
Company Name:
Reporting Officer Name/ID:
Report Date:
Comments:
Facility Telephone:
Waterway Involved: YES
Not reported
Not reported
Reporting Part
Not reported
Not reported
PETROLEUM
Not reported Waterway: Spill Site: Cleanup By: Containment: What Happened:

TC3139641.1s Page 198 of 351

CHMIRS \$105634048

MAP FINDINGS Map ID Direction EDR ID Numbe Distance (ft.)Site Database(s) EPA ID Number

TETRA GRAPHICS SITE (Continued)

Enf Type: Effective Date: Order No: Region: WDID: Swat R: Not reported Not reported Not reported Not reported Not reported Not reported Waste Discharger System Num: Solid Waste Id Num: Waste Management Unit Name: Agency Name: Not reported Not reported Not reported Not reported

RESPONSE: Facility ID: Site Type: Site Type Detail: 19270329 State Response State Response or NPL

Site Type Detail:
Acres:
National Priorities List:
Cleanup Oversight Agencies:
Lead Agency:
Lead Agency Description:
Project Manager:
Supervisor:
Division Branch:
Site Code:
Site Mmtt Reg : State Response or NPL
0.01
NO
DTSC - Site Mitigation And Brownfield Reuse Program
DANIEL ZOGAIB
Grieg Höhres
300990
NONE SPECIFIED Site Code. Site Mgmt. Req.: NONE SPECIFIED Assembly: Senate: Special Program Status: Status: Status Date: Restricted Use: Funding: Latitude: Backlog 2010-11-15 00:00:00 NO Not reported 33.942882195448298 Longitude: APN: Past Use: Potential COC:

33.94/282/1954/482/98

118.37/1275

NONE SPECIFIED

NONE SPECIFIED

OTH, SOIL, SV

PRINTMASTERS

Alternata Name

TAOY FUNNTURE COMPANY

AMORE SPECIFIED

OTH, SOIL, SV

PRINTMASTERS

Alternata Name

TAOY FUNNTURE COMPANY

AMORE SPECIFIED

OTH SOIL SV

PRINTMASTERS

Alternata Name

TAOY FUNNTURE COMPANY

AMORE SPECIFIED

OTH SOIL SV

PRINTMASTERS

Alternata Name

TAOY FUNNTURE COMPANY

AMORE SPECIFIED

OTH SOIL SV

PRINTMASTERS

AMORE SPECIFIED

OTH SOIL SV

PRINTMASTERS

AMORE SPECIFIED

OTH SOIL SV

PRINTMASTERS

OTH SOIL SV

PR Potential COC: Confirmed COC: Potential Description: Alias Name: Alias Type: Alias Name:

Alias Type: Alias Name: Alias Type: Alias Name: Envirostor ID Number Alias Type: PROJECT WIDE

Alias Type:

Completed Info:
Completed Area Name:
Completed Sub Area Name:
Completed Document Type:
Completed Date:
Comments: Not reported Site Screening 1998-03-11 00:00:00 Site Screening Compl

Future Area Name: Future Sub Area Name:

TC3139641.1s Page 200 of 351

EDR ID Number

MAP FINDINGS Map ID Direction EDR ID Number Distance Distance (ft.)Site Database(s) EPA ID Number (Continued) S105634048

Other: Date/Time: Year: Agency: Incident Date: Admin Agency: Amount: Not reported
1994
Laxfuel Corp
08/0100 Sept 94
Not reported
400 gallson
NO
AIRPORT
Not reported
Jet A fuel
Not reported
Not reported
Jet A fuel
Not reported
Not reported Amount: Contained: Site Type: E Date: Substance: Quantity Rel BBLS: Cups: CUFT: Gallons: Grams: Pounds: Liters: Ounces: Pints: Quarts: Sheen: Tons: Unknown: Evacuations: Not reported Not reported Not reported NO Number of Injuries: Number of Fatalities. Description:

NO NO A undocumented 1" pipeline vent broke off a 14" pipeline during construction excavation. Majority of release was to soil and porti on pavement was contained. No storms drains involved

72 7001 WORLD WAY WEST/GATE 121 ERNS 87463835 7001 WORLD WAY WEST/GATE 121 LOS ANGELES, CA

Click this hyperlink while viewing on your computer to access additional ERNS detail in the EDR Site Report.

TETRA GRAPHICS SITE 10310 GLASGOW PLACE LOS ANGELES, CA 90045 73 Cortese RESPONSE ENVIROSTOR

Cortese: ortese:
Region:
Envirostor Id:
Site/Facility Type:
Cleanup Status:
Status Date:
Site Code:
Latitude:
Longitude:
EPA Id:
Owner: CONTESE 19270329 STATE RESPONSE BACKLOG 11/15/2010 300990 33.9428821954483 -118.371275 Not reported Not reported

TC3139641.1s Page 199 of 351

MAP FINDINGS Map ID Direction Distance Distance (ft.)Site

EPA ID Number TETRA GRAPHICS SITE (Continued) S106568702

Future Document Type: Future Due Date: Schedule Area Name: Schedule Sub Area Name: Schedule Document Type: Schedule Due Date: Schedule Revised Date:

ENVIROSTOR:
Site Type
Site Type
Site Type
Site Type Detailed:
Acres:
NPL:
Regulatory Agencies:
Lead Agency:
Program Manager:
Supervisor:
Division Branch:
Facility ID:
Site Code:
Assembly:
Senate:
Special Program:
Status:
Status:
Status Date:
Status Status
Status:
Status State Response
State Response or NPL
0.01
NO
SMBRP
SMBRP
DANIEL ZOGAIB Greg Holmes Cleanup Cypress 19270329 300990

Not reported Backlog 2010-11-15 00:00:00 Status Date:
Restricted Use:
Site Mgmt. Req.:
Funding:
Latitude:
Longitude:
APN:
Past Use:
Potential COC:
Confirmed COC:
Potential Description:
Alias Name:
Alias Type:
Alias Name:
Alias Type: NO NONE SPECIFIED Not reported 33.942882195448298 33.94/2882195448298
-118.371275
NOME SPECIFIED
ABOVE GROUND STORAGE TANKS, MACHINE SHOP
1003, 10198
NOME SPECIFED
OTH, STORAGE TANKS, MACHINE SHOP
1003, 10198
AND ASSECTION OF TANKS, M

PRINT IMAS IERS
Alternate Name
TROY FURNITURE COMPANY
Alternate Name
300990
Project Code (Site Code)
19270329
Envirostor ID Number Alias Type: Alias Name Alias Type: Completed Info: Completed Area Name: Completed Sub Area Name: Completed Document Type:

Completed Date: Comments: 1998-03-11 00:00:00

Future Area Name: Future Sub Area Name: Future Document Type: Future Due Date: Schedule Area Name: Schedule Sub Area Name: Not reported Not reported Not reported Not reported Not reported Not reported

MAP FINDINGS Map ID EDR ID Numbe Distance (ft.)Site Database(s) EPA ID Number TETRA GRAPHICS SITE (Continued)

Schedule Document Type: Not reported Schedule Due Date: Not reported Schedule Revised Date: Not reported

LAX FUEL 6900 WORLD WY W WESTCHESTER, CA 90045 74 LUST \$104891043 SLIC N/A

Not reported

5/13/1987

2/13/1998 Not reported

10341.950216908443267151511886

LUST REG 4: 4 04 Los Angeles 900450170 Remedial action (cleanup) Underway

UST REG 4:
Region:
Regional Board:
Country:
facid:
Substance:
Substance:
Substance Quantity:
Local Case No:
Case Type:
Abatement Method Used at
Global ID:
Staff:
Local Agency:
Cross Street: 1 Not reported Not reported Groundwater at the Site: T0603701043 Not reported SLC 19050 PERSUING

PERSHING Not reported 5/13/1987 Cross Street: Enforcement Type: Date Leak Discovered: Date Leak First Reported:

Date Leak Francerson.

John Leak Francerson.

John Leak Francerson.

John Leak Francerson.

John Leak Stopped.

John Leak Stopped.

John Leak Stopped.

John Leak Stopped.

John Leak Discovered.

How Leak Discovered.

How Leak Discovered.

How Leak Discovered.

How Leak Stopped.

John L

Not reported Approx. Dist To Production Well (ft):
Source of Cleanup Funding:
Proliminary Site Assessment Workplan Sut Preliminary Site Assessment Began:
Pollution Characterization Began:
Remediation Plan Submitted:
Remediation Monitoring Began:
Enforcement Action Date:
Historical Max MTBE Date:
Historical Max MTBE Cone in Groundwater:
Hist Max MTBE Cone in Soil:
Hist Max MTBE Cone in Soil:
Significant Interim Remedial Action Taken:
GWI Qualifier:
Not reported
Organization: Not reported 10341.950210 Tank : Not reported Not reported 7/14/1988 Not reported 2/13/1998 Not reported Not reported Not reported 1/1/1965

Not reported
Not reported
Not reported
Not reported
Not reported
AIRCRAFT SERVICE
PO BOX 92529, LOS ANGELES, CA 90009 Organization: Owner Contact:

TC3139641.1s Page 202 of 351

MAP FINDINGS Map ID Direction EDR ID Numbe Distance (ft.)Site Database(s) EPA ID Number

> AMERICAN AIRLINES INC (EIS USE (Continued) S10457468 Surrounding Area: Estimated Temperature:

Not reported Not reported Not reported Not reported Not reported Not reported Property Management: Special Studies 1: Special Studies 2: Special Studies 3: Jorde victor ported Not reported Special Studies 5: Not reported Note Than Two Substances Involved?: P. Resp Agry Personel # Of Decontaminated: Not reported More Than Two Substances Involved?: P. Responding Agency Personel # Of Injuries: Not Responding Agency Personel # Of Falailles: Not Others Number Of Injuries: Not Not reported Note Number Of Injuries: Not Responding Agency Personel # Of Falailles: Not Vehicle Makelyear: Not reported Vehicle Leones Number: Not reported Vehicle Leones Number: Not reported Vehicle State: Not reported Vehicle State: Not Reported Number: CANDOT/PUC/Ir/m. Not reported Not reported

Company Name: Reporting Officer Name/ID: Report Date: Report Date: Comments: Facility Telephone: Waterway Involved: Waterway: Spill Site: Cleanup By: Containment: What Happened: Type: Measure: Other: Not reported YES STORM DRAIN TO CONTAINMENT FIELD

Not reported AMERICAN AIRLINES

Measure:
Other:
Date/Time:
Year:
Agency:
Incident Date:
Admin Agency:
Amount:
Contained:
Site Type:
F Date: Not reported 400-600 GALS YES AIRPORT Not reported JET FUEL "a Not reported E Date: Substance: Quantity Rel BBLS: Cups: CUFT: Not reported Not reported Not reported Not reported Not reported

TC3139641.1s Page 204 of 351

MAP FINDINGS Map ID Direction EDR ID Number Database(s) EPA ID Number LAX FUEL (Continued) S104891043

Program: Lat/Long: Local Agency Staff: Beneficial Use:

SLIC
33.944248 / 1
PEI
Not reported
LOPHIGH - KNOWN HEALTH/SAFETY/ENVIRONMENTAL IMPACT
Not reported
Not reported Priority: Cleanup Fund Id: Suspended:

Assigned Name: Summary:

Not reported SAME SITE REFER TO SLIC #303A-LAXFUEL-BFSF

SLIC:
Region:
Facility Status:
Status Date:
Global Id:
Lead Agency:
Lead Agency Case Number:
Latitude: STATE Open - Remediation 1998-02-13 00:00:00 T0603701043 LOS ANGELES RWQCB (REGION 4)

LOS ANGELES RWQCB (
Not reported
3.944248
-118.4001617
Cleanup Program Site
SLC
LOS ANGELES, CITY OF Lead Agency Case Numb Latitude: Longitude: Case Type: Case Worker: Local Agency: RB Case Number: File Location: Potential Media Affected:

900450170 Not reported Aquifer used for drinking water supply

Potential Contaminants of Concern: Aviation
Site History: Not reported

Click here to access the California GeoTracker records for this facility

74 LAX FUEL CORP HIST CORTESE \$101297379 6900 WORLD LOS ANGELES, CA 90045

CORTESE:

CORTESE 19 LTNKA Region: Facility County Code: Reg By: Reg Id: 900450170

AMERICAN AIRLINES INC (EIS USE 7000 WORLD WAY WEST LOS ANGELES, CA 90009 75 CHMIRS \$104574681

CHMIRS:
OES Incident Number:
OES notification:
OES Date:
OES Time:
Incident Date: 010606 010606 Not reported 10/23/1995 07:14:52 AM Not reported Not reported Not reported Not reported Not reported Not reported Incident Date:
Date Completed:
Property Use:
Agency Id Number:
Agency Incident Number:
Time Notified:
Time Completed: Not reported

MAP FINDINGS Map ID Direction Distance Distance (ft.)Site EDR ID Number Database(s)

EPA ID Number AMERICAN AIRLINES INC (EIS USE (Continued) S104574681

Tons: Unknown: Evacuations Evacuations: Number of Injuries: Number of Fatalities: Description:

NO DURING THE CHANGING OF A FUEL PUMP A CHECK VALVE WAS NOT CLOSED ALLOWING THE RELEASE.

98-4936 11/2/199810-17:30 AM Not reported OES Incident Number:

OES Incident Number:
OES notification:
OES Date:
OES Time:
Incident Date:
Date Completed:
Property Use:
Agency Ind Number:
Agency Ind Number:
Time Notified:
Time Completed:
Time Completed:
Property Use:
Agency Indigent Number:
Time Notified:
Time Completed:
Settingent Temporature:
Property Management:
Special Studies 2:
Special Studies 3:
Special Studies 3:
Special Studies 5: Not reported Not reported Not reported Not reported

Special Studies 4: Not reported Special Studies 5: Not reported Special Studies 5: Not reported Special Studies 6: Not reported Special Studies 6: Not reported More Than Two Substances Involved?*: Not reported Resp Agnoy Personel # Of Decontaminated: Not reported Responding Agency Personel # Of Fatalities. Not reported Others Number Of Decontaminated: Not reported Others Number Of Injuries: Not reported Number Of Injuries: Not reported Number Of Injuries: Not reported Number

Vehicle Make/year: Vehicle License Number: Vehicle State: Vehicle Id Number: CA/DOT/PUC/ICC Number: Not reported No reported No Not reported Not reported Company Name: Reporting Officer Name/ID: Report Date: Comments: Facility Telephone: Waterway Involved Waterway: Spill Site:

Spill Site: Cleanup By: Containment: What Happened Type: Measure: Not reported Undetermined Not reported 1998 American Airlines Other: Date/Time: Year: Agency:

TC3139641.1s Page 203 of 351 TC3139641.1s Page 205 of 351

EDR ID Numbe

Database(s) EPA ID Number

TC3139641.1s Page 208 of 351

Region s.

Regional Board: 04
Regional Board: 04
Regional Board: 104
Regional Board: 900450825
Status: Leak being confirmed
Substance: Gasoline
Substance: Gasoline
Substance: Gasoline
Substance: Soline
Substance: Soline
Abatement Method Used at the Site: Not reported
Case Type: Soli
Abatement Method Used at the Site: Not reported
Case Type: Soline
Abatement Method Used at the Site: Not reported
Gasol ID: Not reported
Staff: UNK
Local gency: FERSHING
Concepted: Staff: UNK
Local gency: FERSHING
Enforcement Type: Not reported
Date Leak First Reported: Not reported
Date Leak Stopend: 1026/1991
Date Leak Stopend: 1026/1991
Date Leak Stopend: 1026/1991
Date Leak Stopend: 1026/1991
Date Leak Stopend: Tank Closure
How Leak Discovered: Tank Closure
How Leak Sispend: Not reported
Cause of Leak: Other Cause
Leak Source: Piping
Operator: OLD ASENO WAS 102891-01
Well Namer: Not reported
Approx. Diet To Production Well (ft): 10341-950216908443267151511886
Polition Characterization Began: Not reported
Pelliminary Site Assessment Workplan Submitted: Not reported
Pelliminary Site Assessment Segan: Not reported
Remedial Action Underway: Not reported

MAP FINDINGS

Map ID Direction Distance

Distance (ft.)Site

AMERICAN A/L (Continued)

LUST REG 4:

MAP FINDINGS Map ID Direction Distance Distance (ft.)Site EDR ID Number Database(s) EPA ID Number AMERICAN A/L 7000 WORLD WY W WESTCHESTER, CA 90045 LUST S106517245 75 UST:

Region: STATE

Global id: T0603701078

Latitude: 33.94428

Largude: 1.1

Longlude: UST Cleaning

Status: Completed: LUST: STATE T0603701078 33.944248 -118.4001617 LUST Cleanup Site Completed - Case Closed 2008-11-12 00:00:00 LOS ANGELES, CITY OF BC LOS ANGELES, CITY OF Click here to access the California GeoTracker records for this facility Click field to access

LUST:
Global Id:
Contact Type:
Contact Name:
Organization Name:
Address:
City: T0603701078 Regional Board Caseworker YUE RONG YUE RONG
LOS ANGELES RWQCB (REGION 4)
320 W. 4TH ST., SUITE 200
Los Angeles
yrong@waterboards.ca.gov
Not reported City: Email: Phone Number: T0603701078
Local Agency Caseworker
BRAXTON CLARK
LOS ANGELES, CITY OF
221 N FIGUEROA ST, STE 1500
LOS ANGELES
Not reported Global Id: Contact Type: Contact Name: Organization Name: Address: City: Email: Phone Number: T0603701078 1950-01-01 00:00:00 Leak Stopped Date: Action: Global Id: T0603701078 Action Type: Date: Action: Other 1950-01-01 00:00:00 Leak Discovery Global Id-T0603701078 Action Type: Date: Action: Other 1950-01-01 00:00:00 Leak Reported

MAP FINDINGS Map ID Direction Distance Distance (ft.)Site EDR ID Number Database(s) EPA ID Number AMERICAN A/L (Continued) S106517245 Assigned Name: Summary: 75 CHMIRS S109040466 N/A 7000 WORLD WAY WEST LOS ANGELES AIRPORT LOS ANGELES, CA CHMIRS:

OES Incidert Number:

OES 1 micro April 1 micro April 1 micro April 1 micro April 2 micro A Not reported Vehicle Id Number: CA/DOT/PUC/ICC Number: Company Name: Reporting Officer Name/ID: Report Date: Report Date:
Comments:
Facility Telephone:
Waterway Involved:
Waterway:
Spill Site:
Cleanup By:
Containment:
What Happened:
Type:
Measure:
Other:
Date/Time:
Year:
Anency: Not reported
Not reported
Not reported
Not reported
Storm Drain / Pacific Ocean
Not reported
Unknown
Not reported
Not reported
Not reported
Not reported
Not reported Agency: Incident Date: Los Angeles City Fire Dept 6/2/2006 12:00:00 AM TC3139641.1s Page 209 of 351

TC3139641.1s Page 207 of 351

TC3139641.1s Page 206 of 351

MAP FINDINGS Map ID EDR ID Number Distance (ft.)Site Database(s) EPA ID Number (Continued) Admin Agency: Amount: Contained: Site Type: E Date: Substance: Los Angeles City Fire Department Not reported No Airport Not reported Jet Fuel Quantity Released: BBLS: Cups: CUFT: Not reported CUFT:
Gallons:
Grams:
Pounds:
Liters:
Ounces:
Pints:
Quarts:
Sheen:
Tons:
Unknown:
Evacuations:
Number of Injuries:
Number of Fatalities
Description: 0.000000 Substance is being released from an aircraft due to a fire. Caller states fire is out. Caller states substance is releasing into a storr WORLDWIDE FLIGHT SERVICES 7000 WORLD WY W LOS ANGELES, CA 75 LUST \$109117773 STATE T0603736969 33.939985 -118.421341 LUST Cleanup Site Open - Site Assessment 1993-07-29 00:00:00 LOS ANGELES, CITY OF WR LUST: UST:
Region:
Global Id:
Latitude:
Longitude:
Case Type:
Status:
Status Date:
Lead Agency:
Case Worker: Case Worker: WR
Local Agency: LOS ANGEL!
RB Case Number: Not reported
LOC Case Number: Not reported
LOC Case Number: Not reported
Potential Media Affect: Soil
Site History: Not reported
Not reported
Not reported
Not reported
Not reported LOS ANGELES, CITY OF Click here to access the California GeoTracker records for this facility: LUST:
Global Id:
Contact Type:
Contact Name:
Organization Name:
Address:
City: T0603736969 Regional Board Caseworker YUE RONG LOS ANGELES RWQCB (REGION 4) 320 W. 4TH ST., SUITE 200 Los Angeles

TC3139641.1s Page 210 of 351

58

Map ID
Distance (It,Site)

(Continued)

(Continued)

(Continued)

Property Use:
Agency of Number:
Not reported
Agency of Number:
Not reported
Surrounding Area:
Surrounding Area:
Surrounding Area:
Special Studies 2:
Not reported
Special Studies 3:
Not reported
Special Studies 4:
Not reported
Special Studies 3:
Not reported
Others Number Of Exatilities:
Varicial Maleywar:
Not reported
Varicial Maleywar:
Not reported
Varicial Maleywar:
Not reported
Varicial Maleywar:
Not reported
Special Studies 3:
Not reported
Special Studies 3:
Not reported
Special Studies 3:
Not reported
Varicial Maleywar:
Not reported
Special Studies 3:
Not repor

MAP FINDINGS Map ID Direction EDR ID Number Database(s) EPA ID Number WORLDWIDE FLIGHT SERVICES (Continued) S109117773 yrong@waterboards.ca.gov Not reported Email: Phone Number: Global Id: Contact Type: Contact Name: Organization Name: Address: T0603736969 Local Agency Caseworker TBD LOS ANGELES, CITY OF 200 N. MAIN ST. RM. 970 LOS ANGELES City: Email: Phone Number: Not reported 2139783722 LUST: JST: Global Id: Action Type: Date: Action: Other 1950-01-01 00:00:00 Leak Discovery Global Id: Action Type: Date: Action: Other 1950-01-01 00:00:00 Leak Reported 7001 WORLD WAY WEST 7001 WORLD WAY WEST LOS ANGELES, CA 90009 ERNS 92256483 $\underline{\text{Click this hyperlink}} \text{ while viewing on your computer to access additional ERNS detail in the EDR Site Report.}$ 7001 WORLD WAY WEST 7001 WORLD WAY WEST LOS ANGELES, CA 90009 75 ERNS 92256837 N/A Click this hyperlink while viewing on your computer to access additional ERNS detail in the EDR Site Report. 75 CHMIRS \$105665975 LAX, TWA MAINTENANCE BASE, 7001 WORLD WAY WEST LOS ANGELES, CA 90045 CHMIRS: HMIRS:
OES Incident Number:
OES notification:
OES Date:
OES Time:
Incident Date:
Date Completed: 00-3854 8/27/200005:45:00 AM Not reported Not reported Not reported Not reported TC3139641.1s Page 211 of 351

MAP FINDINGS Map ID Direction Distance Distance (ft.)Site EDR ID Number Database(s) EPA ID Number S105665975 (Continued) Liters: Ounces: Pints: Quarts: Quarts:
Sheen:
Tons:
Unknown:
Evacuations:
Number of Injuries:
Number of Fatalitie
Description: Overflowed while refueling a ground power unit. 7001 WORLD WAY WEST 7001 WORLD WAY WEST LOS ANGELES, CA 75 ERNS 92256466 Click this hyperlink while viewing on your computer to access additional ERNS detail in the EDR Site Report. 7001 WORLD WAY WEST (IN HANGER) 75 ERNS 92256858 7001 WORLD WAY WEST (IN HANGER) LOS ANGELES, CA 90045 Click this hyperlink while viewing on your computer to access additional ERNS detail in the EDR Site Report. LAXFUEL - DFSF 7265 W. WORLD WY LOS ANGELES, CA 90293 SLIC: Region: Facility Status: Status Date: Global Id: STATE Completed - Case Closed 1997-11-08 00:00:00 SLT43202200 LOS ANGELES RWQCB (REGION 4) Global Id:
Lead Agency
Lead Agency
Lead Agency
Lead Agency
Lead Reserve
Longitude:
Case Type:
Case Worker:
Local Agency:
RB Case Number:
File Location:
Potential Media Affected:
Potential Contaminants of Concern:
Site History: Not reported
33.9416443
-118.4245134
Cleanup Program Site
JA
Not reported
0303B
Not reported Click here to access the California GeoTracker records for this facility: TC3139641.1s Page 213 of 351

EDR ID Numbe

Database(s) EPA ID Number

MAP FINDINGS Map ID EDR ID Number Distance (ft.)Site Database(s) EPA ID Number

LAX FUEL-DFSF 7265 WORLD WY W WESTCHESTER, CA 90045

LUST REG 4: USI REG 4: Region: Regional Board: County: facid: Status: Substance: Substance Quantity: 4
04
Los Angeles
900450198
Case Closed
Gasoline
Not reported
Groundwater
the Site:
170603701045
Not reported
SLC
19050
Not reported
Not reported
Not reported
Not reported Substance:

Substance:

Case Ungest
Local Case No:
Case Type:
Groundwater
Abatement Method Used at the Site:
Global ID:
Side:
Side: 6/11/1992 10341.950216908443267151511886 UNK Not reported Not reported Not reported 6/11/1992 Historical Max MTBE Date:
Hist Max MTBE Cone in Groundwater:
Hist Max MTBE Cone in Soil:
Significant Interim Remedial Action Taken:
GW Qualifier: Not reported
Organization: Not reported
Organization: Not reported
Organization: Not reported
Responsible Party: BLANK RP
RP Address: Not reported
Program:
Local Agency Staff: PEJ
Beneficial Use: Not reported
Priority: Not reported
Not reported

7265 WORLD WAY WEST LAX (LA AIRPORT) FUEL FACILITY #7 LOS ANGELES, CA 90009

Map ID Direction Distance

MAP FINDINGS

7265 WORLD WAY WEST LAX (LA AIRPORT) F
LOS ANGELES, CA 90009
CHMIRS:
OES Incident Number:
OES notification:
OES notification:
OES ontification:
OES ontification:
OES ontification:
OES ontification:
OES Time
OES Date:
OES Time
OES Date:
OES Time
OES Date:
OES Time
OES Date:
OE Not reported Not reported Not reported Not reported Not reported Not reported Not reported

Not reported aircraft service Not reported 1994 aircraft service international 1730/18septi Cleanup By: Containment: What Happened: Type: Measure:

Measure:
Other:
Date/Time:
Year:
Agency:
Incident Date:
Admin Agency:
Amount:
Contained:
Site Type: OTHER

TC3139641.1s Page 216 of 351

EDR ID Number

EPA ID Number

S106389842

TC3139641.1s Page 214 of 351

S102432556

TC3139641.1s Page 215 of 351

MAP FINDINGS Map ID Direction EDR ID Number Database(s) EPA ID Number

LAX FUEL-DFSF (Continued)

Cleanup Fund Id: Suspended: Assigned Name: Summary: Not reported Not reported Not reported REFER TO SLIC #303B

STATE Region.
Facility Status:
Status Date:
Global Id:
Lead Agency:
Lead Agency Case Number: Completed - Case Closed 1997-11-07 00:00:00 T0603701045 T0603701045 LOS ANGELES RWQCB (REGION 4) Not reported 33.944248 -118.4001617 Cleanup Program Site SLC Latitude: Longitude: Case Type: Case Worker:

Case Worker: SLC LOS ANGELES, CITY OF RB Case Number: 900450198 File Location. Not reported Potential Media Affected: Aquifer used for drinking water supply Potential Contaminants of Concern: Gasoline Not reported

Click here to access the California GeoTracker records for this facility

LAXFUEL - BFSF 7265 WORLD LOS ANGELES, CA 90293

SLIC: Region: Facility Status: SLIC: Remediati 0303A TPH Jenny Au Substance: Staff:

LAX FUEL-DFSF 7265 WORLD LOS ANGELES, CA 90045 HIST CORTESE \$102002382 SLIC N/A 75

CORTESE:

CORTESE 19 LTNKA 900450198

 Region:
 4

 Facility Status:
 No further action required

 SLIC:
 0303B

 Substance:
 TPH

 Staff:
 Jenny Au

MAP FINDINGS Map ID Direction Distance Distance (ft.)Site (Continued) Not reported jet fuel jet-a Not reported Not reported Not reported Not reported Not reported Quantity Released: BBLS: Cups: CUFT: Gallons

Gallons:
Grams:
Pounds:
Liters:
Ounces:
Pints:
Quarts:
Sheen:
Tons:
Evacuations:
Number of Injuries:
Number of Fatalities:
Description: Not reported NO NO NO rubber gasket blew out of the filter vessel causing about 15 gals to spray across ground, rest of spill stayed on concrete

76 LUST U001560433 N/A

LAX DAY STORAGE 6950 WORLD WAY W LOS ANGELES, CA 90009

CASE WAY W
LUST: Region:
Global Id:
Latitude:
Longitude:
Case Type:
Status:
Status Date:
Lead Agency:
Case Worker:
Local Agency:
RB Case Number:
File Location:
Totential Marker:
Totential Mark STATE STATE
T0603701080
33.9417477
-118.4222452
LUST Cleanup Site
Completed - Case Closed
2000-09-28 00:00:00
LOS ANGELES RWQCB (REGION 4)
DMR

LOS ANGELES RWQCB (I DMB LOS ANGELES, CITY OF 900450843 Not reported Not reported Soil Aviation Not reported File Location:
Potential Media Affect
Potential Contaminant
Site History: nants of Concern:

LUST:

UST:
Global Id:
Contact Type:
Contact Name:
Organization Name:
Address:

LUNGATO180 Regional Board Caseworker DAVID M. BJOSTAD LOS ANGELES RWOCB (REGION 4) 320 W. 4th Street, Suite 200 Los Angeles Not reported Not reported T0603701080

Phone Number: Global Id: Contact Type: T0603701080 Local Agency Caseworker

TC3139641.1s Page 217 of 351

LAX DAY STORAGE (Continued)

Contact Name:
Organization Name:
Address:
City:
Email:
Phone Number: ELOY LUNA
LOS ANGELES, CITY OF
200 North Main Street, Suite 1780
LOS ANGELES
eloy.luna@lacity.org
Not reported ELOY LUNA

LUST: Global Id: Action Type: Date: Action: T0603701080 Other 1950-01-01 00:00:00 Leak Stopped Global Id: Action Type: Date: Action: T0603701080 Other 1950-01-01 00:00:00 Leak Discovery

T0603701080 Action Type 1950-01-01 00:00:00 Leak Reported Date: Action:

LUST REG 4: UST REG 4:
Region:
Regional Board:
County:
facid:
Status:
Substance:
Substance Quantity:
Local Case No:
Case Type:
Abatement Method I
Global ID:
W Clabel ID: Los Angeles 900450643 Case Closed Jet Fuel Not reported Not reported

No Action Required

Soil the Site: T0603701080 Global ID: W Global ID: Staff: Local Agency: Cross Street: Enforcement Type: Date Leak Discovered: T060370108 Not reported TCS 19050 Not reported Not reported 10/15/1983

Date Leak Discovened: 10/15/1983
Date Leak First Reported:
Date Leak Record Entered: Not reported
Date Leak Record Entered: Not reported
Date Leak Record Entered: 10/15/1983
Date Case Last Changed on Database:
Date the Case was Closed:
Date the Case was Closed:
How Leak Stopped: OM Not reported
Cause of Leak: UNK
Cause of Leak: UNK
Water Stopped: Not reported
Water System: Not reported OM Not reported UNK Other Source Not reported Not reported Not reported Well Name: Not report Approx. Dist To Production Well (ft):

6/14/1999

2/16/2001 9/28/2000

14303.204536211447752787690514

TC3139641.1s Page 218 of 351

U001560433

MAP FINDINGS Map ID Direction EDR ID Numbe Distance (ft.)Site Database(s) EPA ID Number

HUGHES AIRCRAFT ARPT SITE (Continued)

Assembly: Senate: Special Program: Status: Status Date: Restricted Use:

28
* RCRA 3012 - Past Haz Waste Disp Inven Site Refer: Other Agency
1984-05-01 00:00:00
NO

Restricted Use: Site Mgmt. Req.: Funding: Latitude: Longitude: APN: Past Use: Potential COC: Confirmed COC: Confirmed COC: Alias Name: Alias Type: Alias Name: Alias Type: Alias Name: Alias Type: NO NONE SPECIFIED Not reported 33.941330549354198 -118.37350952929

-118.37350952929
4129035002
NONE SPECIFIED
10061, 10197, 10198, 30108
NONE SPECIFIED
4129035002
APN
CAD071917462
EPA Identification Number 19360516 Envirostor ID Number

Completed Info: Completed Area Name: Completed Sub Area Name: PRO JECT WIDE

PROJECT WIDE Not reported Preliminary Assessment Report 1984-05-01 00:00:00 PRELIM ASSESS DONE RCRA 3012 Completed Document Type: Completed Date: Comments:

Completed Area Name: Completed Sub Area Name: Completed Document Type: Completed Date: Comments: PROJECT WIDE * Discovery 1983-09-26 00:00:00 FACILITY IDENTIFIED ID FROM ERRIS

Future Area Name:
Future Sub Area Name:
Future Document Type:
Future Due Date:
Schedule Area Name:
Schedule Sub Area Name:
Schedule Document Type:
Schedule Due Date:
Schedule Revised Date: Not reported Not reported

NATIONAL TECHNICAL SYSTEMS 5320 104TH STREET LOS ANGELES, CA 90045 77

LUST:
Region:
Global Id:
Latitude:
Longitude:
Case Type:
Status:
Status Date:
Lead Agency: STATE T10000001112 33.9418704 -118.256485 LUST Cleanup Site Open - Inactive 2009-05-14 00:00:00 LOS ANGELES, CITY OF

TC3139641.1s Page 220 of 351

S109604538

LUST \$109604538 N/A

MAP FINDINGS

Map ID Direction EDR ID Number Database(s) EPA ID Number

LAX DAY STORAGE (Continued)

DAY STOKAGE (Unlimited)
Source of Cleanup Funding:
Preliminary Site Assessment Workplan Submitted:
Preliminary Site Assessment Began:
Pollution Characterization Began:
Remediation Plan Submitted:
Remedial Action Underway:
Post Remedial Action Monitoring Began: Not reported Not reported 6/14/1999 Not reported Not reported Not reported Post Remedial Action Monitoring Began:
Enforcement Action Date:
Historical Max MTBE Date:
Historical Max MTBE Date:
Hist Max MTBE Cone in Groundwater:
Hist Max MTBE Cone in Soil:
Significant Interim Remedial Action Taken:
GW Qualifier:

Variety of the Cone in Soil:
Significant Interim Remedial Action Taken:
GW Qualifier:

Variety of the Cone in Con Not reported 1/1/1965 10 Not reported

Not reported
Not reported
Not reported
Not reported
ARCO PRODUCTS CO
4 CENTERPOINTE DR., LA PALMA CA 90623-0166

Program: Lat/Long: Local Agency Staff: Beneficial Use: LUST 33.9425858 / -1 PEJ Not reported Priority: Cleanup Fund Id: Suspended: Assigned Name: Summary:

Not reported

Not reported

Not reported

Not reported

Propulation

Not reported

Not

ARCO DAY STORAGE FACILITY 6950 WORLD LOS ANGELES, CA 90009 HIST CORTESE \$103945740

CORTESE:

CORTESE 19 LTNKA 900450643 Region: Facility County Code: Reg By: Reg Id:

77 HUGHES AIRCRAFT ARPT SITE ENVIROSTOR 1000240978

5340 W 104TH ST LOS ANGELES, CA 90009 ENVIROSTOR:

Historical

* Historical
Not reported
NO
NONE SPECIFIED
NONE SPECIFIED Site Type: Site Type Detailed Site Type Detailed:
Acres:
NPL:
Regulatory Agencies:
Lead Agency:
Program Manager:
Supervisor:
Division Branch:
Facility ID:
Site Code: Not reported
Referred - Not Assigned
Cleanup Chatsworth
19360516
Not reported

CAD071917462

TC3139641.1s Page 219 of 351

MAP FINDINGS

Map ID Direction EDR ID Number EPA ID Number

NATIONAL TECHNICAL SYSTEMS (Continued)

Case Worker: Local Agency: RB Case Number: LOC Case Number: WR LOS ANGELES, CITY OF Not reported Not reported Not reported File Location: Not rep
Potential Media Affect: Soil
Potential Contaminants of Concern: Diesel Not reported Site History:

Click here to access the California GeoTracker records for this facility

LUST:
Global Id:
Contact Type:
Contact Name:
Organization Name:
Address:
City: T10000001112 Local Agency Caseworker TBD LOS ANGELES, CITY OF 200 N. MAIN ST. RM. 970 LOS ANGELES City: Email: Phone Number

77 5341 W 104 TH ST 5341 W 104 TH ST ERNS 2009919213 N/A

Click this hyperlink while viewing on your computer to access additional ERNS detail in the EDR Site Report.

CHMIRS \$100217955

CHMIRS: OES Incident Number

LOS ANGELES, CA 90045

78

8908815 OES notification: OES Date: OES Time: Incident Date: Not reported Not reported Not reported 12-NOV-89 Incident Date:
Date Completed:
Property Use:
Agency Id Number:
Agency Ind Number:
Agency Indident Number:
Time Notified:
Time Completed:
Surrounding Argenerature:
Property Management:
Special Studies 2:
Special Studies 3:
Special Studies 5:
Special Studies 6: 12-NOV-89 1052 1337 150 500 75 C C Not reported Not reported Not reported Not reported Not reported

TC3139641.1s Page 221 of 351

MAP FINDINGS Map ID EDR ID Numbe Direction Distance Distance (ft.)Site Database(s) EPA ID Number ontinued)

More Than Two Substances Involved?: N
Resp Agncy Personel # Of Decontaminated: 0
Responding Agency Personel # Of Injuries: 0
Others Number Of Decontaminated: 0
Others Number Of Decontaminated: 0
Others Number Of Fatalities: 0
Vehicle Matelyear: Not reported Vehicle License Number: Not reported Vehicle States: Not reported Vehicle States: Not reported

0
Not reported
12-NOV-89
12-NOV-89 Vehicle Id Number: CA/DOT/PUC/ICC Number: Company Name: Reporting Officer Name/ID: Report Date: Report Date:
Comments:
Facility Telephone:
Waterway! Involved:
Waterway:
Spill Site:
Cleanup By:
Containment:
What Happened:
Type:
Measure:
Other: Not reported
213 485-7480
Not reported
Not reported Other: Date/Time: Year: Year:
Agency:
Incident Date:
Admin Agency:
Amount:
Contained:
Site Type:
E Date:
Substance:
Quantity Releas
BBLS:
Curse: Cups: CUFT: Gallons: Grams: Pounds: Pounds: Liters: Ounces: Pints: Quarts: Sheen: Tons: Unknown: Evacuations: Number of Injuries: Number of Fatalities: Description: Not reported Not reported

TC3139641.1s Page 222 of 351

MAP FINDINGS Map ID Direction EDR ID Numbe Distance (ft.)Site Database(s) EPA ID Number S105643077 Not reported unknown type of acid Not reported Not reported Not reported Not reported E Date: Substance Quantity Released: BBLS: Cups: CUFT: Gallons: Grams: Pounds: Liters: Not reported Not reported Not reported Not reported Liters:
Ounces:
Pints:
Quarts:
Sheen:
Tons:
Unknown:
Evacuations:
Number of Injuries:
Number of Fatalities:
Description: Not reported Not reported Not reported Not reported Not reported Not reported a drum containing acid was melted during fire fighting effort and mixed with water. acid stayed in area, did not go down drain. MODERN PLATING COMPANY 5400 104TH STREET LOS ANGELES, CA 90045 79 ENVIROSTOR S110494074 ENVIROSTOR: NVIROSTOR: Site Type: Site Type Detailed: Acres: NPL: Regulatory Agencies: Lead Agency: Program Manager: Supervisor: Division Branch: Facility (1) Tiered Permit Tiered Permit 1 NO SMBRP SMBRP Not reported John Geroch Cleanup Cypre 71003768 530036 Facility ID: Site Code: Assembly: Senate: Special Program: 53 28 Not reported Special Program Status: Status Date: Restricted Use: Site Mgmt. Req.: Funding: Latitude: Longitude: APN: Active 2005-09-28 00:00:00 NO NONE SPECIFIED Not reported 33.941223800000003 33.941223800000003
-118.3718003
NONE SPECIFIED
METAL PLATING - CHROME
30022, 30027
30022, 30027
A0UI, SOIL
CAD008250383
EPA Identification Number
530036
Project Code (Site Code)
71003768 APN:
Past Use:
Potential COC:
Confirmed COC:
Potential Descript
Alias Name:
Alias Type:
Alias Type:
Alias Type:
Alias Name:

MAP FINDINGS Map ID Direction EDR ID Number Database(s) EPA ID Number 79 CHMIRS S105643077 5400 WEST 104TH ST LOS ANGELES, CA 90045 CHMIRS: OES Incident Number: 016817

Not reported 12/5/1996 or 1:53:34 PM Not reported Not Rep OES notification: OES Date: OES Time: OES Time Incident Date: Date Completed: Date Completed: Property Use: Agency Id Number: Agency Id Number: Time Notified: Time Completed: Surrounding Area: Estimated Temperature: Special Studies 1: Special Studies 2: Special Studies 3: Special Studies 4: Special Studies 4: Special Studies 4: Special Studies 5: Special Studies 6: Special Studies 5: Specia Special Studies 5: Not reported Special Studies 5: Not reported Nore Than Two Substances Involved?: Responding Agency Fersonel 8 Of Decordaminated: Not reported Responding Agency Personel # Of Injuries: Not reported Responding Agency Personel # Of Injuries: Not reported Others Number Of Injuries: Not reported Others Number Of Injuries: Not reported Others Number Of Injuries: Not reported Not Not reported Company Name:
Reporting Officer Name/ID:
Report Date:
Comments:
Facility Telephone: Not reported YES Not reported Not reported company cree Not reported Not reported Not reported Not reported Not reported 1996 la city fd Waterway Involved: Waterway: Spill Site: Cleanup By: Containment: What Happened: Type: Measure: Measure: Other: Date/Time: Year: Agency: Incident Date: Admin Agency: Amount: Contained: Site Type: la city fd 1646 23 Nov 96 Not reported 55 gal NO IND PLT

MAP FINDINGS Map ID Direction Distance Distance (ft.)Site EDR ID Number EPA ID Number MODERN PLATING COMPANY (Continued) S110494074

Alias Type: Completed Info: Completed Area Name: Completed Sub Area Name: Completed Document Type: Completed Date: Comments: PROJECT WIDE Not reported Consent Agreement 2005-09-28 00:00:00 Not reported Completed Area Name: Completed Sub Area Name Completed Document Type: Completed Date: Comments: Not reported Other 2007-12-17 00:00:00 Not reported

PROJECT WIDE Not reported Consent Agreement 2005-09-28 00:00:00 Not reported Completed Document Type: Completed Date: Comments: Completed Area Name: Completed Sub Area Name: Completed Document Type: Completed Date: Comments: PROJECT WIDE

Completed Area Name: Completed Sub Area Name: Completed Document Type: Completed Date: Comments: PROJECT WIDE Not reported Letter - Demand 2010-03-16 00:00:00 First Collection Letter sent. PRO JECT WIDE

Completed Area Name: Completed Sub Area Name: Completed Document Type: Completed Date: Comments: Not reported Letter - Demand 2010-05-15 00:00:00 Final Collectin Request sent. Completed Area Name: Completed Sub Area Name: Completed Document Type: Completed Date: Comments: PROJECT WIDE

Not reported
Letter - Demand
2010-04-15 00:00:00
Second Collection Request sent. Completed Area Name: Completed Sub Area Name: Completed Document Type: Completed Date: Comments: PROJECT WIDE Not reported Phase 1 2006-04-07 00:00:00 Not reported

PROJECT WIDE

Completed Area Name: Completed Sub Area Name Completed Document Type: Completed Date: Comments: Not reported Supplemental Site Investigation Workplan 2006-06-13 00:00:00 Not reported

Completed Area Name PRO JECT WIDE TC3139641.1s Page 224 of 351

MODERN PLATING COMPANY (Continued)

Completed Sub Area Name: Not reported Completed Document Type: Supplemental Site Investigation Report Completed Date: 2007-06-30 00:00:00 Not reported

Future Area Name Not reported Future Sub Area Name: Future Document Type: Future Due Date: Schedule Area Name: Not reported Not reported Not reported PROJECT WIDE Schedule Area Name:
Schedule Sub Area Name:
Schedule Document Type:
Schedule Due Date:
Schedule Revised Date:
Schedule Area Name:
Schedule Sub Area Name:
Schedule Document Type:
Schedule Due Date:
Schedule Due Date:
Schedule Revised Date:
Schedule Revised Date:
Schedule Revised Date: Not reported Fact Sheets 2011-04-30 00:00:00 Not reported PROJECT WIDE

Schedule Revised Date: Schedule Area Name: Schedule Sub Area Name: Schedule Document Type: Schedule Due Date: Schedule Revised Date: Not reported PROJECT WIDE

Not reported Remedy Selection and Statement of Basis 2011-05-19 00:00:00 Not reported PROJECT WIDE

Schedule Revised Date: Schedule Area Name: Schedule Sub Area Name: Schedule Document Type: Schedule Due Date: Schedule Revised Date: Not reported CEQA - Initial Study/ Neg. Declaration 2011-04-30 00:00:00 Not reported

FANSTEEL INC 5235 104TH LOS ANGELES, CA 90045 HIST CORTESE \$104549275 SLIC N/A

CORTESE: CORTESE

Region: Facility County Code: Reg By: Reg Id: SLIC:

Region: 4
Facility Status: Site As
SLIC: 0759
Substance: VOCs
Staff: DBR

TC3139641.1s Page 226 of 351

MAP FINDINGS Map ID Direction Database(s) EPA ID Number

FANSTEEL INC (Continued)

Cleanup Fund Id: Suspended:

Assigned Name: Summary: Not reported "CONTAMINATION NOT SIGNIFICANT. NO FURTHER ACTION REQUIRED. CLOSED BY DAR

NVIROSTOR: Site Type: Site Type Detailed: Acres: NPL: Regulatory Agencie Lead Agency: Program Manager: Supervisor: Division Branch: Facility ID: Site Code: Assembly: Special Program: Status: Status Date: Restricted Use: 0 NO NONE SPECIFIED NONE SPECIFIED Not reported *Unknown Cleanup Chatsworth 80001407 Not reported 53 53 Not reported

Not reported * Inactive 2008-01-01 00:00:00 NO Restricted Use:
Site Mgmt. Req.:
Funding:
Latitude:
Longitude:
APN:
Past Use:
Potential COC:
Confirmed COC:
Potential Descript
Alias Name: NONE SPECIFIED Not reported 33.942104961937702 -118.3715915679929

-118.37159156799299
4129032012
NONE SPECIFIED
NONE SPECIFIED
NONE SPECIFIED
NONE SPECIFIED
NONE SPECIFIED
ADD SPECIFIED
ADD SPECIFIED
ADD SPECIFIED
APN
CADD50810829
EPA Identification Number
SLZ04CV2390
GOOTTacker Global ID
GOOTTacker Global ID
Enviroator ID Number Potential Des Alias Name: Alias Type: Alias Name: Alias Type: Alias Name: Alias Type: Alias Name: Alias Type:

Completed Info: PROJECT WIDE

Completed Area Name:
Completed Sub Area Name:
Completed Document Type:
Completed Date:
Comments: Not reported Preliminary Assessment Report 1991-03-08 00:00:00

Not reported Future Area Name:
Future Sub Area Name:
Future Document Type:
Future Due Date:
Schedule Area Name:
Schedule Sub Area Name:
Schedule Document Type:
Schedule Due Date:

TC3139641.1s Page 228 of 351

MAP FINDINGS Map ID Direction EDR ID Number Database(s) EPA ID Number

FANSTEEL INC 5235 W 104TH ST LOS ANGELES, CA 90045 LUST S100935114

LUST REG 4: 4 04 Los Angeles 900450016 Case Closed Solvents Not reported Not reported Soil County: Los Angeles (
acid: 900450116 (
acid: 90

Soil the Site: T0603701029 Not reported UNK 19050 Not reported Not reported Not reported

Date Leak Flat Angulured: 12/31/1986
Date Centifemation Bears. Not reported Date Leak Stopped: Not reported Date Leak Stopped: Not reported Date Leak Stopped: Not reported How Leak Discovered: Not reported How Leak Stopped: Not reported How Leak Stopped: Not reported Cause of Leak: UNK Cause of Leak: UNK Leak Source: UNK Operator: Not reported Water System: Work Indiana, Value Stopped: Not reported Approx. Dist To Producing of the Operator Cause of Leak: UNK Source of Cleanup Funding: Preliminary Site Assessment Workplan Subm Pr

Post Remedial Action Monitoring Began: Enforcement Action Date: Historical Max MTBE Date: Hist Max MTBE Conc in Groundwater: Histoncal Marx in rob. usw.
Hist Max MTBE Conc in Groundwater:
Hist Max MTBE Conc in Solt.
Significant Interim Remedial Action Taken:
GW Qualifier: Not reported
Organization: Not reported
Organization: Not reported
Organization: Not reported
Responsible Party: BLANK RP
RP Address: Not reported
Program:
LUST
Lucial Agency Staff: PEJ
Beneficial Use: Not reported
Priority: Not reported

Not reported

11/18/1983

3215.1703751082908638634822552 UNK

Not reported Not reported

TC3139641.1s Page 227 of 351

MAP FINDINGS Map ID Direction Distance Distance (ft.)Site

EDR ID Number Database(s) EPA ID Number S100935114

FANSTEEL INC (Continued)

LYNDEN AIR FREIGHT INC (SAME AS FANSTEEL SITE, SL2042E1534 5235 WEST 104TH ST LOS ANGELES, CA 90045

SLIC:

STATE
Open - Inactive
2000-08-01 00:00:00
SL204CV2380
LOS ANGELES RWOCB (REGION 4)
CAD050910829, 80001407
3-3.944228
-118.248145 | Global Id: | SL204CV238 | Lead Agency: Lead Agency: Los Al AlgeLt Lead Agency: Case Number: LoS ANGELT Lead Agency: Case Number: CAD0568108 | 33.944228 | Longitude: -118.248145 | Cleanup Prog. Case Worker: PGN | Cleanup Prog. Case Worker: PGN | Cleanup Prog. PGN | Cleanup Prog. PGN | Cleanup Prog. PGN | Cleanup Prog. PGN | Not reported RB Case Number: PGN | Not reported Not reported Not reported Site History: Not reported Not reported Site History: Not reported Not r Cleanup Program Site PGN Not reported 0964

Click here to access the California GeoTracker records for this facility:

STATE
Open - Site Assessment
1998-03-02-00:00:00
12:042E153
LOS ANGELES RWCCB (REGION 4)
Not reported
33.4422808821334
118.37456504101 Region: Facility Status: Status Date: Global Id: Lead Agency: Lead Agency Case Number: Latitude: Latitude: 33.94236088 Longitude: 118.371655 Case Type: Cleanup Pro; Sae Vorker: SR Local Agency: Not reported RB Case Number: 0759 SR Potential Media Affected: Not reported Potential Media Affected: Not reported Stell History: Not reported Not -118.37165594101 Cleanup Program Site SR Not reported

Click here to access the California GeoTracker records for this facility:

FANSTEEL PRECISION SHEET METAL 80

CORRACTS:

EPA ID: EPA Region: Area Name: CAD050810829 09 ENTIRE FACILITY Area Name: Actual Date:

03/08/1991
CA075LO - CA Prioritization, Facility or area was assigned a low

TC3139641.1s Page 229 of 351

CORRACTS 1000388383 CAD050810829

MAP FINDINGS Map ID EDR ID Numbe Distance (ft.)Site Database(s) EPA ID Number FANSTEEL PRECISION SHEET METAL (Continued) corrective action priority 33991 336413 5220 W. 104 TH STREET 80 ERNS 90167377 5220 W. 104 TH STREET LOS ANGELES, CA N/A Click this hyperlink while viewing on your computer to access additional ERNS detail in the EDR Site Report. PRO-TECH DESIGN & MFG INC CHMIRS \$100219786 5220 WEST 104TH STREET LOS ANGELES, CA 90045 CHMIRS:
OES Incident Number:
OES notification:
OES Date:
OES Time: 9010598 Not reported Not reported Not reported OES Time:
Incident Date:
Date Completed:
Property Use:
Agency Id Number:
Agency Indent Number:
Agency Indent Number:
Time Notified:
Time Completed:
Surrounding Area:
Estimated Temperature:
Property Management:
Special Studies 2:
Special Studies 3:
Special Studies 3:
Special Studies 4:
Special Studies 5: 28-APR-90
28-APR-90
600
19105
726
1852
2352
600
65
P
Not reported
Not reported
Not reported
Not reported
Not reported
volved?:
contaminated: Spécial Studies 4: Not reported
Spécial Studies 4: Not reported
Spécial Studies 6: Not reported
Spécial Studies 6: Not reported
Spécial Studies 6: Not reported
More Than Two Substances Involved?:
Resp Agny Personal # CO Decontaminated: 5
Responding Agency Personal # O' Flatatilies: 0
Others Number O' Injuries: 0
Others Number Not Personal # O' Injuries: 0
Others Number O' Injuries: 0
Others Number Not Personal # O' Injuries: 0
Others Number Number: Not reported
Vehicle State: Not reported
Vehicle State: Not reported
Vehicle Injuries: Not reported
Vehicle State: Not reported

MAP FINDINGS Map ID Direction EDR ID Number Distance (ft.)Site Database(s) EPA ID Number 9900 LAX FUEL RD
LOS ANGELES, CA 90009
CHMIRS:
OES Incident Number:
OES Date:
Not reported
Incident Date:
Incide 9900 LAX FUEL RD LOS ANGELES, CA 90009 Not reported Reporting Party Not reported Cleanup By: Containment: What Happened: Type: Measure: Measure:
Other:
Date/Time:
Year:
Agency:
Incident Date:
Admin Agency:
Amount:
Contained:
Site Type: Airport TC3139641.1s Page 232 of 351

MAP FINDINGS Map ID Direction EDR ID Number EPA ID Number PRO-TECH DESIGN & MFG INC (Continued) S100219786 Comments: Facility Telephone: Waterway Involved: Waterway: Spill Site: Cleanup By: Containment: Y 213 485-6003 Creating 57.
Containment:
What Happened:
Type:
Measure:
Other:
Agency:
Incident Date:
Admin Agency:
Admin Agency:
Contained:
Site Type:
E Date:
Substance:
Quantity Release Quantity Released Not reported Not reported Not reported Not reported BBLS: Cups: CUFT: Gallons: Gallons:
Grams:
Pounds:
Liters:
Ounces:
Pints:
Quarts:
Sheen:
Tons:
Unknown:
Evacuations:
Number of Injuries:
Number of Fatalities
Description: Not reported 9900 LAX FUEL ROAD 9900 LAX FUEL ROAD ERNS 2009907650 N/A LOS ANGELES, CA Click this hyperlink while viewing on your computer to access additional ERNS detail in the EDR Site Report.

MAP FINDINGS Map ID Direction Distance Distance (ft.)Site EDR ID Number EPA ID Number (Continued) S105650764 Quantity Released: BBLS: Cups: CUFT: Gallons Gallons:
Grams:
Pounds:
Liters:
Ounces:
Pints:
Quarts:
Sheen:
Tons:
Evacuations:
Number of Injuries:
Number of Fatalities:
Description: 81 9900 LAX FUEL ROAD 9900 LAX FUEL ROAD ERNS 2009914975 N/A LOS ANGELES, CA Click this hyperlink while viewing on your computer to access additional ERNS detail in the EDR Site Report. CHMIRS S110981145 N/A 81 9900 LAX FUEL RD LOA ANGELES, CA 90045 CHMIRS: OES Incident Number: 10-5038 10-5038 8/23/2010 3:59:00 PM Not reported Not reported Not reported OES notification: OES Date: OES Time: Incident Date: Incident Date:
Date Completed:
Property Use:
Agency Id Number:
Agency Indident Number:
Time Notified:
Time Completed:
Surrounding Area:
Estimated Temperature:
Special Studies 1:
Special Studies 2:
Special Studies 2:
Special Studies 4:
Special Studies 4:
Special Studies 5:
Special Studies 5: Not reported Not reported Not reported Not reported Not reported Special Studies 6: Not reported TC3139641.1s Page 233 of 351

TC3139641.1s Page 230 of 351



64

More Than Two Substances Involved?:

More Than Two Than Two More Not reported Not Not Not reported Not Not Not reported Sal(s) Not reported 1455 Vot reported 1 Vehicle Id Number: CA/DOT/PUC/ICC Number: Company Name: Reporting Officer Name/ID: Report Date: Report Date: Comments: Facility Telephone: Waterway Involved: Waterway: Spill Site: Cleanup By: Containment: What Happened: Type: Measure: Other: Other: Date/Time: Year: Year:
Agency:
Incident Date:
Admin Agency:
Amount:
Contained:
Site Type:
E Date:
Substance:
Quantity Releas
BBLS:
Curs: 2010 LAX Fuel, ASIG 8/23/2010 Not reported Not reported Yes Not reported Not reported Not reported Jet Fuel JP-8 50 Not reported Not reported Not reported Not reported Not reported Not reported Cups: CUFT: Gallons: Grams: Pounds: Pounds: Liters: Ounces: Pints: Quarts: Sheen: Tons: Unknown: Evacuations: Number of Injuries: Number of Fatalities: Description: Not reported Caller stated that there was a release of up to 50 gallons of jet A fuel from an off spec. containment tank. The cause was due to a faulty valve. No waterway impact. RP has contained and is cleaning up spill. Map ID Direction Distance (ft.)Site Database(s) EPA ID Number S11042108 E Date: Substance Not reported Jet Fuel JP8 Quantity Released: BBLS: Cups: CUFT: 2 Not reported Not reported Not reported CUFT:
Gallons:
Grams:
Pounds:
Liters:
Ounces:
Pints:
Quarts:
Sheen:
Tons:
Unknown:
Evacuations:
Number of Injuries:
Number of Fatalities:
Description: Not reported O Caller is reporting that jet a discharged from a filter vent due to the operators changing the filter the material began to vent. As a result the material released into a concrete bermed area. OES Incident Number: '08-6795 9/17/2008 2:04:59 PM OES Date: OES Time: Incident Date Not reported Not reported Incident Date:
Date Completed:
Property Use:
Agency Id Number:
Agency Incident Number:
Time Notified:
Time Completed:
Surrounding Area:
Estimated Temperature:
Property Management:
Special Studies 1:
Special Studies 2:
Special Studies 2: Special Studies 3: Special Studies 4: Special Studies 5: Special Studies 6: Special Studies 6: Not reported More Than Two Substances Involved?*: Not reported Resp Agnor, Personel # Of Decontaminated: Not reported Responding Agency Personel # Of Injuries: Not reported Responding Agency Personel # Of Fatalities: Not reported Others Number Of Decontaminated: Not reported Others Number Of Decontaminated: Not reported Others Number Of Fatalities: Not reported Vehicle Makelyear: Not reported Vehicle License Number: Not reported Vehicle State: Not reported Vehicle International Vehicle State: Not reported Vehicle International Vehicle Internationa TC3139641.1s Page 236 of 351

MAP FINDINGS

EDR ID Numbe

MAP FINDINGS Map ID Direction EDR ID Number Database(s) EPA ID Number CHMIRS \$110421086 9900 LAXFUEL RD. LOS ANGELES, CA CHMIRS: OES Incident Number:

108–5881
81/3/2008 10-18-23 AM
Not reported
Not reported OES notification: OES Date: OES Time: OES Time Incident Date: Date Completed: Date Completed: Property Use: Agency Id Number: Agency Id Number: Time Notified: Time Completed: Surrounding Area: Estimated Temperature: Special Studies 1: Special Studies 2: Special Studies 3: Special Studies 4: Special Studies 4: Special Studies 4: Special Studies 5: Special Studies 6: Special Studies 5: Specia Special Studies 5: Not reported Special Studies 5: Not reported Nore Than Two Substances Involved?: Responding Agency Fersonel 8 Of Decordaminated: Not reported Responding Agency Personel # Of Injuries: Not reported Responding Agency Personel # Of Injuries: Not reported Others Number Of Injuries: Not reported Others Number Of Injuries: Not reported Others Number Of Injuries: Not reported Not Not reported Company Name:
Reporting Officer Name/ID:
Report Date:
Comments:
Facility Telephone: Not reported No Not reported Other Unknown Not reported Not reported Gal(s) Not reported 0945 2008 NRC 8/13/2008 Waterway Involved: Waterway: Spill Site: Cleanup By: Containment: What Happened: Type: Measure: Measure: Other: Date/Time: Year: Agency: Incident Date: Admin Agency: Amount: Contained: Site Type: Los Angeles City Fire Department Not reported Yes Not reported

MAP FINDINGS Map ID Direction Distance Distance (ft.)Site EDR ID Number EPA ID Number (Continued) S110421086 ontinued)

Report Date:
Comments:
Facility Telephone:
Waterway Involved:
Waterway:
Spill Site:
Cleanup By:
Containment:
What Happened:
Type: Not reported Not reported Not reported No Not reported Other Unknown Unknown Not reported Not reported Oal(s) Not reported 1325 2008 NRC 9/17/2008 Type: Measure: Other: Date/Time: Date/Time:
Year:
Agency:
Incident Date:
Admin Agency:
Amount:
Contained:
Site Type:
E Date:
Substance:
Quantity Relea: 9/17/2008 Los Angeles City Fire Department Not reported Yes Not reported Not reported JP 8 Jet Fuel 2 Not reported Quantity Released: BBLS: Cups: CUFT: CUFT:
Gallons:
Grams:
Pounds:
Liters:
Ounces:
Pints:
Quarts:
Sheen:
Tons:
Unknown:
Evacuations:
Number of Injuries:
Number of Fatalities:
Description: Caller is reporting a release of jet fuel from a 4500 gallon vacuum truck due to a leaking valve. 9900 LAXFUEL RD 9900 LAXFUEL RD LOS ANGELES, CA 90045 81 ERNS 2010931586 N/A

Click this hyperlink while viewing on your computer to access additional ERNS detail in the EDR Site Report.

TC3139641.1s Page 235 of 351

TC3139641.1s Page 234 of 351

MAP FINDINGS Map ID EDR ID Numbe Distance (ft.)Site Database(s) EPA ID Number 9900 LAXFUEL RD 9900 LAXFUEL RD LOS ANGELES, CA 90045 Click this hyperlink while viewing on your computer to access additional ERNS detail in the EDR Site Report. 9900 LAXFUEL RD 9900 LAXFUEL RD LOS ANGELES, CA 90045 ERNS 2009901969 N/A Click this hyperlink while viewing on your computer to access additional ERNS detail in the EDR Site Report. 9900 LAXFUEL RD 9900 LAXFUEL RD LOS ANGELES, CA 90045 ERNS 2008880461 N/A 81 Click this hyperlink while viewing on your computer to access additional ERNS detail in the EDR Site Report. LAXFUEL CORP 9900 LAXFUEL RD LOS ANGELES, CA 90045 SLIC S102807262 CHMIRS N/A SLIC: STATE
Open - Site Assessment
2002-06-30 00:00:00
S1373482451
LOS ANGELES RWOCB (REGION 4)
Not reported
33.9422918757164 Region: Facility Status: Status Date: Global Id: Lead Agency: Lead Agency Case Number: Latitude: Click here to access the California GeoTracker records for this facility: CHMIRS: OES Incident Number: '10-1260 2/18/2010 10:11:00 AM Not reported TC3139641.1s Page 238 of 351

Map ID Direction

MAP FINDINGS Map ID EDR ID Numbe Database(s) EPA ID Number LAXFUEL CORP (Continued) Gallons:
Grams:
Pounds:
Liters:
Ounces:
Pints:
Quarts:
Sheen:
Tons:
Unknown: Not reported
Not reported
Not reported
Not reported
Not reported
Not reported
Post Rev. "Caller stated that there was a release of 5 gallons of
jet A fuel and water that is contained in a bermed area, the cause
was due to operator error. A vac truck that had back pressure in the
line lost some of the substance when the valve was opened." Remec
actions: Material contained, clean-up completed. Evacuations: Number of Injuries: Number of Fatalities Description: LOS ANGELES, CA 90045 Click this hyperlink while viewing on your computer to access additional ERNS detail in the EDR Site Report. 9900 LAXFUEL RD 9900 LAXFUEL RD LOS ANGELES, CA 90045 81 ERNS 2008879212 N/A Click this hyperlink while viewing on your computer to access additional ERNS detail in the EDR Site Report. 82 LOS ANGELES MUNICIPAL AIRPORT FUDS 1009484398 N/A LOS ANGELES CA FUDS:
Federal Facility ID:
FUDS #:
INST ID:
Facility Name:
City:
State:
EPA Region:
County:
Congressional District:
US Army District:
Fiscal Year. FUDS: CA9799F5490 J09CA0431 61101 LOS ANGELES MUNICIPAL AIRPORT LOS ANGELES CA 9 LOS ANGELES 36 Los Angeles District (SPL) 2009 213-452-3920 TC3139641.1s Page 240 of 351

MAP FINDINGS EDR ID Number EPA ID Number LAXFUEL CORP (Continued) XFUEL CORP (Continued)

OES Time: Not reported Incident Date: Not reported Incident Date: Not reported Property Use: Not reported Property Use: Not reported Agency of Notwer Not reported Agency of Notwer Not reported Agency of Notwer Not reported Not R S102807262 Others Number Of Injuries: Others Number Of Fatalities: Vehicle Make/year: Vehicle License Number: Not reported Not reported Not reported Not reported Not reported Not reported Vehicle License Number:
Vehicle State:
Vehicle Id Number:
CA/DOT/PUC/ICC Number:
Company Name:
Reporting Officer Name/ID:
Report Date:
Comments:
Facility Telephone:
Waterway Involved:
Waterway: Not reported Not reported Not reported No reported No Not reported Airport Unknown Not reported Not reported Waterway: Waterway: Spill Site: Cleanup By: Containment: What Happened: Type: Measure: Other: Date/Time: Not reported Gal(s) Not reported 930 Date/Time: Year: Agency: Incident Date: Admin Agenc Amount: Contained: Site Type: E Date: Substance: 930 2010 NRC 2/18/2010 Los Angeles City Fire Department Not reported Yes Yes Not reported Not reported JP-8, jet fuel Quantity Released BBLS: Not reported Not reported Not reported Cups: CUFT: TC3139641.1s Page 239 of 351

MAP FINDINGS Map ID Direction EDR ID Number EPA ID Number LOS ANGELES MUNICIPAL AIRPORT (Continued) 1009484398 NPL Status: RAB: CTC: Current Owner: Not Listed Not reported 1100.53593 CITY During World War II, this approximately 670-acre site was used by the U.S. Army Air Force for military flights. The site occupies the majority of a one square mile section near the easternmost portion of the Los Angeles international Airport in the C.
City of Los Angeless, Los Angeles County, California, It is bordered by Imperial Boulevard to the south, Sopheveda Boulevard to the west, Imperial Education of the South, Sopheveda Boulevard to the west, Period of Commenty Rection 6 Boulevard) to the east, and it occupies? The majority of Section 6, Township 3 South, Range 14 West, In 1943, the City of Los Angeles reportedly turned the operation of the airport over to the federal government for the "duration." During that period, existing hangars, offices, and other fa acilities were taken over by the Army and Navy air transport. Currently this site is owned by the City of Los Angeles and is entirely within the boundaries of Los Angeles International Airport (LAX). FUDS History Details: In 1940 and 1941, the Army obtained two leases from the City of Los Angeles for land at the Los Angeles Municipal Airport (Mines Field) site. This 570-acre site, which was originally known as Mines Field, was established as a municipal airport in 192.

B. During World War II, it was used by the U.S. Army Air Force for military flights. FUDS Current Program Details FUDS Future Program Details: 83 LAX FUEL CORP HIST CORTESE \$103066162 LOS ANGELES, CA 90045 CORTESE: Region: Facility County Code: CORTESE LTNKA 900450189 Reg By: Reg Id: HIST CORTESE \$110060697 LAX FUEL CORP 7261 WORLD LOS ANGELES, CA 90045 CORTESE: CORTESE 19 LTNKA

TC3139641.1s Page 241 of 351

LAX FUEL CORP 7253 WORLD LOS ANGELES, CA 90045 CORTESE:

CORTESE 19 LTNKA Region: Facility County Code: Reg By: Reg Id: 900450134

ALLIED AVIATION SERVICE O 7251 WORLD LOS ANGELES, CA 90045 83 HIST CORTESE 1000249030 N/A

CORTESE: Region: Facility County Code: Reg By: Reg Id: CORTESE 19 LTNKA 900450207

LAX FUEL CORP 7259 WORLD WY W WESTCHESTER, CA 90045

LUST REG 4: UST REG 4:
Region:
Regional Board:
Country:
Radional Board:
Country:
facid:
Status:
Substance Quantity:
Local Case No:
Case Type:
Case Type:
W Global ID:
W Global ID:
Case Type:
Cross Street:
Enforcement Type:
Date Leak Discovered:
Date Leak Record Entered:
Date Leak Stopped:
Date Leak Stopped:
Date Leak Stopped: 04 Los Angeles 900450189 Remedial action (cle Hydrocarbons Not reported Not reported

Groundwater the Site: T0603701044 T060370104 Not reported SLC 19050 PERSHING Not reported 2/13/1987

Date Leak Discovered: 2/13/1987
Date Leak First Reported: 97.07
Date Leak First Reported: 97.07
Date Leak Record Entered: 87.41/1987
Date Leak Record Entered: 87.41/1987
Date Charles Charles Charles Charles Charles Charles Date Charles Degare: Not reported
Date Leak Stopped: Not reported
Date Case Jeak Charles Charle

10341.950216908443267151511886

TC3139641.1s Page 242 of 351

TC3139641.1s Page 243 of 351

MAP FINDINGS Map ID Direction EDR ID Numbe Database(s) EPA ID Number

> LAX FUEL (Continued) Substance Quantity: Local Case No:

> > 2/13/1987

Not reported Not reported Groundwater t the Site: T0603701042 Not reported Case Type: Abatement Meth Global ID: W Global ID: Staff: Local Agency: Cross Street: Enforcement Type: SLC 19050 PERSHING Not reported 2/13/1987 Enforcement Type: Not reported Date Leak Discovered: 2/3/1987 Date Leak First Reported: Date Leak Record Entered: 8/13/1987 Date Confirmation Began: Not reported Date Leak Stopped: Not reported Date Case Last Changed on Database: Date the Case was Closed: How Leak Stopped: Subsurface Mov Leak Stopped: Not reported Cause of Leak: UNK

2/13/1998 Not reported

10341.950216908443267151511886

Date Case Last Changed on Database:

2 Date the Case was Closed:

How Leak Discovered:
How Leak Dispode:
Not reported
Cause of Leak:
Leak Sucroe:

Tank
Operator:
Not reported
Welf Name:
Not reported
Approx. Dist To Production Welf (t):

Source of Cleanup Funding:
Preliminary Site Assessment Began:
Not Remediato The Sucree Control of Medical Preliminary
Preliminary Site Assessment Began:
Not Remediato The Submitted:
Not Remediato The Submitted:
Not Remediat Action Underway:
Post Remediat Action Monitoring Began:
Not Remediate Action Monitoring Began:
Not Remediate That Date:
Not Remediate That Tank
Not reported
Not reported
Not reported
Not reported
Vot reported
Not reported
Vot reported
Not reported
1/1/1965

Organization: Owner Contact: Responsible Party: RP Address: Not reported Not reported LAX FUEL CORP PO BOX 90676, LOS ANGELES, CA 90009

Program: Lat/Long: Local Agency Staff: Beneficial Use: SLIC 33.944248 / -1 PEJ Not reported LOP/HIGH - KNOWN HEALTH/SAFETY/ENVIRONMENTAL IMPACT

Not reported
Not reported
Not reported
SAME SITE REFER TO SLIC #303A-LAXFUEL-BFSF

Priority: Cleanup Fund Id: Suspended: Assigned Name: Summary:

SLIC: Region: Facility Status: Status Date:

Open - Remediation 1998-02-13 00:00:00

TC3139641.1s Page 244 of 351

S104891041

LUST S104891040 SLIC N/A

MAP FINDINGS

Map ID Direction EDR ID Number Database(s) EPA ID Number

LAX FUEL CORP (Continued) S101297383

FUEL CORP (Continued)

Preliminary Sike Assessment Began:
Pollution Characterization Began:
Remediation Plan Submitted:
Remedial Action Inderway:
Enforcement Action Date:
Enforcement Action Date:
Historical Max MTBE Date:
Hist Max MTBE Conc in Groundwater:
Hist Max MTBE Conc in South Not reported Not reported Not reported 2/13/1998 Not reported Not reported Not reported

Soil Qualities. Organization: Owner Contact: Responsible Party:

Responsible Party: RP Address: Program: Lat/Long: Local Agency Staff: Beneficial Use: Priority: Cleanup Fund Id: Supported:

Not reported
Not reported
LAX FUEL CORP
PO BOX 90676, LOS ANGELES, CA 90009
SUC
33,944248 / -1
FUEL
FOR THE STATE OF THE S

Suspended: Assigned Name: Summary:

Not reported
Not reported
SAME SITE REFER TO SLIC #303A-LAXFUEL-BFSF

SLIC

STATE

Open - Remediation

1998-02-13 00:00:00

T0603701044

LOS ANGELES RWQCB (REGION 4)

Not recorded LIC:
Region:
Facility Status:
Status Date:
Global Id:
Lead Agency:
Lead Agency Case Number:
Latitude:

Not reported 33.944248 -118.4001617 Latitude:
Longitude:
Case Type:
Case Worker:
Local Agency:
RB Case Number:
File Location:
Potential Media Affected:
Potential Contaminants of Concern:
Site History: Cleanup Program Site

Click here to access the California GeoTracker records for this facility

LAX FUEL 7261 WORLD WY W WESTCHESTER, CA 90045 83 LUST \$104891041 SLIC N/A

LUST REG 4:

UST REG 4: Region: Regional Board: County: facid: Status: Substance: 4 04 Los Angeles 900450161 Remedial action (cleanup) Underway

Hydrocarbons

MAP FINDINGS

Map ID Direction Distance Distance (ft.)Site EDR ID Number EPA ID Number

LAX FUEL (Continued)

Global Id: Lead Agency: Lead Agency Case Number: Latitude: T0603701042 LOS ANGELES RWQCB (REGION 4) Not reported 33.944248 -118.4001617 Cleanup Program Site SLC Longitude: Case Type: Case Worker Local Agency: RB Case Number: File Location: Potential Media Affecte LOS ANGELES, CITY OF

900450161 Not reported Aquifer used for drinking water supply Other Solvent or Non-Petroleum Hydrocarbon Not reported Potential Media Affected: Potential Contaminants of Concern: Site History:

Click here to access the California GeoTracker records for this facility

LAX FUEL 7251 WORLD WY W WESTCHESTER, CA 90045 83

LUST REG 4:

Date Case Last Changed on Database: 2
Date the Case was Closed:
Move Leak Discovered:
How Leak Stopped: Subsurface Monitoring
How Leak Stopped: Not reported
Cause of Leak: Not reported
Leak Source: Not reported
Operation: EVANS, JOE
Water System: Well Name:
Well Name:
Approx. Dist To Production Well (ft): 1
Source of Cleanup Funding: Name
Source of Cleanup Funding: Name
Name of Cleanup Funding

10341.950216908443267151511886

3/22/1988

2/13/1998

Not reported

Approx. Dist To Production Well (ft): Source of Cleanup Funding: Preliminary Site Assessment Workplan S Preliminary Site Assessment Began: Pollution Characterization Began: Remediation Plan Submitted: Remedial Action Underway: Not reported Not reported Not reported Not reported 3/22/1988 Not reported 2/13/1998

TC3139641.1s Page 245 of 351

Post Remedial Action Monitoring Began: Enforcement Action Date: Historical Max MTBE Date: Hist Max MTBE Conc in Groundwater: Hist Max MTBE Conc in Soil: Significant Interim Remedial Action Taken: GW Qualifier: Soil Qualifier: Organization: Owner Contact:

Owner Contact:
Responsible Party:
RP Address:
Program:
Lat/Long:
Local Agency Staff:
Beneficial Use:
Priority:
Cleanup Fund Id:
Suspended:
Assigned Name:

Not reported
ALIED AVAITON SERVICE OF CA
7251 W WORLD WY, LOS ANGELES, CA 90045
SUC
33.94248 / -1
PEI
Not reported
LOPHIGH - KNOWN HEALTH/SAFETY/ENVIRONMENTAL IMPACT
Not reported
Not reported
DISCOVERED DURING SOIL TESTING FOR MONITORING WELL JET 'A' FUEL NOH
ISSUED 3/2288 FOR SITE ASSESSMENT. SAME SITE REFER TO
SUC #303A-LAXFUEL-BFSF Assigned Name: Summary:

SLIC: STATE Open - Remediation 1998-02-13 00:00:00 Region:
Facility Status:
Status Date:
Global Id: T0603701046 LOS ANGELES RWQCB (REGION 4)

Click here to access the California GeoTracker records for this facility:

LAX FUEL 7253 WORLD WY W WESTCHESTER, CA 90045 83 LUST \$104891044 SLIC N/A

LUST REG 4: Region: Region: Regional Board: County: facid: Status: 04 Los Angeles 900450134 Remedial action (cleanup) Underway

Substance:

Hydrocarbons Not reported Not reported

TC3139641.1s Page 246 of 351

TC3139641.1s Page 247 of 351

MAP FINDINGS Map ID EDR ID Numbe Database(s) EPA ID Number

> LAX FUEL (Continued) Lead Agency Case Number: Latitude: Not reported 33.944248

Latitude:
Longitude:
Case Type:
Cleanup Program Site
Cleanup Program Site
SLC
Local Agency:
LOSA ANGELES, CITY OF
RB Case Number:
File Location:
Potential Media Affected:
Potential Media Affected:
Potential Contaminants of Concern:
Other Solvent or Non-Petroleum Hydrocarbon
Not reported

Click here to access the California GeoTracker records for this facility:

CONTINENTAL AIRLINES INC 7300 W WORLD WY LOS ANGELES, CA 90045

| UST:
| Region: STATE |
| Global Id: 10003714842 |
| Latillude: 33.941225 |
| Longitude: -118.427814 |
| Case Type: LUST Cleanum. |
| Status: Open - Site A |
| Case Worker: US ANGELE |
| Local Agency: LOS ANGELE |
| Value |
| Case Wumber: Not reported |
| Local Contaminants of Concern: Gasoline |
| Site History: Gasoline |
| Site History: Ont reported |
| Solid | LUST: STATE T0603714842 33.941225 -118.427814 LUST Cleanup Site Open - Site Assessment 2004-05-21 00:00:00 LOS ANGELES, CITY OF WR LOS ANGELES, CITY OF Not reported XS0000234 Not reported

Click here to access the California GeoTracker records for this facility:

LUST: Global Id: Contact Type: Contact Name: T0603714842 T0603714842
Regional Board Caseworker
YUE RONG
LOS ANGELES RWQCB (REGION 4)
320 W. 4TH ST., SUITE 200
Los Angeles
yrong@waterboards.ca.gov
Not reported Organization Name: Address: City: Email: Phone Number

Global Id: Contact Type: Contact Name Local Agency Case TBD T0603714842 TBD LOS ANGELES, CITY OF 200 N. MAIN ST. RM. 970 LOS ANGELES Not reported 2139783722 Organization Name: Address: City: Email: Phone Number:

TC3139641.1s Page 248 of 351

MAP FINDINGS Map ID Direction EDR ID Number Database(s) EPA ID Number

LAX FUEL (Continued) S104891044 Not reported

Case Type: Groundwater
Abatement Method Used at the Site:
Global ID: T0603701039
W Global ID: Not reported
Staff: SLC
Local Agency: 19050
Cross Street: PERSHING

Cross Street: PERSHING
Enforcement Type: Not reported
Date Leak Discovered: 2/13/1987
Date Leak First Reported: 2/13/1987
Date Leak First Reported: 8/14/1987
Date Leak First Reported: 8/14/1987
Date Leak Record Entered: 8/14/1987
Date Confirmation Began: Not reported
Date Leak Stopped: Not reported
Date Leak Stopped: Not reported
How Leak Discovered: Subsuriation M
How Leak Stopped: Not reported
How Leak Stopped: UNK
Cause of Leak: UNK
Leak Source: UNK
Operation: Not reported
Water System: Not reported
Water System: Not reported
Water System: Not reported
Water System: Not reported Date the Case was Clesed:

How Leak Discovered:

Low Leak Stopped:

Not reported

Low Leak Stopped:

Not reported

Low Leak Stopped:

Not reported

Water System:

Not reported

Perlaimany Site Assessment Workplan Submitt

Prelaimany Site Assessment Workplan Submitt

Perlaimany Site Assessment Workplan Submitt

Perlaimany Site Assessment Workplan Submitt

10341.950216908443267151511886

UNK Not reported Not reported Preliminary Site Assessment Workplan Subr Preliminary Site Assessment Began:
Pollution Characterization Began:
Remediation Plan Submitted:
Remediation Plan Submitted:
Remediat Action Indervay:
Posts Remediat Action Solitation Plan Submitted:
Remediated Action Monitoring Began:
Enforcement Action Date:
Forticement Action Not reported Not reported Not reported 2/13/1998 Not reported Not reported 1/1/1965

Not reported
Not reported
Not reported
Not reported
LAX FUEL CORP
PO BOX 90676, LOS ANGELES, CA 90009
SUC
33.944248 /-1
PEL

Not reported
LOP/HIGH - KNOWN HEALTH/SAFETY/ENVIRONMENTAL IMPACT
Not reported
Not reported

Assigned Name: Summary: Not reported SAME SITE REFER TO SLIC #303A-LAX FUEL-BFSF

SLIC: Region: Facility Status: Status Date: Global Id: Lead Agency: Open - Remediation 1998-02-13 00:00:00 T0603701039 LOS ANGELES RWQCB (REGION 4)

MAP FINDINGS Map ID Direction Distance Distance (ft.)Site

EDR ID Number EPA ID Number

S109117597

CONTINENTAL AIRLINES INC (Continued)

LUST: Global Id: Action Type: Date: Action: T0603714842 0603/14842 Other 1950-01-01 00:00:00 Leak Discovery T0603714842 Global Id: Action Type: Date: Action: Other 1950-01-01 00:00:00 Leak Reported

LAX - CONTINENTAL AIRLINES MAINTENANCE FACILITY 7300 W WORLD WAY LOS ANGELES, CA 90045

LUST \$101617502 SLIC N/A

LUST REG 4: 4
04
Los Angeles
0349B
Pollution Charac
Not reported
AHS
Not reported
Not reported
Not reported
Not repo Region: Regional Board: County: facid: Status: Substance: Substance Quantity:

Substance Quantity:
Local Case No:
Case Type:
Abatement Method I
Global ID:
W Global ID:
Staff:
Local Agency:
Cross Street:
Enforcement Type:
Date Leak Discovers

Date Leak Discovered: Not reported Date Leak First Reported: Date Leak Record Entered: Not reported Date Confirmation Began: Not reported Date Leak Stopped: Not reported Not reported

Date Leak Stopped: Not reporter
Date Case Last Changed on Database:
Date the Case was Closed:
How Leak Discovered: Not reporter
How Leak Stopped: Not reporter Not reported Not reported Not reported Not reported Not reported Not reported

How Leak Stopped: Not reported Cause of Leak: Not reported Leak Source: Not reported Leak Source: Not reported Water System: Not reported Water System: Not reported Approx. Dist To Production Well (II): Source of Cleanup Funding: Preliminary Sile Assessment Welly Source of Cleanup Funding: Preliminary Sile Assessment Welly Source of Cleanup Funding: Preliminary Sile Assessment Welly Source of Cleanup Funding: Published Source of Cleanup Funding: Published Source of Cleanup Funding: Not Sourc Not reported Not reported Not reported 5/13/2003 Not reported Not reported Not reported Not reported Not reported Not reported Preliminary Site Assessment Began:
Pollution Characterization Began:
Remediation Plan Submitted:
Remedial Action Underway:
Post Remedial Action Monitoring Began:

Enforcement Action Date: Historical Max MTBE Date:

TC3139641.1s Page 249 of 351

MAP FINDINGS Map ID

EDR ID Numbe Distance (ft.)Site Database(s) EPA ID Number

LAX - CONTINENTAL AIRLINES MAINTENANCE FACILITY (Continued)

Hist Max MTBE Conc in Groundwater: Hist Max MTBE Conc in Soil: Not reported Not reported Hist Max MTBE Conc in Soil:
Significant Interim Remedial Action Taken
GW Qualifier: Not reported
Soil Qualifier: Not reported
Organization: Not reported Not reported

Organization:
Owner Contact:
Responsible Party:
RP Address:
Program:
Lat/Long:
Local Agency Staff:
Beneficial Use:
Priority:
Cleanup Fund Id:
Suspended: Not reported Not reported Not reported SLIC 0 / 0 Not reported Not reported Not reported Not reported Not reported Suspended: Assigned Name: Summary:

SLIC:

STATE Open - Site Assessment 2003-05-13 00:00:00 T0603712840

Global Id:
Lead Agency:
Lead Agency Case Number:
Latitude:
Longitude:
Case Type:
Case Worker:
Local Agency:
RB Case Number:
File Location:
Portential Media Affected: LOS ANGELES RWQCB (REGION 4) Not reported 33.941225 -118.427814 RB Case Number: File Location: Potential Media Affected: Potential Contaminants of Concern: Site History:

**118.472814
Cleanup Program Site
LM
Not reported
O3498
Not reported
Not reported
Not reported
Not reported
Site is adjacent to the Continental Airlines site. Several
aboveground catch basins were located at the site. The contents of
which are unknown. Grounwater monitoring conducted by Continental
Airlines inclicates IVOCs have been detected. Further assessment is
ongoing at this time.

Click here to access the California GeoTracker records for this facility:

CONTINENTAL AIRLINES MAINTENANCE (FORMER) SLIC S106485892

7300 W. WORLD WY LOS ANGELES, CA

OS ANGELES, CA
SLIC:
Region:
Facility Status:
Status Date:
Global Id:
Lead Agency:
Lead Agency Case Number:
Latitude:
Longitude:
Case Type: STATE
Open - Assessment & Interim Remedial Action
1984-02-04 00:00:00
SI:T43994902
LOS ANGELES RWOCB (REGION 4)
Not reported
30.9405 1974:2
-118.422027413
Cleanup Program Site

TC3139641.1s Page 250 of 351

MAP FINDINGS Map ID EDR ID Numbe Database(s) EPA ID Number

CONTINENTAL AIRLINES - LOS ANGELES INTERNATIAL AIRPORT MAINT (Continued)

Not reported Not reported Not reported Not reported Not reported Not reported Remedial Action Underway: Post Remedial Action Monitoring Began: Enforcement Action Date: Historical Max MTBE Date: Hist Max MTBE Conc in Grou Hist Max MTBE Conc in Soil:

nist naux M1BE Conc in Groundwater: Not re in list Max MTBE Conc in Soil: Not reported Soil Qualifier: Not reported Soil Qualifier: Not reported Organization: Not reported Organization: Not reported Organization: Not reported Organization: Not reported Owner Contact: Not Reported O

1
Not reported
Not reported
Not reported
Not reported
FIRE DEPARTMENT VIOLATION ISSUED, REQUESTING SA. MOST PROBABLE C
OF LEAK IS FROM PUMPS AND FILTERS. TANKS #687 ARE 10000 AND 25000 LE
APPEARS TO BETWEEN BOTH DIESEL AND SOLVENT. REFER TO SILD #349

SLIC: Region: Facility Status:

STATE
Open - Site Assessment
1998-10-24 00:00:0
T0603701055
LOS ANGELES RWOCB (REGION 4)
Not reported
33.3417888 Status Date:
Global Id:
Lead Agency:
Lead Agency Case Number
Latitude: Latitude:
Longitude: -118.4179421
Case Type: Cleanup Program Site
Cleanup Program Site
SLC
Local Agency: SLC
Local Agency: LOS ANGELES, CITY OF
80 Case Wunber: Not reported
Potential Media Affected: Potential Media Affected: Solvents
Contact Media Contaminants of Concern: Solvents
Not reported

Click here to access the California GeoTracker records for this facility:

SLIC Region: 4
Facility Status: Remediation
SLIC: 0349A
Substance: TPH/V
Staff: AH

Substance:

TC3139641.1s Page 252 of 351

MAP FINDINGS

Map ID Direction EDR ID Number Database(s) EPA ID Number

CONTINENTAL AIRLINES MAINTENANCE (FORMER) (Continued)

CASA Worker CASA Variety (CASA Variety (CASA Variety CASA Variety CASA

Click here to access the California GeoTracker records for this facility:

CONTINENTAL AIRLINES - LOS ANGELES INTERNATIAL AIRPORT MAINT HIST CORTESE 1000412893 LUST CAT000624692 SLIC 85 7300 WORLD WAY WEST LOS ANGELES, CA 90009

5/24/1988

CORTESE:

CORTESE 19 LTNKA 900450325 Reg By: Reg Id:

LUST REG 4:

Region: Regional Board: County: 04 Los Angeles County: facid: Status: Substance: Substance Quantity: Local Case No: Case Type: Abatement Method L Global ID: W Global ID: Staff: 900450325 Leak being confirmed Solvents Not reported Not reported

Not reported Groundwater t the Site: T0603701055 Not reported SLC 19050 PERSHING DR Not reported 5/24/1988 Staff:
Local Agency:
Cross Street:
Enforcement Type:
Date Leak Discovered:

Date Leak Discovered: 5/24/1988

Date Leak First Reported: 9/11/1988

Date Leak Record Entered: 9/11/1988

Date Confirmation Began: 10/24/1998

Date Leak Stopped: 5/24/1988

6/26/1996 Not reported

Date Confirmation Began: 10/24/1988
Date Leak Slopped: 5/24/1988
Date Case Last Changed on Database:
Date the Case was Closed:
How Leak Discovered:
How Leak Discovered:
How Leak Discovered:
How Leak Sloped:
Cause of Leak:
Ceak Source:
Piping
Operator:
Operator:
Not reported
Well Name:
Not reported
Well Name:
Not reported
Well Name:
Source of Cleanup Funding:
Source of Cleanup Funding:
Preliminary Site Assessment Workplan S
Preliminary Site Assessment Began:
Pollution Characterization Began:
Remediation Plan Submitted: Tank Closure
Not reported
Overfill
Piping
CONTINENTAL
Not reported
Not reported
Not Mall (6b)

15789.583369485409367133188931

Piping Not reported Not reported Not reported Not reported

85 7300 WORLD WAY WEST LOS ANGELES, CA 90045

Site History:

Click this hyperlink while viewing on your computer to access additional ERNS detail in the EDR Site Report.

MAP FINDINGS

EDR ID Number

Database(s) EPA ID Number CONTINENTAL AIRLINES - LOS ANGELES INTERNATIAL AIRPORT MAINT (Continued) 1000412893

SLIC \$103961178

DOUGLAS AIRCRAFT CO 7300 WORLD WAY WEST LOS ANGELES, CA 90045 SLIC:

Map ID Direction

S106485892

TC3139641.1s Page 251 of 351

Region: Facility Status: Status Date: Global Id:

STATE
Open - Site Assessment
1984-04-01 00.00:00
SL184121305
LUGS ANCELES RWOCB (REGION 4)
Not reported
33.9411703868884
-118.421223163805
Cleanup Program Site
LM
Not reported
0.049A
Regional Board

Global Id:
Lead Agency:
Lead Agency:
Lead Agency:
Lead Agency:
Lead Name:
Longitude:
Case Type:
Case Worker:
Local Agency:
RB Case Number:
RB Case Number:
Potential Media Affected:
Potential Contaminants of Concern:

Not reported 0349A Regional Board Not reported 11,1-17 inchloroethylane (TCA), Other Solvent or Non-Petroleum Hydrocarbon, Tetrachloroethylane (PCE), Trichloroethylane (TCE), Chromium, Other Metal, Aviation The discharger has completed several phases of site assessment for soil, soil gas, and groundwater. The discharger reported a jet fuel release of approximately 4,000,000 galions. In 2005 a Vacuum-Enhanced Free Product Recovery System (VEFPRS) began operating to recover jet fuel. Several phases of well installation were completed and presently the VEFPRS consists of 221 recovery wells. To date approximately 800,000 galions of jet fuel have been removed. The discharger is also assessing HVDC impacts in soil and groundwater and the northeastern edge of the jet fuel priume. Los Angeles World Aliports (LAWA) is assessing an adjacent off-Site HVDC plume on the southwestern edge of the jet fuel plume. Ste remediation efforts are being coordinated with LAWA.

Click here to access the California GeoTracker records for this facility:

ERNS 92297952

TC3139641.1s Page 253 of 351

EDR ID Numbe

Database(s) EPA ID Number

ERNS 92265104 N/A

ERNS 2004743695 N/A

CHMIRS \$105668196

MAP FINDINGS Map ID EDR ID Number Distance (ft.)Site Database(s) EPA ID Number

AERO CALIFORNIA LAXMTO 7300 WORLD WAY WEST LOS ANGELES, CA 90045

ENVIROSTOR:

NVIROSTOR: Site Type: Site Type Detailed: Acres: NPL: Regulatory Agencies: Lead Agency: Program Manager: Supervisor: Division Branch: Facility ID: Site Code: Assembly: Senate: Not reported NO NONE SPECIFIED NONE SPECIFIED Not reported Not reported Cleanup Cypress 71003506 Not reported 53 28 Assembly: Senate: Special Program: Status: Status Date: Restricted Use: Site Mgmt. Req.: Funding: Latitude: Longitude: APN: Past Use: Not reported
Refer: Other Agency
Not reported
NO
NONE SPECIFIED NONE SPECIFIED
Not reported
33.941636199999998
-118.42322679999999
NONE SPECIFIED
NONE SPECIFIED
NONE SPECIFIED
NONE SPECIFIED APN:
Past Use:
Potential COC:
Confirmed COC:
Potential Description:
Alias Name:
Alias Type:
Alias Name:
Alias Type: NONE SPECIFIED

NONE SPECIFIED

CAT000624692

EPA Identification Number

71003506

Envirostor ID Number Completed Info: Completed Area Name: Completed Sub Area Name: Completed Document Type: PROJECT WIDE Not reported Phase I Verification 1997-12-18 00:00:00 Not reported Completed Date: Comments: Not reported Future Area Name: Future Sub Area Name:

Map ID Direction

85

86

Distance (ft.)Site Not reported jet fuel Not reported E Date: Substance Quantity Released: BBLS: Cups: CUFT: Gallons: Grams: Pounds: Liters: 0.000000

Liters:
Ounces:
Pints:
Quarts:
Sheen:
Tons:
Unknown:
Evacuations:
Number of Injuries:
Number of Fatalities:
Description:

Pressure test was conducted and pressure was before acceptable rate Pressure loss is based on a formula. One leaking butterfly valve was found.

7300 WORLD WAY WEST 7300 WORLD WAY WEST LOS ANGELES, CA 90045

<u>Click this hyperlink</u> while viewing on your computer to access additional ERNS detail in the EDR Site Report.

MAP FINDINGS

7401 WORLD WAY WEST 7401 WORLD WAY WEST LOS ANGELES, CA 90045

Click this hyperlink while viewing on your computer to access additional ERNS detail in the EDR Site Report.

MAP FINDINGS

86

CHMIRS:
OES Incident Number:
OES Incident Number:
OES Date:
OES Time:
Incident Date:
Date Completed:
Property Use:
Agency Id Number:

00-1534 4/3/200004:51:40 PM Not reported Not reported Not reported Not reported

TC3139641.1s Page 256 of 351

EDR ID Number

EPA ID Number

S105668196

TC3139641.1s Page 254 of 351

CHMIRS \$106397682

MAP FINDINGS

Future Document Type: Future Due Date: Schedule Area Name: Schedule Sub Area Nam Schedule Document Type: Schedule Due Date: Schedule Revised Date:

Map ID Direction EDR ID Number Database(s) EPA ID Number

LOS ANGELES AIRPORT 7300 WORLD WAY WEST LOS ANGELES, CA 77002

03-4637
9/8/20/305/22/26 PM
9/8/20/305/22/26 PM
9/8/20/305/22/26 PM
Not reported
Not repo CHMIRS: OES Incident Number: OES notification: OES Date: OES Time: OES Time Incident Date: Date Completed: Date Completed: Property Use: Agency Id Number: Agency Id Number: Time Notified: Time Completed: Surrounding Area: Estimated Temperature: Special Studies 1: Special Studies 2: Special Studies 3: Special Studies 4: Special Studies 4: Special Studies 4: Special Studies 5: Special Studies 6: Special Studies 5: Specia Special Studies 5: Not reported Special Studies 5: Not reported Nore Than Two Substances Involved?: Responding Agency Fersonel 8 Of Decordaminated: Not reported Responding Agency Personel # Of Injuries: Not reported Responding Agency Personel # Of Injuries: Not reported Others Number Of Injuries: Not reported Others Number Of Injuries: Not reported Others Number Of Injuries: Not reported Not Not reported Company Name:
Reporting Officer Name/ID:
Report Date:
Comments:
Facility Telephone: Not reported
No
Not reported
Not reported
N/A
Not reported
Logo September Sep Waterway Involved: Waterway: Spill Site: Cleanup By: Containment: What Happened: Type: Measure: Measure: Other: Date/Time: Year: Agency: Incident Date: Admin Agency: Amount: Contained: Site Type:


Los Angeles City Fire Department Not reported


Map ID Direction Distance Distance (ft.)Site (Continued)

Agency Incident Number:
Time Notified:
Not reported
Time Completed:
Not reported
Not Plan Tiwo Substances Involved?
Resp Agncy Personel # OI Decontaminated:
Not resported
Not reported
Not Not reported Not Not reported Not Not reported Vehicle Id Number: CA/DOT/PUC/ICC Number: Company Name: Reporting Officer Name/ID: Reporting Officer Na Report Date: Comments: Facility Telephone: Waterway: Involved: Waterway: Spill Site: Cleanup By: Containment: What Happened: Type: Not reported Not reported Reporting Party Not reported Type: Measure: Other: Date/Time: Year: Year:
Agency:
Incident Date:
Admin Agency
Amount:
Contained:
Site Type:
E Date:
Substance: 2000
Federal Express
4/3/200012:00:00 AM
Los Angeles City Fire Department
Not reported Yes Airport Not reported jet fuel Not reported Quantity Released: BBLS: Cups: CUFT: Gallons 30-40 Grams: Pounds: Liters: Ounces:

TC3139641.1s Page 255 of 351

TC3139641.1s Page 257 of 351





MAP FINDINGS Map ID Direction EDR ID Number Database(s) EPA ID Number (Continued) intinued)
What Happened:
Type:
Measure:
Other:
Date/Time:
Year:
Agency:
Incident Date:
Admin Agency:
Amount:
Contained:
Site Type:
E Date:
Substance:
Quantity Release
BBLS:
Cups:
CUFT:
Gallons: S107450699 Not reported Not reported Not reported Not reported Not reported 2004 NRC Los Angeles City Fire Department Not reported Yes Merchant/Business Not reported JET FUEL: JP-8 Not reported Liters: Ounces: Pints: Quarts: Sheen: Tons: Unknown: Evacuations: Number of Injuries: Number of Fatalities: CALLER REPORTING WHILE DEFUELING AN AIRCRAFT THE TRUCK OVERFLOWED DUE TO OPERATOR ERROR Description: 7401 WORLD WAY WEST 7401 WORLD WAY WEST LOS ANGELES, CA 90274 Click this hyperlink while viewing on your computer to access additional ERNS detail in the EDR Site Report. 86 7401 WORLD WAY WEST ERNS 2000542888 7401 WORLD WAY WEST LOS ANGELES, CA 0 Click this hyperlink while viewing on your computer to access additional ERNS detail in the EDR Site Report. TC3139641.1s Page 259 of 351

MAP FINDINGS Map ID Direction Distance Distance (ft.)Site EDR ID Number EPA ID Number FEDERAL EXPRESS CORPORATION (Continued) S103671008 Not reported jp 4 Not reported Not reported Not reported Not reported Not reported Not reported E Date: Quantity Released: BBLS: Cups: CUFT: Gallons: Not reponded
Not not reponded not reponded not reponded
Not not reponded not reponde Gallons:
Grams:
Pounds:
Liters:
Ounces:
Pints:
Quarts:
Sheen:
Tons:
Evacuations:
Number of Injuries:
Number of Fatalities:
Description: OES Incident Number: 02-3567 02-3567 6/30/200212:17:17 PM Not reported Not reported Not reported OES notification: OES Date: OES Time: Incident Date: Incident Date:
Date Completed:
Property Use:
Agency Id Number:
Agency Incident Number:
Time Notified:
Time Completed:
Surrounding Area:
Estimated Temperature:
Special Studies 1:
Special Studies 2:
Special Studies 2:
Special Studies 4:
Special Studies 4:
Special Studies 5:
Special Studies 6: Not reported Special Studies 5: Not reported Special Studies 5: Not reported Nore Than Two Substances Involved?: Not reported More Than Two Substances Involved?: Not reported Responding Agency Personel #0 fOl Iniquiries: Not reported Others Number Of Iniquiries: Not reported Vehicle Markey Personel #0 for Reported Vehicle Others Number Of Retailies: Not reported Vehicle Others Number Of Retailies: Not reported Vehicle Others Number Other Number Ot TC3139641.1s Page 261 of 351

MAP FINDINGS Map ID EDR ID Numbe Direction Distance Distance (ft.)Site Database(s) EPA ID Number FEDERAL EXPRESS CORPORATION (Continued) Not reported No Not reported Not reported Reporting Party Not reported Not reported Not reported Not reported Not reported Facility Telephone: Waterway Involved: Waterway: Spill Site: Cleanup By: Containment: What Happened Type: Measure: Other: Date/Time: Year: Agency: Incident Date: Admin Agency Amount: Contained: Site Type: E Date: Substance: Quantity Relea BBLS: Cups: CUFT: Gallons: Not reported
Not reported
2002
2002
Federal Express
6/30/200212:00:00 AM
Los Angeles City Fire Department
Not reported
Yes
Airport
Not reported
Fuel JP 8
Not reported
0
0 Gallons:
Grams:
Pounds:
Liters:
Ounces:
Pints:
Quarts:
Sheen:
Tons:
Livers:
Vinknown:
Evacuations:
Number of Injuries:
Number of Fatalities:
Description: Substance was release from fuel line on number Two Engine, after turning on fuel pump. CHMIRS \$105633460 7401 WORLD WAY WEST FEDERAL EXPRESS BLDG LA, CA 90009 N/A CHMIRS: I-HMIRS:
OES incident Number:
OES notification:
OES Date:
OES Time:
OES Time:
Incident Date:
Incident Date:
Property Use:
Agency Id Number:
Agency Incident Number:
Time Notified:
Time Completed:
Surrounding Area:
Estimated Temperature 4685
Not reported
10/14/1994
02:57:39 PM
Not reported

MAP FINDINGS Map ID Direction EDR ID Numbe Database(s) EPA ID Number Evacuations: Number of Injuries: Number of Fatalities: Description: NO NO NO DRAIN HOSE CAME LOOSE TERMINAL 6 LAX 600 WORLD WY WESTCHESTER, CA 90045 HIST CORTESE \$101297377 LUST N/A CORTESE: CORTESE 19 LTNKA 900450616 Region: Facility County Code: Reg By: Reg Id: LUST:
Region:
Global Id:
Latitude:
Longitude:
Case Type:
Status:
Status Date:
Lead Agency:
Case Type: STATE STATE T0603701077 33.944248 -118.4001617 LUST Cleanup Site Open - Site Assessment 1987-06-03 00:00:00 LOS ANGELES, CITY OF ML Status Date:
Lead Agency:
Case Worker:
Local Agency:
RB Case Number:
LOC Case Number:
File Location:
Potential Media Affect:
Potential Contaminants
Site History: ML LOS ANGELES, CITY OF LOS ANGELE 900450616 Not reported Not reported Soil Aviation Not reported inants of Concern: Click here to access the California GeoTracker records for this facility LUST: T0603701077
Regional Board Caseworker
YUE RONG
LOS ANGELES RWQCB (REGION 4)
320 W. 4TH ST., SUITE 200
Los Angeles
yrong@waterboards.ca.gov
Not reported UST:
Global Id:
Contact Type:
Contact Name:
Organization Name:
Address: City: Email: Phone Number: Global Id: Contact Type: Contact Name: Organization Name: Address: City: Email: Phone Number: T0603701077 Local Agency Caseworker MARCUS LOOK LOS ANGELES, CITY OF 200 N. MAIN ST. RM. 970 LOS ANGELES Not reported Not reported LUST: Global ld: Action Type: TC3139641.1s Page 264 of 351

(R.)Site Database(s) EPA ID Number

(Continued)

Properly Management: Not reported
Special Studies 2: Not reported
Special Studies 2: Not reported
Special Studies 2: Not reported
Special Studies 3: Not reported
Special Studies 3: Not reported
Special Studies 3: Not reported
Special Studies 4: Not reported
Special Studies 5: Not reported
Others Number Of Patablistics
Not reported
Vehicle Licenze Number: Not reported
Vehicle Licenze Number: Not reported
Vehicle Licenze Number: Not reported
Vehicle Studie: Not reported
Veh

Map ID Direction

MAP FINDINGS Map ID Direction Distance Distance (ft.)Site EDR ID Number EPA ID Number TERMINAL 6 LAX (Continued) S101297377 Date: Action: T0603701077 Global Id: Action Type: Date: Action: Other 1950-01-01 00:00:00 Leak Discovery Global Id: Action Type: Date: Action: T0603701077 Other 1950-01-01 00:00:00 Leak Reported LUST REG 4:
Region:
Regional Board:
County:
facid:
Status:
Substance:
Substance Quantity:
Local Case No:
Case Type:
Abatement Method Used a
Global III: 04 Los Angeles 900450616 Leak being confirmed 1 Not reported Not reported Soil t the Site: T0603701077 Not reported UNK 19050 Case Type:
Abatement Method Used at the Site:
Global ID:
T0603701077
T060370107
T060 Not reported 6/3/1987 Structure Failure
Other Source
OLD CASENO WAS 005039
Not reported Water System: Mor reported Mell Name: Nor reported Approx. Dist o Production Well (ft): Source of Cleanup Funding: Preliminany Site Assessment Workplan Subm Preliminany Site Assessment Began: Preliminan Site Assessment Began: Remedation Plan Submitted: Remedation Plan Submitted: Remedation Plan Submitted: Remedation Plan Submitted: Post Remedial Action Monitoring Began: 10341.950216908443267151511886 Other Source Not reported Not reported Not reported Not reported Not reported Not reported Enforcement Action Date: Historical Max MTBE Date: Hist Max MTBE Conc in Grou-Hist Max MTBE Conc in Soil:

TC3139641.1s Page 265 of 351

TC3139641.1s Page 262 of 351

72

TC3139641.1s Page 266 of 351

MAP FINDINGS Map ID Direction EDR ID Numbe Database(s) EPA ID Number LAX FUEL (Continued) Local Agency: Cross Street: 19050 PERSHING Enforcement Type: Date Leak Discovered: Date Leak First Reported Date Leak Record Entere Not reported 9/23/1988 0/23/1088 Data Leak Roported: 12/a/1981
Data Leak Root Genered: 12/a/1981
Data Leak Root Genered: 12/a/1981
Data Casc Leak Thompod on Database: 2/13/1988
Date the Case was Closed: Not reported
Date Case Leak Changed on Database: 2/13/1988
Date the Case was Closed: Not reported
How Leak Stopped: Not reported
Leak Source: Other Source
Other ed: 12/9/1991 2/13/1998 Not reported 18471 297885018441275031955915
Other Source
Not reported
1/1/1985
1
1
1 Nemireaux Audio (Indicensely)
Perior Remembel (Action Date)
Perior Remembel (Action Date)
Historical Max MTBE Date
Historical Max MTBE Date
Historical Max MTBE Date
Hist Max MTBE Conc in Groundwater.
Hist Max MTBE Conc in Soil:
Significant Interim Remedial Action Taken:
GW Qualifier:

Not reported
Organization:
Not reported
Organization:
Not reported
Nower Contact:
Not reported
Responsible Party:
INTERNATION.
PA ddfress:
320 WILSHIRE
Program:
3.39413966 / -1
Local Agency Staff:
PEJ
Beneficial Use:
Not reported
Friority:
LOPHIGH+ XN
Cleanup Fund Id:
Not reported
Not reported
Suspended:
Not reported
Not reported
Suspended:
Not reported
Not reported
Not reported
Not reported
Suspended:
Not reported
Not reported PEJ Not reported
Not reported
LOP/HIGH - KNOWN HEALTH/SAFETY/ENVIRONMENTAL IMPACT
Not reported
Not reported Assigned Name: Summary: Not reported

Not reported

RUN OFF HOSE FROM SEPARATOR DISCHARGED JET "A" FUEL INTO GROUNDVISIBLE LEAKS FROM FILTER #3 FAIL PRCISION TEST PIPES NOH #039042

ISSUED FOR SITE ASSESSMENT REFER TO SLIC #303A - LAX FUEL-BFSF SLIC LIC:
Region:
Facility Status:
Status Date:
Global Id:
Lead Agency:
Lead Agency Case Number:
Latitude: STATE Open - Remediation 1998-02-13 00:00:00 T0603701047 LOS ANGELES RWQCB (REGION 4)

TC3139641.1s Page 268 of 351

MAP FINDINGS Map ID Direction EDR ID Number EPA ID Number Not reported
No
Not reported
Aliport
Responsible Party
Not reported
Not reported
Not reported
Not reported
Not reported
Not reported
Solution
Not reported
Solution
S (Continued) S110420417 Facility Telephone: Waterway Involved: Waterway: Spill Site: Cleanup By: Containment: What Happened: What Happene Type: Measure: Other: Other: Date/Time: Year: Agency: Incident Date: Admin Agency Amount: Contained: Site Type: E Date: Substance: Quantity Rel BBLS: Cups: CUFT: Gallons: Grams: Not reported Not reported Not reported Not reported Grams:
Pounds:
Liters:
Ounces:
Pints:
Quarts:
Sheen:
Tons:
Unknown:
Evacuations Not reported Number of Injuries Number of Fataliti Description: P States: The fuel filter on a refueling truck was lose and caused LAX FUEL 7451 WORLD WY W WESTCHESTER, CA 90045 88 LUST \$104891045 SLIC N/A LUST REG 4: 4
Los Angeles
900450216
Remedial action (cleanup) Underway
Hydrocarbons
Not reported
Groundwater
ti the Site:
Not reported
T0603701047
Not reported Region:
Regional Board:
County:
facid:
Status:
Substance:
Substance Quantity: Local Case No: Case Type: Abatement Met Global ID: W Global ID: SLC TC3139641.1s Page 267 of 351

MAP FINDINGS Map ID Direction EDR ID Number EPA ID Number LAX FUEL (Continued) S104891045 Case Type:
Case Worker:
Local Agency:
RB Case Number:
File Location:
Potential Media Affected: -118.4268713 Cleanup Program Site SLC LOS ANGELES, CITY OF RB Case Number: 900450216
File Location: Not reported
Potential Medic Affected: Aquifer used for drinking water supply
Potential Contaminants of Concern: Other Solvent or Non-Petroleum Hydrocarbon
Site History: Not reported Click here to access the California GeoTracker records for this facility 88 INTERNATIONAL FUELS CORP HIST CORTESE \$101297387 7451 WORLD LOS ANGELES, CA 90004 CORTESE: CORTESE 19 Region: Facility County Code: Reg By Reg Id: LTNKA 900450216 89 HMIRS 91060156 Click this hyperlink while viewing on your computer to access additional HMIRS detail in the EDR Site Report. 11001 AVIATION BLVD. LA CA 11001 AVIATION BLVD. LA CA LOS ANGELES, CA <u>Click this hyperlink</u> while viewing on your computer to access additional HMIRS detail in the EDR Site Report. 11105 LA CIENEGA PROPERTIES 11105 S. LA CIENEGA BLVD. LOS ANGELES, CA 90045 91 SLIC S107473129 N/A OS ANGELES, CA 90045
SLIC:
Region:
Facility Status:
Status Date:
Global Id:
Lead Agency:
Lead Agency Case Number:
Latitude: STATE
Open - Site Assessment
2006-09-02 00:00:00
SL0603709431
LOS ANGELES RWQCB (REGION 4) Not reported 33.934159 TC3139641.1s Page 269 of 351

MAP FINDINGS Map ID EDR ID Numbe Distance (ft.)Site Database(s) EPA ID Number Description: While unloading from trucks packing was ruptured 93 RICHARD K. SQUIRE TRUST 11100 HINDRY AVENUE SLIC S107473169 N/A LOS ANGELES, CA 90045 STATE
Open - Site Assessment
2005-12-08 00:00:00
L003 ANGELES RWQCB (REGION 4)
Not reported
33.934215
418.874814 Region: Facility Status: Status Date: Global Id: Lead Agency: Lead Agency Case Number Latitude: -118.371814 Cleanup Progr SH Not reported 1125C Longitude: Case Type: Case Worker: Local Agency: RB Case Number: 1125C
Regional Board
Other Groundwater (uses other than drinking water), Soil, Soil Vapor,
Under Investigation
Tetrachloroethylene (PCE), Trichloroethylene (TCE) File Location: Potential Media Affected: Potential Contaminants of Concerns Tetrachicorethylene (PCE), Trichloroethylene (TCE) The property at 1100 Heindy Avenue (Stal) was occupied from the mid 1950's to 1972 by Hughes Aircraft Company as a machine shop to manufacture aircraft parts. In 1972 the existing building was subdivided for office/warehouse use, and is currently occupied by an air freight company and a pirit shop. Site investigations started in 1999. The soil vapor, soil and groundwater beneath the Site in measured with Trichloroethere (TCE) and Tetrachiorethere (PCE) imposated with Trichloroethere (TCE) and Tetrachiorethere (PCE) which is the state of the state of the state of the volatile organic compounds (VCCs) in groundwater. Site History: Click here to access the California GeoTracker records for this facility: 11101 S AVIATION BLVD 11101 S AVIATION BLVD LOS ANGELES, CA 90045 Click this hyperlink while viewing on your computer to access additional ERNS detail in the EDR Site Report. 95 HMIRS 2003121774 N/A 11221 S HINDRY AVE LOS ANGELES, CA Click this hyperlink while viewing on your computer to access additional HMIRS detail in the EDR Site Report. TC3139641.1s Page 272 of 351

MAP FINDINGS Map ID Direction EDR ID Number Database(s) EPA ID Number (Continued) S105649404 special Studies 3: Not reported Special Studies 4: Not reported Special Studies 5: Not reported Special Studies 5: Not reported Special Studies 5: Not reported Special Studies 6: Not reported More Than Two Substances Involved?: Resp Agncy Personel # OI Decontaminated. Responding Agency Personel # OI Injuries: Others Number OI Decontaminated Others Number OI Petatilities: Others Number OI Fetatilities: Vehicle Maked year: Not reported Vehicle Staties. Not reported Vehicle Staties. Not reported Vehicle OR Number: Not reported Vehicle Staties. Not reported Vehicle Staties. Not reported Vehicle Staties. Not reported Vehicle Id Number: CA/DOT/PUC/ICC Number: Company Name: Reporting Officer Name/ID: Report Date: Comments: Facility Telephone: Waterway Involved: Not reported Not reported Contractor Not reported Waterway: Spill Site: Cleanup By: Containmen Not reported Not reported Not reported Not reported Not reported What Happened: Type: Measure: Other: Date/Time: Date/Time: Year: Agency: Incident Date: Admin Agency Amount: Contained: Site Type: E Date: Substance: Not reported 1997 Los Angeles City Fire Dept 9/8/1997/12:00:00 AM Los Angeles City Fire Department Not reported Unknown Airport Not reported Benzoquinone Not reported Not reported Quantity Relea BBLS: Cups: CUFT: CUFT:
Gallons:
Grams:
Pounds:
Liters:
Ounces:
Pints:
Quarts:
Sheen:
Tons:
Unknown:
Evacuations:
Number of Injurie
Number of Fatali 0.000000

MAP FINDINGS Map ID Direction EDR ID Number EPA ID Number WATCH HOLDINGS, LLC 11200 HINDRY AVENUE LOS ANGELES, CA 90045 SLIC S106487326 SLIC: STATE Open - Site Assessment 2003-08-14 00:00:00 SL0603730784 Region: Facility Status: Status Date: Global Id: Global Id:
Lead Agency Case Number:
Lead Agency Case Number:
Leatitude:
Longitude:
Case Type:
Case Worker:
Local Agency Description:
File Local Agency Description Agency LOS ANGELES RWQCB (REGION 4) Not reported 33.933316 -118.371356 Cleanup Progr SH Not reported
1125A1 Regional Board
Other Groundwater (uses other than drinking water), Soil, Soil Vapor
Other Solvent or Non-Pertoleum Hydrocarbon, Tetrachioroethylene (PCB),
The properly located at 11200 Hindry Avenue (Sills) lwas occupied in
the early 1950's by Passtushin Industries in the manufacturing of
wing fuel tanks for aircrafts, and used/stored chlorinated solvents.
Later, the Site was occupied from 1965 to 1991 by Hughes Aircraft for
office space and assembly of radar equipment, and used/stored
chlorinated solvents. In 1991, the former building was demolshed and
three new buildings were built, and currently occupied are by
offices, freight transportation services companies, and other
commercial businesses. Soil vagor, coil and groundwater is kines (TCE)
and 1,2-dichloroethane (1,2-DCA), Off-Site investigation is on-going
for the delineation of the VOCs plume in soil and groundwater. Click here to access the California GeoTracker records for this facility: WATCH HOLDINGS, LLC/RAYTHEON COMPANY 11200 HINDRY AVENUE LOS ANGELES, CA 90045 SLIC: Region: Facility Status: Status Date: Global Id: STATE Open - Site Assessment 2003-08-14 00:00:00 SL0603712744 Global Id:
Lead Agency:
Lead Agency:
Lead Agency:
Lead Agency:
Lead New Case Number:
Latitude:
Longitude:
Case Vibore:
Local Agency:
Local Agency:
Folia Case Number:
Folia Case Number: LOS ANGELES RWQCB (REGION 4) Na 38230 is 3230 is 32 Site History

TC3139641.1s Page 270 of 351

Map ID		MAP FINDINGS		
Direction Distance				EDR I
Distance (f	ft.)Site		Database(s)	EPA II
	WATCH HOLDINGS,	LLC/RAYTHEON COMPANY (Continued) Later, the Site was occupied from 1965 to 1991 by office space and assembly of radar equipment, and chlorinated solvents. In 1991, the former building at demolished, and three new buildings were built and by offices, freight transportation services companies commercial businesses. Sell vapor, soil and ground with volatile organic compounds (VICS), mostly tri and 1,2-dichlorsethane (1,2-DCA). Off-Site investig for the delineation of the VICS pinue in soil and ground.	used/stored the Site was currently occup s, and other twater is impacte choloethylene (T ation is on-going	ed od CE)
	Click here to acc	ess the California GeoTracker records for this facility:		
95	WATCH HOLDINGS, 11200 HINDRY LOS ANGELES, CA		SLIC	S1060 N/A
	SLIC: Region: Facility Status: SLIC: Substance: Staff:	4 Site Assessment 1125 TCE Rebecca Chou		
96	5927 WEST IMPERIA LOS ANGELES, CA	L HIGHWAY	HMIRS	20011 N/A
		Click this hyperlink while viewing on your computer to access additional HMIRS detail in the EDR Site Report.		
96	5927 WEST IMPERIA	I HWY		20020 N/A
	LOS ANGELES, CA	Click this hyperlink while viewing on your computer to access additional HMIRS detail in the EDR Site Report.		
96	5927 WEST IMPERIA LOS ANGELES, CA	L HIGHWAY		20011 N/A
	,	Click this hyperlink while viewing on your computer to access additional HMIRS detail in the EDR Site Report.		

		MAP FINDINGS		
Map ID Direction Distance		ц		EDR ID Number
Distance (ft.	.)Site		Database(s)	EPA ID Number
96	5927 WEST IMPERIAL LOS ANGELES, CA	HIGHWAY	HMIRS	20017848 N/A
		Click this hyperlink while viewing on your computer to access additional HMIRS detail in the EDR Site Report.		
96	5927 WEST IMPERIAL LOS ANGELES, CA	HIGHWAY	HMIRS	200114913 N/A
		Click this hyperlink while viewing on your computer to access additional HMIRS detail in the EDR Site Report.		
96	5927 W IMPERIAL HW LOS ANGELES, CA	Υ	HMIRS	2001040608 N/A
		Click this hyperlink while viewing on your computer to access additional HMIRS detail in the EDR Site Report.		
96	5927 WEST IMPERIAL LOS ANGELES, CA	HIGHWAY	HMIRS	200113404 N/A
		Click this hypedink while viewing on your computer to access additional HMIRS detail in the EDR Site Report.		
96	5927 WEST IMPERIAL LOS ANGELES, CA	HIGHWAY	HMIRS	2001244 N/A
		Click this hyperlink while viewing on your computer to access additional HMIRS detail in the EDR Site Report.		

		MAP FINDINGS		
Map ID Direction Distance		MAF FINDINGS		EDR ID N
Distance (f	ft.)Site		Database(s)	EPA ID No
96	5927 IMPERIAL HWY LOS ANGELES, CA		HMIRS	97050595 N/A
		Click this hyperlink while viewing on your computer to access additional HMIRS detail in the EDR Site Report.		
96	5927 W IMPERIAL HW LOS ANGELES, CA	ıy	HMIRS	20020447 N/A
	LOS ANGELES, CA	Click this hypertlink while viewing on your computer to access additional HMIRS detail in the EDR Site Report.		
96	5927 WEST IMPERIAL LOS ANGELES, CA	HIGHWAY	HMIRS	20018047 N/A
		Click this hyperlink while viewing on your computer to access additional HMIRS detail in the EDR Site Report.		
96	5927 WEST IMPERIAL LOS ANGELES, CA	. HIGHWAY	HMIRS	20020454 N/A
		Click this hyperlink while viewing on your computer to access additional HMIRS detail in the EDR Site Report.		
96	5927 WEST IMPERIAL LOS ANGELES, CA	нwy	HMIRS	20018664 N/A
		Click this hyperlink while viewing on your computer to access additional HMIRS detail in the EDR Site Report.		

Map ID Direction Distance Distance (fr	чt.)Site	Databas	e(s)	EDR ID Number
96	5927 W IMPERIAL HIGHWAY LOS ANGELES, CA	НМ	IIRS	2001040613 N/A
	Click this hyperfinik while viewing on your computer to access additional HMIRS detail in the EDR Site Report.			
96	5927 WEST IMPERIAL HIGHWAY LOS ANGELES, CA Click this hyperlink while viewing on your computer to access	нм	IIRS	200113457 N/A
	additional HMIRS detail in the EDR Site Report.			
96	5927 WEST IMPERIAL HIGHWAY LOS ANGELES, CA Click this hyperlink while viewing on your computer to access	НМ	IIRS	200113456 N/A
	additional HMIRS detail in the EDR Site Report.			
96	5927 WEST IMPERIAL HIGHWAY LOS ANGELES, CA Click this hyperlink while viewing on your computer to access additional HMIRS detail in the EDR Site Report.	нм	IIRS	200113403 N/A
96	5927 W. IMPERIAL HIGHWAY LOS ANGELES. CA		IIRS	97030451 N/A
	Click this. hyperlink while viewing on your computer to access additional HMIRS detail in the EDR Site Report.			

		MAP FINDINGS		
Map ID Direction Distance Distance (I	(ft.)Site		Database(s)	EDR ID Numb
96	5927 IMPERIAL HWY		HMIRS	97031231 N/A
	LOS ANGELES, CA	Click this: hyperlink while viewing on your computer to access additional HMIRS detail in the EDR Site Report.		197
96	5927 WEST IMPERIAL LOS ANGELES, CA		HMIRS	20017347 N/A
		Click this hyperflink while viewing on your computer to access additional HMIRS detail in the EDR Site Report.		
96	5927 WEST IMPERIAL LOS ANGELES, CA		HMIRS	20017009 N/A
96	5927 WEST IMPERIAL LOS ANGELES, CA	Click. this hypertinia while viewing on your computer to access additional HMIRS detail in the EDR Site Report. HIGHWAY	HMIRS	20016166 N/A
	ESS ANGELES, GA	Click this hyperlink while viewing on your computer to access additional HMIRS detail in the EDR Site Report.		
96	5927 WEST IMPERIAL LOS ANGELES, CA		HMIRS	20017021 N/A
		Click. this. hypertlink while viewing on your computer to access additional HMIRS detail in the EDR Site Report.		
			TC3139641.1s	

Map ID Direction	MAP FINDINGS		EDR ID Numb
Distance (f	ft.)Site	Database(s)	EPA ID Numbe
96	5927 WEST IMPERIAL HIGHWAY LOS ANGELES, CA	HMIRS	20014897 N/A
	Click this hypadink while viewing on your computer to acces additional HMIRS detail in the EDR Site Report.	s	
96	5927 WEST IMPERIAL HWY LOS ANGELES, CA	HMIRS	2002078442 N/A
	Click this hypedials while viewing on your computer to acces additional HMIRS detail in the EDR Site Report.	s	
96	5927 W IMPERIAL HWY LOS ANGELES, CA Click this hyperlink while viewing on your computer to acces additional HMIRS detail in the EDR Site Report.	HMIRS	2002045465 N/A
96	5927 W IMPERIAL HIGHWAY LOS ANGELES, CA	HMIRS	97071218 N/A
	Click this hyperlink while viewing on your computer to acces additional HMIRS detail in the EDR Site Report.	s	
96	5927 WEST IMPERIAL HIGHWAY LOS ANGELES, CA	HMIRS	2002081628 N/A
	Click this hyperlink while viewing on your computer to access additional HMIRS detail in the EDR Site Report.	s	

Map ID Direction	MAP FINDINGS		EDR ID
Distance (f	I.)Site	Database(s)	EPA ID
96	5927 WEST IMPERIAL HIGHWAY LOS ANGELES, CA	HMIRS	2001679 N/A
	Click this hyperlink while viewing on your computer to access additional HMIRS detail in the EDR Site Report.		
96	5927 W IMPERIAL HIGHWAY LOS ANGELES, CA Click this hyperlink while viewing on your computer to access		9900008 N/A
96	5927 W. IMPERIAL HWY 5927 W. IMPERIAL HWY LOS ANGELES, CA 90045 Click this hyperlink while viewing on your computer to access additional HMIRS detail in the EDR Site Report.	—— HMIRS	2010110 N/A
96	5927 W IMPERIAL HWY LOS ANGELES, CA Click this hyperlink while viewing on your computer to access additional HMIRS detail in the EDR Site Report.	— HMIRS	9502044 N/A
96	5927 W IMPERIAL HWY 5927 W IMPERIAL HWY LOS ANGELES, CA 90045 Click this hyperlink while viewing on your computer to access	HMIRS	2010110 N/A

Map ID Direction Distance Distance (f	MAP FINDINGS	Database(s)	EDR ID Number
96	5927 W IMPERIAL HIGHWAY LOS ANGELES, CA Click this hyperlink while viewing on your computer to access	HMIRS	97061019 N/A
96	additional HMIRS detail in the EDR Site Report.	HMIRS	95110988
	5927 W IMPERIAL HWY LOS ANGELES, CA Click this hyperlink while viewing on your computer to access additional HMIRS detail in the EDR Site Report.		N/A
96	5927 WEST IMPERIAL HIGHWAY LOS ANGELES, CA Click this hyperlink while viewing on your computer to access additional HMIRS detail in the EDR Site Report.	HMIRS	20014896 N/A
96	5927 WEST IMPERIAL HIGHWAY LOS ANGELES, CA Click this hypedink while viewing on your computer to access additional HMIRS detail in the EDR Site Report.	HMIRS	20014898 N/A
96	5927 WEST IMPERIAL HIGHWAY LOS ANGELES, CA Click this typedinity while viewing on your computer to access additional HMIRS detail in the EDR Site Report.	HMIRS	20014968 N/A

TC3139641.1s Page 280 of 351

Map ID Direction		MAP FINDINGS		EDR ID Numbe
Distance Distance	(ft.)Site		Database(s)	EPA ID Numbe
96	5927 W IMPERIAL HW 5927 W IMPERIAL HW LOS ANGELES, CA	VY	HMIRS	2008433878 N/A
		Click this hypertink while viewing on your computer to access additional HMIRS detail in the EDR Site Report.		
96	5927 W IMPERIAL HW	ıy	HMIRS	9999081514 N/A
		Click this hypertlink while viewing on your computer to access additional HMIRS detail in the EDR Site Report.		
96	5927 W IMPERIAL HIG LOS ANGELES, CA	энwаү	HMIRS	2001010094 N/A
	EGG ANGLELS, CA	Click this hypertiak while viewing on your computer to access additional HMIRS detail in the EDR Site Report.		
96	5927 W IMPERIAL HW 5927 W IMPERIAL HW LOS ANGELES, CA	ry I'Y	HMIRS	2008436476 N/A
		Click this hyperlink while viewing on your computer to access additional HMIRS detail in the EDR Site Report.		
96	5927 IMPERIAL HWY LOS ANGELES, CA		HMIRS	94061340 N/A
		Click this hyperlink while viewing on your computer to access additional HMIRS detail in the EDR Site Report.		
			TC3139641.1s	Page 282 of 3

Map ID		MAP FINDINGS		
Direction Distance Distance (f	t.)Site		Database(s)	EPA ID Number
96	5927 WEST IMPERIAL LOS ANGELES, CA		HMIRS	2003126480 N/A
		Click this hyperflink while viewing on your computer to access additional HMIRS detail in the EDR Site Report.		
96	5927 W IMPERIAL HIG LOS ANGELES, CA	SHWAY Click this hyperlink while viewing on your computer to access	HMIRS	2003129839 N/A
		Luck ms. rypedrata while viewing on your computer to access additional HMIRS detail in the EDR Site Report.		
96	5927 WEST IMPERIAL LOS ANGELES, CA		HMIRS	2003135212 N/A
		Click this typedflink while viewing on your computer to access additional HMIRS detail in the EDR Site Report.		
96	5927 W IMPERIAL HV LOS ANGELES, CA	YY Click this hyperlink while viewing on your computer to access	HMIRS	2001030674 N/A
		additional HMIRS detail in the EDR Site Report.		
96	5927 W IMPERIAL HIG LOS ANGELES, CA		HMIRS	2004050789 N/A
		Clink this hyperlink while viewing on your computer to access additional HMIRS detail in the EDR Site Report.		

Map ID Direction	MAP FINDINGS		EDR ID Nu
Distance Distance	1	Database(s)	EPA ID Nu
96	5927 W IMPERIAL HWY 5927 W IMPERIAL HWY LOS ANGELES, CA	HMIRS	200844049 N/A
	<u>Click this hyperlink</u> while viewing on your computer to access additional HMIRS detail in the EDR Site Report.		
96	5927 W IMPERIAL HWY 5927 W IMPERIAL HWY LOS ANGELES, CA	HMIRS	200843177 N/A
	Click this hyperlink while viewing on your computer to access additional HMIRS detail in the EDR Site Report.		
96	5927 W IMPERIAL HWY 5927 W IMPERIAL HWY LOS ANGELES, CA	HMIRS	200844365 N/A
	Click this hyperlink while viewing on your computer to access additional HMIRS detail in the EDR Site Report.		
96	5927 W IMPERIAL HWY LOS ANGELES, CA	HMIRS	94120953 N/A
	Click this hyperlink while viewing on your computer to access additional HMIRS detail in the EDR Site Report.		
96	5927 W IMPERIAL HWY LOS ANGELES, CA	HMIRS	200101010 N/A
	Click this hyperlink while viewing on your computer to access additional HMIRS detail in the EDR Site Report.		

MAP FINDINGS Map ID Direction Distance Distance (ft.)Site EDR ID Number Database(s) EPA ID Number HMIRS 2005010254 N/A 5927 WEST IMPERIAL HWY LOS ANGELES, CA Click this hyperlink while viewing on your computer to access additional HMIRS detail in the EDR Site Report. HMIRS 97071219 N/A 5927 W IMPERIAL HIGHWAY LOS ANGELES, CA Click this hyperlink while viewing on your computer to access additional HMIRS detail in the EDR Site Report. 96 HMIRS 9999091656 N/A 5927 W IMPERIAL HWY LOS ANGELES, CA Click this hyperlink while viewing on your computer to access additional HMIRS detail in the EDR Site Report. HMIRS 2004060296 N/A 5927 W. IMPERIAL HWY LOS ANGELES, CA Click this hyperlink while viewing on your computer to access additional HMIRS detail in the EDR Site Report. 96 HMIRS 20011909 N/A 5927 WEST IMPERIAL HIGHWAY LOS ANGELES, CA Click this hyperlink while viewing on your computer to access additional HMIRS detail in the EDR Site Report.

TC3139641.1s Page 285 of 351

Map ID Direction Distance Distance (ft)Site	Database(s)	EDR ID Num
Distance (ft	<u>)Site</u>	Database(s)	EPA ID Nun
96			
	5927 WEST IMPERIAL HWY LOS ANGELES, CA Click this hyperlink while viewing on your computer to access	HMIRS	9611037711 N/A
	additional HMIRS detail in the EDR Site Report.		
96	5927 W IMPERIAL HWY LOS ANGELES, CA Click this hyperlink while viewing on your computer to access	HMIRS	2002083557 N/A
	additional HMIRS detail in the EDR Site Report.		
96	5927 WEST IMPERIAL HIGHWAY LOS ANGELES, CA Click this hyperlink while viewing on your computer to access additional HMIRS detail in the EDR Site Report.	HMIRS	20011906 N/A
96	5927 WEST IMPERIAL HWY LOS ANGELES, CA Click this hyperlink while viewing on your computer to access additional HMIRS detail in the EDR Site Report.	HMIRS	200116066 N/A
96	5927 WEST IMPERIAL HWY LOS ANGELES, CA Click-this-typerlink while viewing on your computer to access additional HMIRS detail in the EDR Site Report.	HMIRS	9611037710 N/A

Map ID Direction Distance	4		EDR ID Nur
Distance (f	t.)Site	Database(s)	EPA ID Nur
96	5927 W IMPERIAL HWY 5927 W IMPERIAL HWY LOS ANGELES, CA	HMIRS	200570403 N/A
	Click this hypedink while viewing on your computer to access additional HMIRS detail in the EDR Site Report.		
96	5927 W IMPERIAL HWY 5927 W IMPERIAL HWY LOS ANGELES, CA	HMIRS	2007435412 N/A
	Clirk this hyperflink while viewing on your computer to access additional HMIRS detail in the EDR Site Report.		
96	5927 WEST IMPERIAL HIGHWAY LOS ANGELES, CA	HMIRS	2001011278 N/A
	Click this hyperflink while viewing on your computer to access additional HMIRS detail in the EDR Site Report.		
96	5927 W IMPERIAL HWY 5927 W IMPERIAL HWY LOS ANGELES, CA	HMIRS	2005708630 N/A
	Clirk this typerflink while viewing on your computer to access additional HMIRS detail in the EDR Site Report.		
96	5927 W IMPERIAL HWY 5927 W IMPERIAL HWY LOS ANGELES, CA	HMIRS	200743836 N/A
	Click this hyperlink while viewing on your computer to access additional HMIRS detail in the EDR Site Report.		

MAP FINDINGS Map ID Direction Distance Distance (ft.)Site EDR ID Number Database(s) EPA ID Number HMIRS 20014895 N/A 5927 WEST IMPERIAL HIGHWAY LOS ANGELES, CA Click this hyperlink while viewing on your computer to access additional HMIRS detail in the EDR Site Report. 5927 IMPERIAL HWY LOS ANGELES, CA 96 HMIRS 20011195 N/A 5927 WEST IMPERIAL HIGHWAY LOS ANGELES, CA <u>Click this hyperlink</u> while viewing on your computer to access additional HMIRS detail in the EDR Site Report. HMIRS 2001011255 N/A 5927 W IMPERIAL HWY LOS ANGELES, CA Click this hyperlink while viewing on your computer to access additional HMIRS detail in the EDR Site Report. 5927 W IMPERIAL HWY 5927 W IMPERIAL HWY LOS ANGELES, CA HMIRS 2007433261 N/A Click this hyperlink while viewing on your computer to access additional HMIRS detail in the EDR Site Report.

MAP FINDINGS Map ID Direction Distance Distance (ft.)Site EDR ID Number Database(s) EPA ID Number 5927 W IMPERIAL HWY 5927 W IMPERIAL HWY LOS ANGELES, CA HMIRS 2007437526 N/A Click this hyperlink while viewing on your computer to access additional HMIRS detail in the EDR Site Report. 5927 W IMPERIAL HWY 5927 W IMPERIAL HWY LOS ANGELES, CA HMIRS 2007439661 N/A 5927 W. IMPERIAL HIGHWAY 5927 W. IMPERIAL HIGHWAY LOS ANGELES, CA 96 HMIRS 2007445398 N/A Click this hyperlink while viewing on your computer to access additional HMIRS detail in the EDR Site Report. 5927 W. IMPERIAL HWY. 5927 W. IMPERIAL HWY. LOS ANGELES, CA 90045 HMIRS 2010107495 N/A Click this hyperlink while viewing on your computer to access additional HMIRS detail in the EDR Site Report. 96 HMIRS 2000100400 N/A 5927 W IMPERIAL HIGHWAY LOS ANGELES, CA Click this hyperlink while viewing on your computer to access additional HMIRS detail in the EDR Site Report.

TC3139641.1s Page 286 of 351

TC3139641.1s Page 288 of 351

Map ID Direction Distance Distance (ft.)Site	MAP FINDINGS	Database(s)	EDR ID Nu
96	5927 W IMPERIAL HIG LOS ANGELES, CA		HMIRS	200010040 N/A
		Click this hyparlink while viewing on your computer to access additional HMIRS detail in the EDR Site Report.		
96	5927 WEST IMPERIAL LOS ANGELES, CA	.HWY. Click this hyperlink while viewing on your computer to access additional HMIRS detail in the EDR Site Report.	HMIRS	200008098 N/A
96		Sudding at 1 min C Sudding and ECA One Aspect	HMIRS	200008081
30	5927 W IMPERIAL HW LOS ANGELES, CA	Y Click this hyperlink while viewing on your computer to access additional HMIRS detail in the EDR Site Report.	Timiko	N/A
96	5927 W IMPERIAL HIG LOS ANGELES, CA		HMIRS	999906150 N/A
		Click this typerflink while viewing on your computer to access additional HMIRS detail in the EDR Site Report.		
96	5927 WEST IMPERIAL LOS ANGELES, CA	HIGHWAY	HMIRS	200002861 N/A
		Click this typertlink while viewing on your computer to access additional HMIRS detail in the EDR Site Report.		
			TC3139641.1s	

MAP FINDINGS Map ID Direction Distance Database(s) EPA ID Number 5927 IMPERIAL HIGHWAY LOS ANGELES, CA Click this hyperlink while viewing on your computer to access additional HMIRS detail in the EDR Site Report. 5927 W IMPERIAL HWY 5927 W IMPERIAL HWY LOS ANGELES, CA 96 HMIRS 2008447048 N/A Click this hyperlink while viewing on your computer to access additional HMIRS detail in the EDR Site Report. 96 HMIRS 2000028612 N/A 5927 WEST IMPERIAL HIGHWAY LOS ANGELES, CA Click this hyperlink while viewing on your computer to access additional HMIRS detail in the EDR Site Report. 5927 W IMPERIAL HWY LOS ANGELES, CA Click this hyperlink while viewing on your computer to access additional HMIRS detail in the EDR Site Report. 5927 W. IMPERIAL HWY 5927 W. IMPERIAL HWY LOS ANGELES, CA 90045 96 HMIRS 2009046671 N/A Click this hyperlink while viewing on your computer to access additional HMIRS detail in the EDR Site Report.

MAP FINDINGS Map ID Direction Distance Distance (ft.)Site EDR ID Number HMIRS 2000080388 5927 WEST IMPERIAL HWY LOS ANGELES, CA Click this hyperlink while viewing on your computer to access additional HMIRS detail in the EDR Site Report. 5927 W IMPERIAL HIGHWAY LOS ANGELES, CA HMIRS 9999050312 N/A 5927 WEST IMPERIAL HIGHWAY LOS ANGELES, CA <u>Click this hyperlink</u> while viewing on your computer to access additional HMIRS detail in the EDR Site Report. HMIRS 9999072018 N/A 5927 W. IMPERIAL HWY LOS ANGELES, CA Click this hyperlink while viewing on your computer to access additional HMIRS detail in the EDR Site Report. HMIRS 2000028613 N/A 5927 WEST IMPERIAL HIGHWAY LOS ANGELES, CA Click this hyperlink while viewing on your computer to accadditional HMIRS detail in the EDR Site Report.

MAP FINDINGS Map ID Direction EDR ID Number Database(s) EPA ID Number HMIRS 2000028611 5927 WEST IMPERIAL HIGHWAY LOS ANGELES, CA Click this hyperlink while viewing on your computer to access additional HMIRS detail in the EDR Site Report. 5927 W. IMPERIAL HWY 5927 W. IMPERIAL HWY LOS ANGELES, CA 90045 5927 W IMPERIAL HWY 5927 W IMPERIAL HWY LOS ANGELES, CA 96 HMIRS 2008444713 N/A Click this hyperlink while viewing on your computer to access additional HMIRS detail in the EDR Site Report. 5927 W. IMPERIAL HWY 5927 W. IMPERIAL HWY LOS ANGELES, CA 90045 Click this hyperlink while viewing on your computer to access additional HMIRS detail in the EDR Site Report. 5927 W. IMPERIAL HWY 5927 W. IMPERIAL HWY LOS ANGELES, CA 90045 96 HMIRS 2009047158 N/A Click this hyperlink while viewing on your computer to access additional HMIRS detail in the EDR Site Report.

TC3139641.1s Page 292 of 351

TC3139641.1s Page 293 of 351

MAP FINDINGS Map ID Database(s) EPA ID Number 5927 W IMPERIAL HWY 5927 W IMPERIAL HWY LOS ANGELES, CA 90045 Click this hyperlink while viewing on your computer to access additional HMIRS detail in the EDR Site Report. HMIRS 97100161 N/A 5927 WEST IMPERIAL HIGHWAY LOS ANGELES, CA Click this hyperlink while viewing on your computer to ac additional HMIRS detail in the EDR Site Report. 5927 W IMPERIAL HWY 5927 W IMPERIAL HWY LOS ANGELES, CA 90045 HMIRS 2009057801 Click this hyperlink while viewing on your computer to access additional HMIRS detail in the EDR Site Report. 5927 W IMPERIAL HWY 5927 W IMPERIAL HWY LOS ANGELES, CA 90045 Click this hyperlink while viewing on your computer to access additional HMIRS detail in the EDR Site Report. HMIRS 2000023728 N/A 5927 WEST IMPERIAL HWY LOS ANGELES, CA Click this hyperlink while viewing on your computer to access additional HMIRS detail in the EDR Site Report. TC3139641.1s Page 294 of 351


MAP FINDINGS Map ID Direction EDR ID Number 5927 W. IMPERIAL HWY 5927 W. IMPERIAL HWY LOS ANGELES, CA 90045 HMIRS 2009058337 Click this hyperlink while viewing on your computer to access additional HMIRS detail in the EDR Site Report. 5927 W IMPERIAL HWY LOS ANGELES, CA 96 HMIRS 9999010314 N/A 5927 WEST IMPERIAL HWY LOS ANGELES, CA Click this hyperlink while viewing on your computer to access additional HMIRS detail in the EDR Site Report. 5927 W IMPERIAL HWY 5927 W IMPERIAL HWY LOS ANGELES, CA 90045 Click this hyperlink while viewing on your computer to access additional HMIRS detail in the EDR Site Report. HMIRS 9998120867 N/A 5927 WEST IMPERIAL HIGHWAY LOS ANGELES, CA Click this hyperlink while viewing on your computer to access additional HMIRS detail in the EDR Site Report.

MAP FINDINGS Map ID Direction EDR ID Number EPA ID Number HMIRS 9998090940 5927 WEST IMPERIAL HWY LOS ANGELES, CA Click this hyperlink while viewing on your computer to access additional HMIRS detail in the EDR Site Report. HMIRS 2000023727 N/A 5927 WEST IMPERIAL HWY LOS ANGELES, CA 96 HMIRS 9998090939 N/A 5927 WEST IMPERIAL HWY LOS ANGELES, CA Click this hyperlink while viewing on your computer to access additional HMIRS detail in the EDR Site Report. 5927 IMPERIAL HWY LOS ANGELES, CA Click this hyperlink while viewing on your computer to access additional HMIRS detail in the EDR Site Report. 5927 W. IMPERIAL HWY 5927 W. IMPERIAL HWY LOS ANGELES, CA 90045 96 HMIRS 2010107025 N/A Click this hyperlink while viewing on your computer to access additional HMIRS detail in the EDR Site Report.

TC3139641.1s Page 295 of 351

TC3139641.1s Page 297 of 351

TC3139641.1s Page 296 of 351



MAP FINDINGS Map ID Direction Distance Database(s) EPA ID Number 5927 W IMPERIAL HWY 5927 W IMPERIAL HWY LOS ANGELES, CA 90045 Click this hyperlink while viewing on your computer to access additional HMIRS detail in the EDR Site Report. 96 HMIRS 9900009005 N/A 5927 W. IMPERIAL HWY LOS ANGELES, CA Click this hyperlink while viewing on your computer to ac additional HMIRS detail in the EDR Site Report. FLYING TIGERS FREIGHT 5927 IMPERIAL LOS ANGELES, CA 90045 HIST CORTESE \$103557170 SLIC N/A 96 CORTESE: CORTESE Region: Facility County Code: Reg By: Reg Id: 19 LTNKA 900450061 LIC: 4
Region: 4
Facility Status: No further action required
SLIC: 0359 HMIRS 9900004293 N/A 5927 WEST IMPERIAL HIGHWAY LOS ANGELES, CA <u>Click this hyperlink</u> while viewing on your computer to access additional HMIRS detail in the EDR Site Report.

MAP FINDINGS Map ID Direction EDR ID Number EPA ID Number 5927 W IMPERIAL HIGHWAY LOS ANGELES, CA Click this hyperlink while viewing on your computer to access additional HMIRS detail in the EDR Site Report. 5927 W. IMPERIAL HWY 5927 W. IMPERIAL HWY LOS ANGELES, CA 90045 HMIRS 2010106384 96 HMIRS 9900002113 N/A 5927 IMPERIAL HIGHWAY LOS ANGELES, CA Click this hyperlink while viewing on your computer to access additional HMIRS detail in the EDR Site Report. 5927 WEST IMPERIAL HWY Click this hyperlink while viewing on your computer to access additional HMIRS detail in the EDR Site Report. HMIRS 2000021795 N/A 5927 WEST IMPERIAL HIGHWAY LOS ANGELES, CA Click this hyperlink while viewing on your computer to access additional HMIRS detail in the EDR Site Report.

MAP FINDINGS Map ID Direction EDR ID Number ise(s) EPA ID Number HMIRS 2000023668 5927 IMPERIAL HWY LOS ANGELES, CA Click this hyperlink while viewing on your computer to access additional HMIRS detail in the EDR Site Report. HMIRS 2000021796 N/A 5927 WEST IMPERIAL HIGHWAY LOS ANGELES, CA 5927 W IMPERIAL HWY 5927 W IMPERIAL HWY LOS ANGELES, CA 90045 96 HMIRS 2010107450 N/A Click this hyperlink while viewing on your computer to access additional HMIRS detail in the EDR Site Report. 5927 W IMPERIAL HWY LOS ANGELES, CA Click this hyperlink while viewing on your computer to access additional HMIRS detail in the EDR Site Report. 96 HMIRS 92100638 N/A 5927 WEST IMPERIAL HIGHWAY LOS ANGELES, CA Click this hyperlink while viewing on your computer to access additional HMIRS detail in the EDR Site Report. TC3139641.1s Page 301 of 351

TC3139641.1s Page 300 of 351

TC3139641.1s Page 302 of 351 MAP FINDINGS Map ID Direction EDR ID Number EPA ID Number HMIRS 91090572 5927 IMPERIAL HWY LOS ANGELES, CA Click this hyperlink while viewing on your computer to access additional HMIRS detail in the EDR Site Report. 5927 WEST IMPERIAL HWY LOS ANGELES, CA 96 HMIRS 9900010618 N/A Click this hyperlink while viewing on your computer to access additional HMIRS detail in the EDR Site Report. 5927 W IMPERIAL HWY LOS ANGELES, CA Click this hyperlink while viewing on your computer to access additional HMIRS detail in the EDR Site Report. HMIRS 9900012847 N/A 5927 W IMPERIAL HWY LOS ANGELES, CA Click this hyperlink while viewing on your computer to access additional HMIRS detail in the EDR Site Report.

MAP FINDINGS

Click this hyperlink while viewing on your computer to access additional HMIRS detail in the EDR Site Report.

Click this hyperlink while viewing on your computer to ac additional HMIRS detail in the EDR Site Report.

Click this hyperlink while viewing on your computer to access additional HMIRS detail in the EDR Site Report.

Click this hyperlink while viewing on your computer to access additional HMIRS detail in the EDR Site Report.

Click this hyperlink while viewing on your computer to access additional HMIRS detail in the EDR Site Report.

Database(s) EPA ID Number

HMIRS 2000017880 N/A

HMIRS 2000021379

HMIRS 9998081385 N/A

Map ID

Distance (ft.)Site

5927 WEST IMPERIAL HIGHWAY LOS ANGELES, CA

5927 WEST IMPERIAL HWY LOS ANGELES, CA

5927 WEST IMPERIAL HWY LOS ANGELES, CA

5927 W. IMPERIAL HIGHWAY LOS ANGELES, CA

5927 W. IMPERIAL HIGHWAY LOS ANGELES, CA

MAP FINDINGS Map ID Direction EDR ID Number ase(s) EPA ID Number HMIRS 9900015027 5927 IMPERIAL HIGHWAY LOS ANGELES, CA Click this hyperlink while viewing on your computer to access additional HMIRS detail in the EDR Site Report. HMIRS 9998031311 N/A 5927 WEST IMPERIAL HIGHWAY LOS ANGELES, CA 96 HMIRS 9900015590 N/A 5927 W IMPERIAL HWY LOS ANGELES, CA Click this hyperlink while viewing on your computer to access additional HMIRS detail in the EDR Site Report. 5937 WEST IMPERIAL HIGHWAY LOS ANGELES, CA Click this hyperlink while viewing on your computer to access additional HMIRS detail in the EDR Site Report. 96 HMIRS 2002034049 N/A 5937 WEST IMPERIAL HIGHWAY LOS ANGELES, CA Click this hyperlink while viewing on your computer to access additional HMIRS detail in the EDR Site Report. TC3139641.1s Page 305 of 351

96 HMIRS 9998060003 5927 WEST IMPERIAL HIGHWAY LOS ANGELES, CA Click this hyperlink while viewing on your computer to ac additional HMIRS detail in the EDR Site Report.

TC3139641.1s Page 304 of 351

EDR ID Number Distance (ft.)Site Database(s) EPA ID Number

GARRETT AVIATION SVCS. - CFC AVIATION SVCS. 6201 W. IMPERIAL HIGHWAY LOS ANGELES, CA 90045

ENVIROSTOR: NVIROSTOR: Site Type: Site Type Detailed: Acres: NPL: Regulatory Agencies: Lead Agency: Program Manager: Supervisor: Division Branch: Facility ID: Site Code: Assembly: Senate: Not reported NO NONE SPECIFIED NONE SPECIFIED Not reported Not reported Cleanup Cypress 71003374 Not reported 53 28 Not reported Assembly:
Senate:
Special Program:
Status:
Status Date:
Restricted Use:
Site Mgmt. Req.:
Funding:
Latitude:
Longitude:
APN:
Past Use: 28 Not reported Not reported Not reported NO NONE SPECIFIED NONE SPECIFIED
Not reported
33.931483200000002
-118.4187418000001
NONE SPECIFIED
NONE SPECIFIED
NONE SPECIFIED
NONE SPECIFIED

APN:
Past Use:
Potential COC:
Confirmed COC:
Potential Description:
Alias Name:
Alias Type:
Alias Name:
Alias Type: NONE SPECIFIED

NONE SPECIFIED

CA0000546630

EPA Identification Number

71003574

Envirostor ID Number

Completed Info: Completed Area Name: Completed Sub Area Name: Completed Document Type: Not reported Not reported Not reported Not reported Not reported Completed Date: Comments: Future Area Name: Future Sub Area Name:

Not reported Future Document Type: Future Due Date: Schedule Area Name: Schedule Sub Area Nam Schedule Document Type: Schedule Due Date:

Map ID Direction Distance Distance (ft.)Site Database(s) EPA ID Number GARRETT AIRESEARCH (Continued)

MAP FINDINGS

Not reported

Other 1950-01-01 00:00:00 Leak Reported Action Type: Date: Action:

LUST REG 4: Region: Regional Board: County: facid: Status: 4 04 Los Angeles 900450570 Case Closed

Staff: Local Agency: Cross Street: Enforcement Type: Date Leak Discovered: Date Leak First Reported: Not reported 9/3/1986

7/24/1987 Date Leak First Reported:
Date Leak Record Entered: 8/14/1987
Date Confirmation Began: Not reported
Date Leak Stopped: Not reported
Date Case Last Changed on Database: 12/6/1996

Date Case Last Changed on Database:
Date the Case was Closed:
Move Leak Stopped: Not reported
Gause of Leak: UNK
Leak Source: UNK
Operator: OLD CASENC
Water System: Not reported
Approx. Dist To Production Well (ft):
Source: Of Jeanup Funding: OM 12/6/19
OM Not reported
UNK
UNK
OLD CASENO WAS 005058 12/6/1996

15361 511333526333633489755481

15361.51133 UNK I: Not reported Approx. Dist To Production Well (ft): Source of Cleanup Funding: Preliminary Site Assessment Workplan Preliminary Site Assessment Began: Pollution Characterization Began: Remediation Plan Submitted: Remedial Action Underway:
Post Remedial Action Monitoring Began:
Enforcement Action Date:
Historical Max MTBE Date:

Historical Max MTBE Date:
Hist Max MTBE Conc in Groundwater.
Hist Max MTBE Conc in Soil:
Significant Interim Remedial Action Tal
GW Qualifier: Not report
Soil Qualifier: Not report
Overe Contact: Not report
Owner Contact: Not report
Responsible Party: AIRESEAI
RP Address: 6201 W IM
Program: In Solutionwater: Not reported In Solit In Solit

Program: Lat/Long:

TC3139641.1s Page 308 of 351

EDR ID Number

S103891107

CHMIRS \$100219830

EDR ID Numbe

TC3139641.1s Page 306 of 351

TC3139641.1s Page 307 of 351

MAP FINDINGS Map ID Direction Distance Distance (ft.)Site EDR ID Number Database(s) EPA ID Number

GARRETT AIRESEARCH HIST CORTESE \$105024630 6201 IMPERIAL LOS ANGELES, CA 90045

> CORTESE: Region: Facility County Code: Reg By: Reg Id: CORTESE 19 LTNKA 900450570

97 GARRETT AIRESEARCH LUST \$103891107 6201 IMPERIAL HWY E WESTCHESTER, CA 90045

LUST: Region: Global Id: STATE T0603701073 Global Id:
Latitude:
Longitude:
Case Type:
Status:
Status Date:
Lead Agency:
Case Worker:
Case Worker:
Case Worker:
Case Worker:
FIG Location:
Potential Modia Affect:
Potential Contaminants of Concern:
Site History: T0603701073
33.931002
-118.4177399
LUST Cleanup Site
Completed - Case Closed
1996-12-06 00:00:00
LOS ANGELES, CITY OF EL LOS ANGELES, CITY OF 900450570 Not reported Not reported Site History: Not reported

Click here to access the California GeoTracker records for this facility:

Click field to access

LUST:
Global Id:
Contact Type:
Contact Name:
Organization Name:
Address:
City: T0603701073
Regional Board Caseworker
YUE RONG
LOS ANSELES RWQCB (REGION 4)
320 W. 4TH ST., SUITE 200
Los Angeles
Vrgnoßwelschart. T0603701073 yrong@waterboards.ca.gov Not reported Global Id: T0603701073

Contact Type: Contact Name: Organization Name Address: Local Agency Caseworker ELOY LUNA LOS ANGELES, CITY OF 200 North Main Street, Suite 1780 LOS ANGELES eloy.luna@lacity.org Not reported


LUST: Global Id: Action Type: Date: Action:

T0603701073 Other 1950-01-01 00:00:00 Leak Discovery Global Id: T0603701073

MAP FINDINGS Map ID Direction Distance Distance (ft.)Site Database(s) EPA ID Number GARRETT AIRESEARCH (Continued) PEJ Not reported Not reported Not reported Not reported Not reported Not reported Local Agency Staff: Beneficial Use: Priority: Cleanup Fund Id: Suspended: Assigned Name: Summary: 98 6041 W. IMPERIAL HWY LOS ANGELES, CA 90045 CHMIRS: OES Incident Number OES notification: 9010719 Not reported Not reported Not reported 23-APR-90 23-APR-90

OES Incident Number: 9010719
OES notification: Not reported OES Date OES notification: Not reported Incident Date: Not reported Incident Date: 23-APR-90
Property Use: 500
Agency Ind Number: 500
Agency Ind Number: 19105
Agency Incident Number: 1515
Time Completed: 1530
Surrounding Area: Not reported OES Date Vehicle Id Number: CA/DOT/PUC/ICC Number: Not reported Not reported CA/DOT/PUC/ICC Number: Company Name: Reporting Officer Name/ID: Report Date: Comments: Facility Telephone: Waterway: Spill Site: Cleanup By: Containment: What Happened: Type: Measure: TIM KEPHART F327-A 22-APR-90 22-APrk-9u N 213 485-6003 Not reported Not reported

TC3139641.1s Page 309 of 351



MAP FINDINGS Map ID Direction EDR ID Number Database(s) EPA ID Number 6555 W IMPERIAL HWY 6555 W IMPERIAL HWY LOS ANGELES, CA 90045 Click this hyperlink while viewing on your computer to access additional ERNS detail in the EDR Site Report. 100 HMIRS 9900009841 N/A 6555 WEST IMPERIAL HWY LOS ANGELES, CA Click this hyperlink while viewing on your computer to access additional HMIRS detail in the EDR Site Report. HMIRS 9999080690 N/A 6555 WEST IMPERIAL HWY LOS ANGELES, CA Click this hyperlink while viewing on your computer to access additional HMIRS detail in the EDR Site Report. CHMIRS S103983048 N/A 2005 WEST IMPERIAL
208 ANGELES, CA 90045
CHMIRS:
OES Incident Number:
OES notification:
OES Ostification:
OES Date:
OES Traite:
Incident Date:
Incident Date:
Proport Use:
Agency Incident Number:
Time Notified:
Time Completed:
Surrounding Area:
Estimated Temperature:
Property Management:
Special Studies 2:
Special Studies 2:
Special Studies 3:
Special Studies 3:
Special Studies 3:
Special Studies 5:
Special Studies 5:
Special Studies 6:
Special Studies 8:
Special St 6555 WEST IMPERIAL LOS ANGELES, CA 90045 99-2887 7/9/199908:18:02 PM Not reported Special Studies 6: Not reported More Than Two Substances Involved?: Resp Agncy Personel # Of Decontaminated: Responding Agency Personel # Of Injuries: TC3139641.1s Page 312 of 351

MAP FINDINGS Map ID Direction Distance Distance (ft.)Site EDR ID Number Database(s) EPA ID Number PAN AMERICAN WORLD AIRWAYS, INC 6501 W IMPERIAL HWY EL SEGUNDO, CA 90045 LUST S109117692 EL SEGUNDO, CA 90045

LUST:
Region:
Global Id:
T0603727663
Latitude:
33.391811
Longitude:
418.400241
Loss Type:
LUST Cleanup Site
Status:
Open - Remediation
Status Date:
1995-084 70 000.00
Lead Agency:
LOS ANGELES, CITY OF
Case Worker:
TP
Local Agency:
LOS ANGELES, CITY OF
B Gase Number:
Attraction Status Date:
LOC Case Number:
Not reported
LOC Case Number:
Not reported
Potential Contaminants of Concern:
Waste Oil / Motor / Hydraulic / Lubricating
Site History:
Not reported
Not reported Click here to access the California GeoTracker records for this facility Click field to access

LUST:
Global Id:
Contact Type:
Contact Name:
Organization Name:
Address:
City: T0603727663 Local Agency Caseworker TERRENCE PALMER LOS ANGELES, CITY OF 221 N FIGUEROA ST STE 1500 LOS ANGELES Not reported City: Email: Phone Number: 2134826520 Global Id: Contact Type: Contact Name: Organization Name: Address: T0603727663
Regional Board Caseworker
YUE RONG
LOS ANGELES RWOCB (REGION 4)
320 W. 4TH ST., SUITE 200
Los Angeles
yrong@waterboards.ca.gov
Not reported City: Email: Phone Number: LUST: Global Id: Action Type: Date: Action: T0603727663 1950-01-01 00:00:00 Leak Discovery Global Id: T0603727663 Action Type: Date: Action: Other 1950-01-01 00:00:00 Leak Reported

MAP FINDINGS Map ID Direction Distance Distance (ft.)Site EDR ID Number Database(s) EPA ID Number (Continued) S103983048 Responding Agency Personel # Of Fatalities: Not reported Others Number Of Injuries: Not reported Others Number Of Injuries: Not reported Others Number Of Fatalities: Not reported Vehicle Makey Personer: Not reported Vehicle Cleanse Number: Not reported Vehicle State: Not reported V Not reported Unknown Not reported Vehicle Id Number: CA/DOT/PUC/ICC Number: CATDOT/PGC/ICC Number:
Company Name:
Reporting Officer Name/ID:
Report Date:
Comments:
Facility Telephone:
Waterway Involved:
Waterway:
Spill Site:
Cleanup By:
Containment: Containment: What Happened: Type: Measure: Measure:
Other:
Date/Time:
Year:
Agency:
Incident Date:
Admin Agency:
Amount:
Contained:
Site Type:
E Date:
Substance:
Quantity Released:
BBLS:
Cups: Not reported Not reported 1999 Aero Ground Aero Ground 7/9/199912:00:00 AM Not reported Not reported Yes Industrial Plant Cups: CUFT: Gallons: Grams: Pounds: Pounds: Liters: Ounces: Pints: Quarts: Sheen: Tons: Unknown: Evacuations Number of Injuries: Number of Fatalities: Description: fork lift punched a hole in drum, one injury from exposure

TC3139641.1s Page 310 of 351

84

MAP FINDINGS Map ID

EDR ID Numbe Distance (ft.)Site Database(s) EPA ID Number

ATLANTIC AVIATION (FORMER MERCURY SERVICES) 6851 IMPERIAL HWY W WESTCHESTER, CA 90045

LUST: STATE T0603701041 33.9313911 -118.4109457 LUST Cleanup Site Open - Remediation 2009-01-02 00:00:00 Region: Global Id: Latitude: Longitude: Case Type: Status: Status Date:

Status Date: Lead Agency: Case Worker: Local Agency: RB Case Number: LOC Case Number: File Location: Potential Media Affect: Potential Contaminants of Concern: Site History: 2009-01-02 00:00:00
LOS ANSELES RWCCE (REGION 4)
DMB
LOS ANSELES, CITY OF
900450152
Not reported
Regional Board
Aquifer used for drinking water supply
Other Solvent or Non-Petroleum Hydrocarbon
Not reported

Click here to access the California GeoTracker records for this facility:

LUST: Global Id: Contact Type: T0603701041 Local Agency Caseworker ELOY LUNA LOS ANGELES, CITY OF 200 North Main Street, Suite 1780 LOS ANGELES Contact Name: Organization Name: Address: City: eloy.luna@lacity.org Not reported

Global Id: Contact Type: T0603701041 T0603701041
Regional Board Caseworker
DAVID M. BJ.OSTAD
LOS ANGELES RWOCB (REGION 4)
320 W. 4th Street, Suite 200
Los Angeles
Not reported
Not reported Contact Name: Organization Nar Address: City:

LUST:

T0603701041 Action Type: Date: Action: ENFORCEMENT 2009-02-26 00:00:00 Staff Letter T0603701041

Global Id Action Type: Date: Action: RESPONSE 2005-04-15 00:00:00 Monitoring Report - Quarterly

T0603701041 Other 1950-01-01 00:00:00 Leak Stopped

TC3139641.1s Page 314 of 351

S104406305

MAP FINDINGS Map ID EDR ID Numbe Database(s) EPA ID Number

ATLANTIC AVIATION (FORMER MERCURY SERVICES) (Continued)

Date: Action: 2009-10-15 00:00:00 Corrective Action Plan / Remedial Action Plan

Global Id: Action Type Date: Action: T0603701041 RESPONSE 2010-07-15 00:00:00 Remedial Progress Report T0603701041 RESPONSE

Global Id: Action Type: Date: Action: 2011-01-15 00:00:00 Monitoring Report - Annually T0603701041 ENFORCEMENT

Date: Action: 2007-10-22 00:00:00 * Verbal Communicati Global Id: Action Type: Date: Action: ENFORCEMENT 2000-04-04 00:00:00 Staff Letter

T0603701041 RESPONSE 2009-10-15 00:00:00 Remedial Progress Report Global Id: Action Type Date: Action:

T0603701041 ENFORCEMENT 1990-07-02 00:00:00 Staff Letter Global Id: Action Type: Date: Action:

Global Id:

T0603701041 RESPONSE 2009-10-15 00:00:00 CAP/RAP - Feasibility Action Type: Date: Action: lity Study Report

T0603701041 Global Id: Action Type: Date: Action: RESPONSE 1995-12-02 00:00:00 Soil and Water Invest

T0603701041 ENFORCEMENT 1995-11-13 00:00:00 Staff Letter Global Id: Action Type Date: Action:

Global Id: Action Type Date: Action: T0603701041 ENFORCEMENT 2002-07-15 00:00:00 Staff Letter T0603701041

Global Id: Action Type Date: Action: Other 1950-01-01 00:00:00 Leak Reported

TC3139641.1s Page 316 of 351

S104406305

MAP FINDINGS

Map ID Direction EDR ID Number EPA ID Number

ATLANTIC AVIATION (FORMER MERCURY SERVICES) (Continued)

T0603701041 ENFORCEMENT 1998-04-23 00:00:00 Staff Letter Global Id: Action Type: Date: Action: T0603701041 RESPONSE

Global Id: Action Type: Date: Action: 2004-07-15 00:00:00 Monitoring Report - Quarterly Global Id-T0603701041

Action Type Date: Action: RESPONSE 1998-07-10 00:00:00 Soil and Water Invest

Global Id: Action Type: Date: Action: T0603701041 Other 1950-01-01 00:00:00 Leak Discovery T0603701041 Action Type RESPONSE

2008-10-15 00:00:00 Remedial Progress Report Date: Action: T0603701041 Global Id Action Type: Date: Action: RESPONSE 2009-01-15 00:00:00 Monitoring Report - Annually

T0603701041 ENFORCEMENT 2010-02-01 00:00:00 Staff Letter Action Type: Date: Action:

T0603701041 RESPONSE 2008-07-15 00:00:00 Remedial Progress Report Global Id: Action Type: Date: Action:

T0603701041 RESPONSE 2010-01-15 00:00:00 Monitoring Report - Annually

T0603701041 RESPONSE 2009-04-15 00:00:00 Global Id: Action Type Date: Action: Remedial Progress Report

T0603701041 RESPONSE 2009-04-15 00:00:00 Corrective Action Plan / Remedial Action Plan Global Id: Action Type: Date: Action:

MAP FINDINGS

Map ID Direction EDR ID Number EPA ID Number

ATLANTIC AVIATION (FORMER MERCURY SERVICES) (Continued)

T0603701041 RESPONSE 2002-07-31 00:00:00 Other Report / Docume Global Id: Action Type: Date: Action:

Global Id: Action Type: Date: Action: T0603701041 RESPONSE 2003-04-15 00:00:00 Monitoring Report - Quarterly

Global Id: T0603701041 Action Type Date: Action: RESPONSE 2000-01-15 00:00:00 Monitoring Report - Quarterly

Global Id: Action Type: Date: Action: T0603701041 RESPONSE 2000-04-15 00:00:00 Monitoring Report - Quarterly Global Id: T0603701041

Action Type RESPONSE 2000-05-17 00:00:00 Interim Remedial Acti Date: Action:

T0603701041 Global Id: Action Type: Date: Action: RESPONSE 2004-08-25 00:00:00 Interim Remedial Action Report

T0603701041 RESPONSE 2003-09-15 00:00:00 Interim Remedial Action Report Global Id: Action Type: Date: Action:

T0603701041 REMEDIATION 1950-01-01 00:00:00 Remove free product Global Id: Action Type Date: Action: T0603701041 RESPONSE 2009-01-15 00:00:00 Remedial Progress Report Global Id: Action Type: Date: Action:

T0603701041 RESPONSE 1990-07-31 00:00:00 Soil and Water Investigation Workplan Global Id: Action Type Date: Action:

T0603701041

Action Type Date: Action: RESPONSE 1998-04-16 00:00:00 Soil and Water Investigation Workplan

TC3139641.1s Page 315 of 351

TC3139641.1s Page 317 of 351

MAP FINDINGS Map ID EDR ID Numbe Distance (ft.)Site Database(s) EPA ID Number ATLANTIC AVIATION (FORMER MERCURY SERVICES) (Continued) Date: Action: 1998-07-15 00:00:00 Well Installation Report

Global Id: Action Type: Date: Action: T0603701041 RESPONSE 2008-04-15 00:00:00 Remedial Progress Report Global Id: Action Type: T0603701041 RESPONSE Date: Action: 2008-01-15 00:00:00 Monitoring Report - Annually

LUST REG 4: Region: Regional Board: County: facid: 4 04 Los Angeles 900450152 Remediation Plan Status:

Substance: Substance Quantity: Local Case No: Case Type: Hydrocarbons Not reported Not reported Groundwater Case Type: Grounwater
Abatement Method Used at the Site:
Global ID: T0603701041
W Global ID: Not reported
Staff: WXT Not reported W Global IU: Not reporte
Staff: WXT
Local Agency: 19050
Cross Street: Yype: 19050
Cross Street: 19050 AVIATION BLVD LET 2/6/1989

2/6/1989

7/16/2002

Not reported Not reported Spill Other Source Operator: LANCASTER, SCOTT
Water System: Not reported
Well Name: Not reported
Approx. Dist To Production Well (ft):

14165.181377644996129486273103

Approx. Dist To Production Well (ft):
Source of Cleanup Funding:
Preliminary Site Assessment Workplan S.
Preliminary Site Assessment Began:
Pollution Characterization Began:
Remedation Plan Submitted:
Remedatia Action Underway:
Post Remedial Action Monitoring Began:
Historical Max MITBE Date:
Historical Max MITBE Date:
Hist Max MTBE Conc in Groundwater:
Hist Max MTBE Conc in Soit. 14165.18137: Other Source : 4/12/1992 : 4/12/1992 4/23/1998 5/5/2000 10/14/1999 2/6/1989 Not reported 1/1/1965 1.4

TC3139641.1s Page 318 of 351

S104406305

MAP FINDINGS Map ID EDR ID Numbe Distance (ft.)Site Database(s) EPA ID Number

> Resp Agncy Personel # Of Decontaminated: Not reported Responding Agency Personel # Of Injuries: Not reported Responding Agency Personel # Of Injuries: Not reported Others Number Of Decontaminated: Not reported Others Number Of Injuries: Not reported Not reported Others Number Of Fatalities: Not reported Not reported Others Number Of Fatalities: Not reported Vehicle Make/year: Vehicle License Number: Vehicle State: Vehicle Id Number:

Not reported Vehicle Id Number:
CA/DOT/PLC/ICC Number:
Company Name:
Reporting Officer Name/ID:
Report Date:
Comments:
Facility Telephone:
Waterway:
Waterway:
Spill Site:
Cleanup By: Not reported Yes STORM DRAIN Not reported Not reported Reporting Party Not reported Not reported Not reported Not reported Not reported Spill Site: Cleanup By: Containment: What Happened: Type: Measure:

Measure: Other: Date/Time: Year: Agency: Incident Date: Admin Agency: Amount: Contained: Site Type: E Date: Substance: Not reported 1998 AIRPORT OPERATIONS, LA AIRPORT AIRPORT OPERATIONS, LA AIRI
2/20/19812:00:00 AM
Los Angeles City Fire Department
Not reported
Yes
Other
Not reported
JET A, JET FUEL
Not reported Cups: CUFT:

Gallons: Grams: Pounds: Liters: Ounces: Pints: Quarts: Sheen: Tons: Unknown: Evacuations: Number of Injurie Number of Fatalit Description

Map ID Direction Distance Distance (ft.)Site

102

5721 W. IMPERIAL HWY 5721 W. IMPERIAL HWY LOS ANGELES, CA 90045

WHILE REFUELING TANKER TRUCK, VALVE FAILED CAUSING THE SPILL

MAP FINDINGS

<u>Click this hyperlink</u> while viewing on your computer to access additional ERNS detail in the EDR Site Report.

TC3139641.1s Page 320 of 351

EDR ID Number

Database(s) EPA ID Number

ERNS 2008879458

CHMIRS \$100220380

MAP FINDINGS Map ID Direction EDR ID Number Database(s) EPA ID Number

ATLANTIC AVIATION (FORMER MERCURY SERVICES) (Continued)

Significant Interim Remedial Action Taken: GW Qualifier: Not reported Soil Qualifier: < Organization:
Owner Contact:
Responsible Party:
RP Address: < Not reported Not reported JULIAN GRANIRER 7000 WORLD WAY WEST

7000 WORLD WAY WEST
LUST
33.9313911 /-1
PEI
Not reported
Not reported
Not reported
Not reported
Not reported
SUBSTANCES: 76-JET FUEL, FREE PRODUCT PRESENT; 10/18/99 ADDENDUM TO
ADDL SITE ASSESSMENT; 5/12/00 2/ND GTR FEE-PHASE PRODUCT REMOVAL & GW MON RFT; 3/16/00 2/ND GTR FREE-PHASE PRODUCT REMOVAL & GW MON RFT; 3/10/00 2/ND GTR FREE-PHASE PRODUCT REMOVAL & GW MON RFT; 3/14/01 4/TH GTR FREE RP Address: Program: Lat/Long: Local Agency Staff: Beneficial Use: Priority: Cleanup Fund Id:

MERCURY SERVICES/LAX HIST CORTESE \$105024631 6851 IMPERIAL LOS ANGELES, CA 90045

> CORTESE: Region: Facility County Code Reg By: Reg Id: CORTESE 19 LTNKA 900450152

101 CHMIRS \$105657588

Not reported


6851 WEST IMPERIAL LOS ANGELES, CA 90045 CHMIRS: OES Incident Number: OES notification:

98-0864 2/20/199804:40:33 AM ge-uson
2/20/198904-4
Not reported
Not reported OES notification:
OES Date:
OES Time:
Incident Date:
Date Completed:
Property Use:
Agency Id Number:
Agency Incident Num
Time Notified: Time Notified:
Time Completed:
Surrounding Area:
Estimated Temperature
Property Management:
Special Studies 1:
Special Studies 2:
Special Studies 3:
Special Studies 4:
Special Studies 5:
Special Studies 5:
Special Studies 5:
Special Studies 6:

102 5721 W. IMPERIAL HWY LOS ANGELES, CA 90045 OS ANGELES, CA 90045
CHMIRS:
OES Incident Number:
OES notification:
OES Date:
OES Time:
Incident Date:
Date Completed:
Property Use:
Agency Id Number:
Agency Id Number:
Agency Incident Number: 9012596 Not reported Not reported Not reported 25-AUG-90 25-AUG-90 800 19105 Agency Id Number: Agency Incident Number: Time Notified: Time Completed: Surrounding Area: Estimated Temperature: Estimated Temperature: Property Management: Special Studies 1: Special Studies 2: Special Studies 3: Special Studies 5: Special Studies 6: More Than Two Substances In Resp Agny Personel # Of De 19105 632 1643 2000 800 75 P Not reported Not reported Not reported Not reported Not reported Not reported More Than Two Substances Involved?:
Resp Agnory Personal # Of Decontaminated:
Responding Agency Personal # Of Injuries:
Responding Agency Personal # Of Injuries:
Others Number Of Decontaminated:
Others Number Of Injuries:
Not reported Vehicle States:
Not repor 0
Not reported
GREGORY E. NEWLAND #168 FS4C Vehicle Id Number: CA/DOT/PUC/ICC Number: Company Name: Reporting Officer Name/ID: Reporting Officer Na Report Date: Comments: Facility Telephone: Waterway: Spill Site: Cleanup By: Containment: What Happened: Type: Measure: 25-AUG-90 Y
213 485-6003
Not reported

TC3139641.1s Page 319 of 351

TC3139641.1s Page 321 of 351



MAP FINDINGS Map ID Direction Distance EDR ID Numbe Distance (ft.)Site Database(s) EPA ID Number S110420358 Unknown: Evacuations Number of Injuries: Number of Fatalities Description RP States: A cargo loader was parked and was discovered to be leaking hydraulic fluid. 102 HMIRS 2004400170 5721 W IMPERIAL HWY LOS ANGELES, CA Click this hyperlink while viewing on your computer to access additional HMIRS detail in the EDR Site Report. 5721 W. IMPERIAL HIGHWAY 5721 W. IMPERIAL HIGHWAY LOS ANGELES, CA HMIRS 2008451539 N/A <u>Click this hyperlink</u> while viewing on your computer to access additional HMIRS detail in the EDR Site Report. 102 HMIRS 95110989 5729 W IMPERIAL HWY LOS ANGELES, CA <u>Click this hyperlink</u> while viewing on your computer to access additional HMIRS detail in the EDR Site Report. 102 HMIRS 94061337 Click this hyperlink while viewing on your computer to access additional HMIRS detail in the EDR Site Report. TC3139641.1s Page 324 of 351

Map ID
Distance (H.)Site

(Continued)

Estimated Temperature: Not reported Property Management: Not reported Special Studies 2: Not reported Special Studies 2: Not reported Special Studies 3: Not reported Special Studies 5: Not reported More Than Two Substances Involved?: Resp Agroy Personal & Oliver Studies 6: Not reported More Than Two Substances Involved?: Resp Agroy Personal & Oliver Studies 6: Not reported Special Studies 6: Not reported More Than Two Substances Involved?: Resp Agroy Personal & Oliver Studies 6: Not reported More Than Two Substances Involved?: Not reported More Than Two Substances Involved?: Not reported More Than Two Substances Involved?: Not reported More Number of Injunies: Others Number of Injunies: Not reported Wishield License Mumber. Not reported Wishield Injunies: Not reported Wishield Injunies: Not reported CA/DOT/PUC/ICC Number: Not reported Report Date: Not reported Not reported Report Date: Not reported Not reported Not reported Not reported Report Date: Not reported Not reported

MAP FINDINGS Map ID Direction Distance Distance (ft.)Site EDR ID Number Database(s) EPA ID Number 5761 W IMPERIAL HWY LAX AIRPORT SINGAPORE AIR WHAREHOUSE 5761 W IMPERIAL HWY LAX AIRPORT SINGAPORE AIR WHAREHOUSE LOS ANGELES, CA 90045 ERNS 94373949 <u>Click this hyperlink</u> while viewing on your computer to access additional ERNS detail in the EDR Site Report. 5761 W IMPERIAL HWY LAX AIRPORT SINGAPORE AIR WHAREHOUSE 5761 W IMPERIAL HWY LAX AIRPORT SINGAPORE AIR WHAREHOUSE LOS ANGELES, CA 90045 ERNS 94373990 N/A 5761 WEST IMPERIAL HWY 5761 WEST IMPERIAL HWY LOS ANGELES, CA 90045 102 ERNS 2009921905 N/A Click this hyperlink while viewing on your computer to access additional ERNS detail in the EDR Site Report. 5625 W. IMPERIAL HWY. 5625 W. IMPERIAL HWY. LOS ANGELES, CA Click this hyperlink while viewing on your computer to access additional HMIRS detail in the EDR Site Report. 104 5811 IMPERIAL HWY 5811 IMPERIAL HWY ERNS 2008889740 LOS ANGELES, CA Click this hyperlink while viewing on your computer to access additional ERNS detail in the EDR Site Report.

TC3139641.1s Page 325 of 351

MAP FINDINGS Map ID EDR ID Number Distance (ft.)Site Database(s) EPA ID Number

5811 IMPERIAL HWY LOS ANGELES, CA

5811 IMPERIAL HWY
LOS ANGELES, CA
CHMIRS:
OES Incident Number:
OES Delicition
OES

Not reported Not Not reported Not reported Not reported Not reported Not reported Not reported Airport Unknown Vehicle Id Number: CA/DOT/PUC/ICC Number: CADDOTAPUCINCE Number:
Company Name:
Reporting Officer Name/ID:
Report Date:
Comments:
Facility Telephone:
Waterway Involved:
Waterway:
Spill Site:
Cleanup By: Cleanup By: Containment: What Happen Type: Measure: Unknown Not reported Not reported Not reported Gal(s) Not reported 1220 2008 NRC

Measure: Other: Date/Time: Year: Agency: Incident Date: Admin Agency: Amount: Contained: Site Type: 11/8/2008 Los Angeles City Fire Department Not reported Unknown Not reported

TC3139641.1s Page 326 of 351

S110420381

MAP FINDINGS Map ID Direction EDR ID Number Distance (ft.)Site Database(s) EPA ID Number (Continued)

Vehicle State:
Vehicle Id Number:
CA/DOT/PUC/ICC Number:
Company Name:
Reporting Officer Name/ID:
Report Date: Not reported Not reported Not reported Not reported Not reported Not reported Report Date: Comments: Facility Telephoni Waterway Involve Waterway: Spill Site: Cleanup By: Containment: What Happened: Type: Measure: Other: Date/Time: Year: Not reported Not reported No Not reported

No
Not reported
Aliport
Contractor
Not reported
Not reported Year: Agency: Incident Date: Admin Agency: Amount: Contained: Site Type: F Date:

BBLS: Cups: CUFT: Gallons: CUF1:
Gallons:
Grams:
Pounds:
Liters:
Ounces:
Pints:
Quarts:
Sheen:
Tons:
Evacuations:
Number of Injuries:
Number of Fatalities:
Description: Not reported Not reported Not reported Not reported

Not reported

The oil and water seperator backed up causing the product to overflow into a containment area. Clean up is underway.

105 HMIRS 94030920 6501 W IMPERIAL LOS ANGELES, CA

Click this hyperlink while viewing on your computer to access additional HMIRS detail in the EDR Site Report.

TC3139641.1s Page 328 of 351

MAP FINDINGS Map ID Direction EDR ID Number Distance (ft.)Site Database(s) EPA ID Number

> (Continued) Not reported Jet Fuel / Water Mix Quantity Rel BBLS: Cups: CUFT: Gallons

1
Not reported
Of reported
Not reported
Not reported
Not reported
Not reported
Not reported
Of reported Gallons:
Grams:
Pounds:
Liters:
Ounces:
Pints:
Quarts:
Sheen:
Tons:
Evacuations:
Number of Injuries:
Number of Fatalities:
Description:

O Quoting the NRC report, "A mixture of jet fuel and water has spilled onto the concrete from an overflowed below ground storage tank." Under REMEDIAL ACTIONS the report goes on to state, "Clean-up

104 CHMIRS \$110978315

> CHMIRS: '10-1437
> 2/27/2010 6:55:00 AM
> Not reported
> Not reported CHMIRS:
> OES Incident Number:
> OES notification:
> OES Date:
> OES Time: OES Date: Not reported OES Time: Not reported Incident Date: Not reported Not Repor

MAP FINDINGS Map ID Direction Distance Distance (ft.)Site EDR ID Number Database(s) EPA ID Number HMIRS 9998030692 5927 WEST IMPERIAL DR LOS ANGELES, CA Click this hyperlink while viewing on your computer to access additional HMIRS detail in the EDR Site Report. HMIRS 9998031305 N/A 5927 WEST IMPERIAL FREEWAY LOS ANGELES, CA 107 HMIRS 9998080946 N/A Click this hyperlink while viewing on your computer to access additional HMIRS detail in the EDR Site Report. FAA 5885 IMPERIAL HWY W WESTCHESTER, CA 90045 LUST \$102769616 mirektMaL HW)
WESTCHESTER, CA

LUST:
Region:
Global Id:
Latitude:
Longitude:
Case Type:
Status:
Status Date:
Lead Agency:
Case Worker:
Local Agency:
RB Case Number:
LIOC Case Number:
File Location:
Potential Mr.
Potential Mr. STATE T0603701070 33.9311555 -118.3849511 LUST Cleanup Site Open - Remediation 1993-01-11 00:00:00 LOS ANGELES, CITY OF WR LOS ANGELES, CITY OF Potential Media Affect:
Potential Contaminants of Concern:
Site History: Click here to access the California GeoTracker records for this facility: LUST: Global Id: Contact Type: Contact Name: T0603701070 Regional Board Caseworker YUE RONG

TC3139641.1s Page 327 of 351 TC3139641.1s Page 329 of 351

Organization Name:

LOS ANGELES RWQCB (REGION 4)

88 MAP FINDINGS

Map ID EDR ID Numbe Distance (ft.)Site Database(s) EPA ID Number

FAA (Continued)

Not reported

6/18/1987

320 W. 4TH ST., SUITE 200 Address: Los Angeles yrong@waterboards.ca.gov Not reported T0603701070 Global Id:

Contact Type: Contact Name: Organization Na Address: Local Agency Caseworker TBD LOS ANGELES, CITY OF 200 N. MAIN ST. RM. 970 LOS ANGELES

LUST:

JST: Global Id: Action Type: Date: Action: T0603701070 Other 1950-01-01 00:00:00 Leak Discovery

Global Id: Action Type: Date: Action: T0603701070 Other 1950-01-01 00:00:00 Leak Reported

4 04 Los Angeles 900450543 Pollution Characterization

UST REG 4:
Region:
Regional Board:

4
County:
Los Angeles
facid:
900450543
Status:
Pollution Characte
Substance Cuantilly:
Not reported
Case Type:
Abatement Method Used at the Site:
Global ID:
Not reported
Staff:
UNK
Local Agency:
19050
Not reported
Not reported
Staff:
UNK
Local Agency:
19050
Not reported
Not reported
Staff:
UNK
Local Agency:
19050
Not reported
Not reported
Staff:
Not reported
Not reported
Not reported
Not reported
Not reported
Not reported Not reported 6/17/1987

Enforcement Type: Not reported
Date Leak Discovered: 6/17/1987
Date Leak First Reported:
Date Leak Record Entered: 11/17/1987

3/2/1994

Date Leak Record Entered. 11/17/1987
Date Confirmation Began: Not reported Date Leak Stopped: Not reported Date Leak Stopped: Not reported Date Leak Stopped: Not reported Date Case Last Changed on Database: Date the Case was Closed: When Leak Discoverd: Mor Leak Stopped: Not reported Cause of Leak: UNK Leak Source: 'Piping Operator: OLD CASEN Water System: Not reported Not reported UNK Piping OLD CASENO WAS 090001 Not reported

TC3139641.1s Page 330 of 351

S102769616

TC3139641.1s Page 331 of 351

MAP FINDINGS Map ID Direction EDR ID Numbe Distance (ft.)Site Database(s) EPA ID Number

SO. BAY PETROLEUM (Continued)

Organization Name: Address: LOS ANGELES RWQCB (REGION 4) 320 W. 4TH ST., SUITE 200 City: Email: Phone Number Los Angeles yrong@waterboards.ca.gov Not reported

Global Id: Contact Type: Contact Name: Organization Name: Address: City: Email: Phone Number: T0603701071 Local Agency Caseworker ELOY LUNA LOS ANGELES, CITY OF 200 North Main Street, Suite 1780 LOS ANGELES eloy.luna@lacity.org Not reported

LUST: Global Id: Action Type: Date: Action: T0603701071 Other 1950-01-01 00:00:00 Leak Stopped Global Id: Action Type: Date: Action: T0603701071 Other 1950-01-01 00:00:00

Leak Discovery Global Id: Action Type: T0603701071 1950-01-01 00:00:00 Leak Reported Date: Action:

LUST REG 4: Region: Regional Board: County: facid: Status: 4 04 Los Angeles 900450552 Leak being confirmed Gasoline Not reported Not reported Soil Substance: Substance Quantity: Local Case No: Case Type:

 Case Type:
 Soil

 Abatement Method Used at the Site:
 Global ID:

 T0693701071
 T0693701071

 MG Global ID:
 Not reported

 Staff:
 UNK

 Local Agency:
 19050

 Cross Street:
 AVIATION

 Enforcement Type:
 Not reported

 Date Leak Discovered:
 9/3/1986
 Staff: UNK
Local Agency: 19050
Cross Street: AVAITION
Enforcement Type: Not represent Street
Date Lask Discovered: 9/1/1986
Date Lask First Reported:
Date Lask Record Enteract. 8/1/4/1987
Date Lask Stopped: 10/2/4/1986
Date Lask Stopped: 10/2/4/1986
Date Lask Stopped: 10/2/4/1986
Date Lask Stopped: 10/2/4/1986
Date Case March Changed on Database:
Date the Case was Closed:

7/24/1987

7/24/1987

TC3139641.1s Page 332 of 351

EDR ID Number

MAP FINDINGS

Map ID Direction EDR ID Number Database(s) EPA ID Number

FAA (Continued)

A (Continued)

Well Name:
Approx. Dist To Production Well (tl):
Source of Clearup Funding:
Preliminary Site Assessment Workplan Submitted: Not reported
Preliminary Site Assessment Began:
Not reported
Remedial Ancien Underway:
Not reported
Remedial Ancien Underway:
Remedial Ancien Underway:
Not reported
Resistorical Max MTBE Date:
Not reported
Hist Max MTBE Conc in Groundwater:
Not reported
Hist Max MTBE Conc in Groundwater:
Not reported
Significant Interim Remedial Action Taken:
Not reported
Significant Interim Remedial Action Taken:
Not reported
Not reported
Not reported
Over Contact:
Not reported
Not reported 7646.2814057767072978866953851 33.9311555 / PEJ Not reported Not reported Not reported Not reported Not reported Not reported Local Agency Staff: Beneficial Use: Priority: Cleanup Fund Id:

SO. BAY PETROLEUM 5899 IMPERIAL HWY W WESTCHESTER, CA 90045 LUST S101297056 N/A

LUST: UST:
Region:
Clobal te:
Clobal te:
Clobal te:
Clobal te:
Longitude:
Case Type:
Status:
Status: STATE T0603701071 33.9311525 -118.3852881 LUST Cleanup Site Completed - Case Closed 2009-04-06 00:00:00 LOS ANGELES, CITY OF LOS ANGELES, CITY OF 900450552 Not reported Not reported

Click here to access the California GeoTracker records for this facility

Suspended: Assigned Name: Summary:

LUST: Global Id: Contact Type: Contact Name: T0603701071 Regional Board Caseworker YUE RONG

MAP FINDINGS Map ID Direction Distance Distance (ft.)Site

EPA ID Number S101297056

Not reported

SO. BAY PETROLEUM (Continued)

How Leak Discovered: How Leak Stopped: Cause of Leak: Leak Source:

Operator: Water System: Well Name:

7719.5631681344344206824986392

Water System: Not reported Well Name: Not reported Approx. Dist To Production Well (ft): Source of Cleanup Funding: Preliminary Site Assessment Workplan Sul Preliminary Site Assessment Began: Pollution Characterization Began: Remediation Plan Submitted: Remedial Action Underway: Post Remedial Action Underway: Post Remedial Action Underway: Post Remedial Action Indicate Historical Max MTBE Date: Historical Max MTBE Date: Historical Max MTBE Conc in Groundwater: Hist Max MTBE Conc in Groundwater: Hist Max MTBE Conc in Groundwater: Wist Max MTBE Conc in Groundwater: Not Reported Soil Qualifier: Not reported Soil Qualifier: Not reported N 7719.563168
UNK
I: Not reported

Organization: Owner Contact: Responsible Party: RP Address: Not reported Not reported DEPT OF AIRPORTS 1 WORLD WY, LOS ANGELES, CA 90009

1 WORLD WY, L LUST 33.9311525 / -1 PEJ Not reported RP Address:
Program:
Lat/Long:
Local Agency Staff:
Beneficial Use:
Priority:
Cleanup Fund Id:
Suspended:
Assigned Name:
Summary:

107 FLYING TIGERS FREIGHT 5927 IMPERIAL HWY W WESTCHESTER, CA 90045

LUST: Region: Global ld: STATE STATE
70603701033
33.9311505
-118.38590011
LUST Cleanup Site
Completed - Case Closed
1996-05-08 00:00:00
LOS ANGELES RWQCB (REGION 4)
YR Global Id:
Latitude:
Longitude:
Case Type:
Status:
Status:
Status Date:
Lead Agency:
Case Worker:
Local Agency:
RG Case Worker:
File Location:
Potential Media Affect:
Potential Contaminants of Concern:
Site History: YR LOS ANGELES, CITY OF 900450061

Not reported Not reported Soil Gasoline Not reported Site History:

TC3139641.1s Page 333 of 351

LUST S101297057

EDR ID Numbe

Database(s) EPA ID Number

MAP FINDINGS Map ID EDR ID Numbe Distance (ft.)Site Database(s) EPA ID Number

FLYING TIGERS FREIGHT (Continued)

Click here to access the California GeoTracker records for this facility:

LUST: Global Id: Contact Type: Contact Name T0603701033 Local Agency Caseworker ELOY LUNA ELOY LUNA LOS ANGELES, CITY OF 200 North Main Street, Suite 1780 LOS ANGELES Organization Name: Address: City: Email: Phone Number: eloy.luna@lacity.org Not reported

T0603701033
Regional Board Caseworker
YUE RONG
LOS ANGELES RWOCB (REGION 4)
320 W. 4TH ST., SUITE 200
Los Angeles
yrong@waterboards.ca.gov
Not reported Contact Type: Contact Name Organization Name Address:

T0603701033

City: Email: Phone Number:

LUST:

Global Id: Action Type: Date: Action: T0603701033 Other 1950-01-01 00:00:00 Leak Stopped T0603701033 Action Type: Date: Action: Other 1950-01-01 00:00:00 Leak Discovery

T0603701033 Action Type: Date: Action: Other 1950-01-01 00:00:00

Map ID Direction

Region: Regional Board: Los Angeles 900450061 Case Closed Gasoline Substance:
Substance Quantity:
Local Case No:
Case Type:
Abatement Method I
Global ID:
W Global ID:
Staff.

Soil the Site: T0603701033 Not reported UNK 19050 AVIATION Staff: Local Agency: Cross Street: Enforcement Type: Date Leak Discover

Distance (ft.)Site KOREAN AIRLINES FREIGHT (Continued)

Map ID

W Global ID: Staff: Local Agency: Cross Street: Enforcement Type: Date Leak Discovered: Not reported SLC 19050 SEPULVEDA BLVD Not reported 2/7/1990

10/27/1988

Total Leak Discoveried: "Not REPORTE
TOTAL STATE
TOTAL
TOTAL STATE
TOTAL STATE

15197.214364892028950045049137

MAP FINDINGS

Not reported

NOTE TO BE APPX 20,000 GAL POSSIBLE PIPERUPTURE

REPORTED TO BE APPX 20,000 GAL POSSIBLE PIPERUPTURE

OCCURED. FUEL WAS SEEN COMING FROM GROUND.

SLIC

LIC:
Region:
Facility Status:
Status Date:
Global Id:
Lead Agency:
Lead Agency Case Number:
Latitude: STATE Open - Site Assessment 1990-02-07 00:00:00 T0603701072 LOS ANGELES RWQCB (REGION 4)

Not reported 33.931002

TC3139641.1s Page 336 of 351

EDR ID Number

S103891106

HIST CORTESE \$105024629

TC3139641.1s Page 334 of 351

S101297057

TC3139641.1s Page 335 of 351

MAP FINDINGS EDR ID Number Database(s) EPA ID Number

Excavate and Dispose

FLYING TIGERS FREIGHT (Continued)

7855.3469920709961454401127375 Tank : Not reported Not reported 8/10/1987

VING TIGERS FREIGHT (Continued)

Date Lask First Reportnet:

Date Lask Ford Televericht (23/1987)

Date Confirmation Began: Not reported
Date Lask Spopped: 12/16/1985

Date Case Last Changed on Database:
Date Lask Spoped: 12/16/1985

Date Case Last Changed on Database:
Date the Case was Closed:
How Lask Discovered: Tank Test
How Lask Spoped: Not reported
Cause of Lesk: Structure Failure
Lask Source: Tank
Well Name: Not reported
Approx. Dist To Production Well (ft):
Well Name: Not reported
Approx. Dist To Production Well (ft):
Preliminary Site Assessment Workplan Submitte
Remedial Action Underway:
Post Remedial Action Underway:
Post Remedial Action Underway:
Find Comment Action Date:
Hat Max MTBE Cone in Groundwater:
Hat Max MTBE Cone in Groundwater
Hat Max MTBE Cone in Ground Not reported Yes

Significant Interim F GW Qualifier: Soil Qualifier: Organization: Owner Contact: Responsible Party: RP Address: Program: Il Action Taken: Yes
Not reported
Not reported
Not reported
Not reported
FLYNG TIGERS
SEZ? W IMPERIAL HWY, LOS ANGELES, CA 90045
33.9311505 /-1
Not reported

RP Address: Program: Lat/Long: Local Agency Staff: Beneficial Use: Priority: Cleanup Fund Id: Suspended: Assigned Name: Not reported Not reported Not reported Not reported Not reported
ADDITIONAL SITE ASSESSMENT WORK NEEDED.

LUST \$103891106 SLIC N/A

KOREAN AIRLINES FREIGHT 6101 IMPERIAL HWY E WESTCHESTER, CA 90045

Summary:

108

LUST REG 4: Region: Regional Board: County: facid: Status: 4 04 Los Angeles 900450561 Leak being confirmed Kerosene Not reported Not reported Soil Status: Leak bei Substance: Kerosen: Substance Quantity: Not repo Local Case No: Not repo Case Type: Soil Abatement Method Used at the Site: Global ID: T060370 Not reported

T0603701072

MAP FINDINGS Map ID Direction

Database(s) EPA ID Number

KOREAN AIRLINES FREIGHT (Continued)

Longitude:
Case Type:
Case Worker:
Local Agency:
RB Case Number:
File Location:
Potential Media Affected: -118.4169329 Cleanup Program Site SLC LOS ANGELES, CITY OF 900450561 Not reported Soil Potential Contaminants of Concern: Kerosene Site History: Not reported

Click here to access the California GeoTracker records for this facility:

KOREAN AIRLINES FREIGHT 6101 IMPERIAL LOS ANGELES, CA 90045

CORTESE: CORTESE Region: Facility County Code: Reg By: Reg Id: LTNKA 900450561

LAX - KOREAN AIRLINES 6101 WEST IMPERIAL HIGHWAY LOS ANGELES, CA 90045 108 SLIC S106568479 N/A

SI IC:

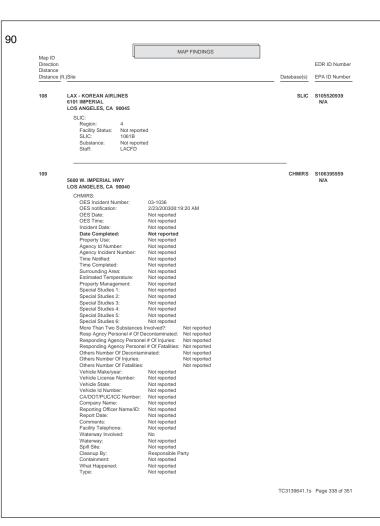
Region: Facility Status: Status Date: Global Id: Lead Agency: STATE
Open - Site Assessment
2002-07-12 00:00:00
SL0603769898
LOS ANGELES RWQCB (REGION 4) Lead Agency Case Number:

Latitude: Longitude: Case Type: Case Worker: LOS ANGELES COUNTY 1061B Regional Board Not reported Local Agency: RB Case Number: File Location: Potential Media Affected:

Not reported Not reported Site operated several undeground storage tanks (USTs), which have been removed. Presently the site is doing routine groundwater monitoring. Potential Contaminants of Concern: Site History:

Click here to access the California GeoTracker records for this facility

TC3139641.1s Page 337 of 351



MAP FINDINGS Map ID Direction EDR ID Number Database(s) EPA ID Number FAA 5885 IMPERIAL LOS ANGELES, CA 90045 HIST CORTESE \$105024626 CORTESE: CORTESE 19 LTNKA Region: Facility County Code Reg By: Reg Id: 111 HMIRS 9998030649 N/A Click this hyperlink while viewing on your computer to access additional HMIRS detail in the EDR Site Report. INTERWEB 5251 W IMPERIAL HWY LOS ANGELES, CA 90045 ENVIROSTOR: INVIROSTOR:
Site Type:
Site Site
Site Mgmt.
Site
Site Mgmt.
Site
Site Mgmt.
Site
Site Mgmt.
Req: NO
NONE SPECIFIED
NONE SPECIFIED
Not reported
* MMONROY Cleanup Chatsworth 19270325 Not reported 53 28 28
* RCRA 3012 - Past Haz Waste Disp Inven Site
No Further Action
1994-10-25 00:00:00
NO Restricted Use:
Site Mgmt. Req.:
Flunding:
Funding:
Latitude:
Longitude:
APN:
Past Use:
Potential COC:
Potential CoC:
Potential Descrip
Alias Name:
Alias Type:
Alias Name:
Alias Type:
Alias Name:
Alias Type:
Alias Name:
Alias Type:
Alias Name:
Alias Type: NO NONE SPECIFIED Not reported 33.9313546894467 -118.371738024526 110.37173024926 WASTE - INDUSTRIAL TREATMENT FACILITY 30021, 30152, 30153, 30156, 30160, 30407 30021-NO,30152-NO,30153-NO,30156-NO,30160-NO,30407-NO 30021-NO,30152-NO,30153-NC
OTH, SOIL
CREATIVE WEB
Alternate Name
4129038001
APN
CAD092516772
EPA Identification Number
110002663608
EPA (FRS #) TC3139641.1s Page 340 of 351

MAP FINDINGS Map ID Direction EDR ID Number Distance Distance (ft.)Site Database(s) EPA ID Number (Continued) S106395959 Not reported
Not reported
Not reported
Not reported
Los Angeles City Fire Dept.
2/21/2/0312-0:00 AM
Not reported
Not reported Measure: Other: Date/Time: Year: Agency: Incident Date: Admin Agency: Amount: Contained: Site Type: E Date: Substance: Quantity Releas BBLS: Cups: CuFT: Gallons: Grams: Pounds: Liters: Ounces: Pints: Quarts: Sheen: Tons: Unknown: Evacuations: Number of Injuries: Number of Fatalities: Description: A tanker truck involved in traffic accident. SO. BAY PETROLEUM 5899 IMPERIAL LOS ANGELES, CA 90045 110 HIST CORTESE \$105024628 N/A CORTESE: CORTESE Region: Facility County Code: Reg By: Reg Id: 19 LTNKA 900450552 CATRANS SAND/SALT FACILIT HIST CORTESE \$105024627 110 5885 IMPERIAL LOS ANGELES, CA 90045 CORTESE: CORTESE

MAP FINDINGS Map ID Direction Distance Distance (ft.)Site EDR ID Number Database(s) EPA ID Number INTERWEB (Continued) 1000220050 Alias Name: Alias Type: Alias Name: Alias Type: CAD092516772 HWTS Identification Code 19270325 Envirostor ID Number Completed Info: Completed Area Name: Completed Sub Area Na PROJECT WIDE Not reported Site Screening 1994-10-25 00:00:00 Database verification project confirms NFA for DTSC. Completed Document Type: Completed Date: Comments: Completed Area Name: Completed Sub Area Name: Completed Document Type: Completed Date: Comments: PROJECT WIDE PROJECT WIDE
Not reported
Preliminary Assessment Report
1984-03-21 00:00:00
Facility Drive-by (Abandoned Site Assessment Program): In-side of
building unknown. Site referred to DHS/SCS. Preliminary Assessment
(RCRA 3012) submitted to EPA. Completed Area Name: Completed Sub Area Name: Completed Document Type: Completed Date: Comments: PROJECT WIDE Not reported
* Discovery
1983-09-26 00:00:00
Facility identified from ERRIS. Future Area Name: Future Sub Area Name: Future Document Type: Future Due Date: Schedule Area Name: Schedule Sub Area Name: Schedule Document Type: Schedule Document Type: Schedule Due Date: Schedule Revised Date: Not reported HMIRS 9998090942 N/A 112 5427 W. IMPERIAL HWY LOS ANGELES, CA Click this hyperlink while viewing on your computer to access additional HMIRS detail in the EDR Site Report. 112 HMIRS 9900002105 N/A 5429 W IMPERIAL HWY LOS ANGELES, CA <u>Click this hyperlink</u> while viewing on your computer to access additional HMIRS detail in the EDR Site Report.

5429 W IMPERIAL HWY LOS ANGELES, CA

Click this hyperlink while viewing on your computer to access additional HMIRS detail in the EDR Site Report.

SHELL 5201 IMPERIAL LOS ANGELES, CA 90045 113

CORTESE: Region: Facility County Code: CORTESE Reg By: Reg Id:

CHEVRON #9-7795 5201 IMPERIAL LOS ANGELES, CA 90045

CORTESE: CORTESE Region: Facility County Code: Reg By: Reg Id: 19 LTNKA 900450089

113 **CHEVRON STATION 97795**

w IMPERIAL IMY
LOS ANGELES, CA 900
LUST:
Region:
Global Id:
Latitude.
Longilude:
Case Type:
Status:
Lond Agancy:
Case Wirker:
Local Agency:
RB Case Number:
LOC Case Number:
File Location:
Potential Media Affect:
Potential Contaminants
Site History: STATE
T0693701034
33.9307627
-118.370088
LIST Cleanup Site
Open - Remediation
2011-01-19 000000
LOS ANGELES RWQCB (REGION 4)
MSH
LOS ANGELES, CITY OF
90045090 900450089 900450089 Not reported Regional Board Aquifer used for drinking water supply Gasoline Not reported

nants of Concern:

Click here to access the California GeoTracker records for this facility

LUST: Global Id: Contact Type: Contact Name T0603701034 Local Agency Caseworker ELOY LUNA

TC3139641.1s Page 342 of 351

1000686528

HIST CORTESE \$105024625 N/A

HIST CORTESE \$105024624

LUST 1000686528 CAD983638487

MAP FINDINGS Map ID Direction Distance EDR ID Numbe Distance (ft.)Site Database(s) EPA ID Number

CHEVRON STATION 97795 (Continued)

Action Type: Date: Action: RESPONSE 2003-07-15 00:00:00 Monitoring Report - Quarterly Global Id: Action Type T0603701034 RESPONSE

2004-02-03 00:00:00 Remedial Progress Report Date: Action: Global Id: T0603701034 Action Type: Date: Action: RESPONSE 2011-01-15 00:00:00 Monitoring Report - Semi-Annu

Global Id: T0603701034 Action Type: Date: Action: RESPONSE 2011-07-15 00:00:00 Monitoring Report - Semi-Annually

Global Id: Action Type Date: Action:

Global Id:

T0603701034 RESPONSE 2010-12-21 00:00:00 Corrective Action Plan / Remedial Action Plan - Addendum T0603701034

RESPONSE 2006-04-15 00:00:00 Monitoring Report - Quarterly Action Type: Date: Action: T0603701034 Global Id:

RESPONSE 2006-10-15 00:00:00 Monitoring Report - Quarterly Action Type Date: Action:

Global Id: Action Type Date: Action: T0603701034 RESPONSE 2005-04-15 00:00:00 Remedial Progress Report Global Id: Action Type Date: Action: T0603701034 RESPONSE 2005-07-15 00:00:00 Monitoring Report - Quarterly

T0603701034 ENFORCEMENT 2008-08-18 00:00:00 Staff Letter Global Id: Action Type: Date: Action: Global Id: Action Type Date: Action: T0603701034 ENFORCEMENT 2009-06-15 00:00:00 Staff Letter

T0603701034 RESPONSE 2009-04-15 00:00:00 Global Id: Action Type Date:

TC3139641.1s Page 344 of 351

MAP FINDINGS

Map ID Direction EDR ID Number EPA ID Number

CHEVRON STATION 97795 (Continued)

LOS ANGELES, CITY OF 200 North Main Street, Suite 1780 LOS ANGELES eloy.luna@lacity.org Not reported Organization Name: Address: City: Email: Phone Number: Global Id: T0603701034

Contact Type: Contact Name: Organization Nan Address: Regional Board Caseworker CHANDRA CANSLER LOS ANGELES RWQCB (REGION 4) Not reported R4 UNKNOWN ccansler@waterboards.ca.gov Not reported

LUST

Global Id: Action Type: Date: Action: T0603701034 RESPONSE 2010-03-15 00:00:00 Clean Up Fund - 5-Year Review Summary

Action Type: Date: Action: RESPONSE 2004-02-03 00:00:00 Monitoring Report - Quarterly

T0603701034 RESPONSE 2008-01-15 00:00:00 Remedial Progress Report Global Id: Action Type Date: Action: Global Id: Action Type Date: Action: T0603701034 Other 1950-01-01 00:00:00 Leak Stopped

T0603701034 RESPONSE 2004-04-15 00:00:00 Monitoring Report - Quarterly Global Id: Action Type: Date: Action:

Global Id: Action Type: Date: Action: 2004-02-03 00:00:00 Remedial Progress Report Global Id: Action Type: Date: Action: T0603701034 RESPONSE 2004-10-15 00:00:00 Monitoring Report - Quarterly

T0603701034 RESPONSE 2005-01-15 00:00:00 Monitoring Report - Quarterly Global Id: Action Type Date: Action:

Global Id-T0603701034

MAP FINDINGS Map ID Direction Distance Distance (ft.)Site

EDR ID Number EPA ID Number

1000686528

CHEVRON STATION 97795 (Continued)

Monitoring Report - Quarterly Action:

Global Id: Action Type: Date: Action: T0603701034 RESPONSE 2009-07-22 00:00:00 Remedial Progress Report

T0603701034 RESPONSE 2008-10-15 00:00:00 Remedial Progress Report Global Id: Action Type: Date: Action:

T0603701034 RESPONSE 2009-10-15 00:00:00 Monitoring Report - Semi-Annually Global Id: Action Type Date: Action:

T0603701034 Global Id: Action Type Date: Action: Other 1950-01-01 00:00:00 Leak Discovery

T0603701034 RESPONSE 2005-07-15 00:00:00 Remedial Progress Report Global Id: Action Type Date: Action:

Global Id: Action Type Date: Action: T0603701034 RESPONSE 2005-10-15 00:00:00 Monitoring Report - Quarterly

Global Id: Action Type Date: Action: T0603701034 RESPONSE 2007-01-15 00:00:00 Monitoring Report - Quarterly

Date: Action: 2005-10-15 00:00:00 Remedial Progress Report

Global Id: Action Type: Date: Action: T0603701034 RESPONSE 2006-01-15 00:00:00 Remedial Progress Report

Global Id: T0603701034 Action Type Date: Action: RESPONSE 2009-07-15 00:00:00 Monitoring Report - Semi-Annually

T0603701034 RESPONSE 2009-01-15 00:00:00 Monitoring Report - Quarterly Global Id: Action Type: Date: Action:

92

MAP FINDINGS Map ID

EDR ID Numbe Distance (ft.)Site Database(s) EPA ID Number

CHEVRON STATION 97795 (Continued)

Global Id: Action Type: T0603701034 RESPONSE 2004-07-15 00:00:00 Monitoring Report - Quarterly Date: Action:

T0603701034 Global Id RESPONSE 2011-02-11 00:00:00 Pilot Study/ Treatabili Action Type Date: Action:

Global Id: Action Type: Date: Action: T0603701034 RESPONSE 2006-07-15 00:00:00 Monitoring Report - 0

T0603701034 RESPONSE 2011-07-15 00:00:00 Remedial Progress Report Global Id: Action Type: Date: Action:

ENFORCEMENT 2000-09-14 00:00:00 Staff Letter Action Type Date: Action: T0603701034 RESPONSE 2009-04-15 00:00:00 Remedial Progress Report Global Id: Action Type Date: Action:

T0603701034 RESPONSE 2009-10-29 00:00:00 Remedial Progress Report Global Id: Action Type Date: Action:

Global Id: Action Type: Date: Action: T0603701034 RESPONSE 2010-01-15 00:00:00 Monitoring Report - Quarterly

Global Id: Action Type: Date: Action: T0603701034 RESPONSE 2007-10-15 00:00:00 Remedial Progress Repor

Global Id: Action Type: Date: Action: T0603701034 RESPONSE 2010-04-15 00:00:00 Remedial Progress Report

T0603701034 RESPONSE 2010-07-15 00:00:00 Monitoring Report - Semi-Annually Date: Action:

Global Id: Action Type: T0603701034 RESPONSE

TC3139641.1s Page 346 of 351

MAP FINDINGS Map ID EDR ID Numbe Database(s) EPA ID Number

CHEVRON STATION 97795 (Continued)

Global Id: Action Type: Date: Action: T0603701034 RESPONSE 2008-04-15 00:00:00 Remedial Progress Report T0603701034 Global Id:

Action Type Date: Action:

Global Id: Action Type: Date: Action: T0603701034 RESPONSE 2008-07-15 00:00:00 Remedial Progress Report Global Id:

T0603701034 RESPONSE 2007-07-15 00:00:00 Monitoring Report - Quarterly Action Type Date: Action: T0603701034

Action Type Date: Action: RESPONSE 2007-07-15 00:00:00 Remedial Progress Report

T0603701034 REMEDIATION 1950-01-01 00:00:00 Remove free product Global Id: Action Type Date: Action: Global Id: Action Type Date: Action: T0603701034 ENFORCEMENT 2011-01-19 00:00:00 Staff Letter

Global Id: Action Type Date: Action: T0603701034 RESPONSE 2003-07-15 00:00:00 Remedial Progress Report

Action T Date: Action: 2003-04-15 00:00:00 Monitoring Report - Quarterly

Global Id: Action Type: Date: Action: T0603701034 RESPONSE 2003-01-15 00:00:00 Remedial Progress Report

Global Id: Action Type: Date: Action: T0603701034 RESPONSE 2003-04-15 00:00:00 Remedial Progress Report

Global Id: Action Type: T0603701034 RESPONSE

TC3139641.1s Page 348 of 351

1000686528

MAP FINDINGS

Map ID Direction EDR ID Number EPA ID Number

CHEVRON STATION 97795 (Continued) 1000686528

Date: Action: nation Report

Action Type: Date: Action: RESPONSE 2002-10-23 00:00:00 Monitoring Report - Quarterly

Global Id: Action Type: Date: Action: T0603701034 RESPONSE 2002-10-23 00:00:00 Remedial Progress Report T0603701034 RESPONSE 2006-01-15 00:00:00 Monitoring Report - Quarterly Global Id: Action Type Date: Action:

T0603701034 RESPONSE 2002-04-15 00:00:00 Monitoring Report - Quarterly Global Id: Action Type Date: Action:

T0603701034 RESPONSE 2002-04-15 00:00:00 Global Id: Action Type: Date: Action: Remedial Progress Report

Global Id: Action Type: Date: Action: T0603701034 RESPONSE 2002-07-31 00:00:00 Other Report / Document

Global Id: Action Type: Date: Action: T0603701034 RESPONSE 2006-10-15 00:00:00 Remedial Progress Report T0603701034

Action Type Other 1950-01-01 00:00:00 Leak Reported Date: Action: Global Id T0603701034 Action Type: Date: Action: RESPONSE 2006-07-15 00:00:00 Remedial Progress Report

T0603701034 RESPONSE 2003-01-15 00:00:00 Monitoring Report - Quarterly Action Type: Date: Action:

T0603701034 RESPONSE 2002-07-15 00:00:00 Monitoring Report - Quarterly Global Id: Action Type: Date: Action:

MAP FINDINGS

Map ID Direction EDR ID Number EPA ID Number

CHEVRON STATION 97795 (Continued)

2007-04-15 00:00:00 Monitoring Report - Quarterly Date: Action:

T0603701034 ENFORCEMENT 2004-01-20 00:00:00 Staff Letter Global Id: Action Type: Date: Action:

T0603701034 ENFORCEMEN 2002-06-25 00:0 Staff Letter Global Id: Action Type Date: Action:

T0603701034 ENFORCEMENT 2010-08-04 00:00:00 Staff Letter

T0603701034 RESPONSE 2008-10-15 00:00:00 Monitoring Report - Quarterly Global Id: Action Type Date: Action:

T0603701034 RESPONSE 2008-01-15 00:00:00 Global Id: Action Type Date: Action: Monitoring Report - Quarterly

Global Id: T0603701034 Action Type Date: Action: RESPONSE 2010-10-15 00:00:00 Interim Remedial Action Plan

Global Id: Action Type: Date: Action: T0603701034 RESPONSE 2011-01-15 00:00:00 Monitoring Report - Semi-Annually

Global Id T0603701034 RESPONSE 2007-04-15 00:00:00 Remedial Progress Report Date: Action:

Global Id: T0603701034 RESPONSE 2006-04-15 00:00:00 Remedial Progress Repor Action Type: Date: Action:

T0603701034 RESPONSE 2007-01-15 00:00:00 Remedial Progress Report Global Id: Global Id:

T0603701034 REMEDIATION 1950-01-01 00:00:00 Soil Vapor Extraction w/Catalytic Oxidation Action Type Date:

TC3139641.1s Page 347 of 351

TC3139641.1s Page 349 of 351

MAP FINDINGS Map ID EDR ID Number Distance (ft.)Site Database(s) EPA ID Number CHEVRON STATION 97795 (Continued) Global Id: Action Type: T0603701034 RESPONSE 2007-10-15 00:00:00 Monitoring Report - Quarterly Date: Action: T0603701034 Global Id RESPONSE 2010-01-15 00:00:00 Remedial Progress Report Action Type: Date: Action: Global Id: Action Type: Date: Action:

T0603701034 RESPONSE 2004-01-15 00:00:00 Monitoring Report - C RESPONSE 2010-09-20 00:00:00 Soil and Water Invest ation Workplan

Action Type: Date: Action: T0603701034 RESPONSE 2002-07-15 00:00:00 Remedial Progress Report Global Id: Action Type: Date: Action:

LUST REG 4: Region: Regional Board: County: facid: Status: Status: Remediation P
Substance Cuantity: Gasoline
Substance Quantity: Not reported
Local Case No: Not reported
Case Type: Groundwater
Abatement Method Used at the Site:
Global ID: Not reported
Staff: MSH
Local Agency: 18050 Remove Free Product

Action Type: Date: Action:

aff: ocal Agency: LA CIENEGA

Local Agency: 19050
Cross Street: LA CIENEGA
Enforcement Type: SEL
Date Leak Biscovered: 95/1987
Date Leak First Reported:
Date Leak First Reported: 10/14/1987
Date Case Institution Began: Not reported
Date Leak Reported: Not reported
Date Leak Stopped: 50/1987
Date Case Last Changed or Database:
How Leak Biscover: Not reported

93 ORPHAN SUMMARY Site Name Zip Datab 2 MILES OFF SHORE OF LAX LAX INTERNATIONAL AIRPORT LAX INTERNATIONAL AIRPORT LAX LAX 90245 ERNS HMIRS HMIRS ERNS HMIRS 2 MILES OFF SHORE OF LAX 9900 LAX FUEL ROAD 9900 LAX FUEL ROAD 9900 LAX FUEL ROAD 9900 LAX FUEL ROAD 9900 LAXFUEL RD 9900 LAXFUEL RD 9900 LAXFUEL RD 9900 LAXFUEL RD ERNS ERNS ERNS ERNS HIST CORTESE SHELL LAX FACILITY 1 ONE WORLD

TC3139641.1s Page 1 of 1

MAP FINDINGS

9/15/1987

Map ID Direction

EDR ID Number Database(s) EPA ID Number

1000686528

TC3139641.1s Page 350 of 351

CHEVRON STATION 97795 (Continued)

4445.1520555006107719695860307 Tank

EVRON STATION 97795 (Continued)

Cause of Leak: UNK
Leak Source: Tank
Operator: MILLER, MIKE
Water System: Not reported
Well Name: Not reported
Approx. Dist To Production Well (II): 4445.1520556
Source of Cleanup Funding: Tank
Preliminary Site Assessment Workplan Submitted: 91/51987
Preliminary Site Assessment Began: 4252000
Remediation Plan Submitted: 1/20/2004
Remediation Mark Submitted: 1/20/2004
Remediation Plan Submitted: 1/20/2004
Remediation Plan Submitted: 1/20/2004
Remediation Plan Submitted: 1/20/2004
Remediation Plan Submitted: 1/20/2004
Remediation Toda Submitted: 1/20/2004
Remediation Plans Submitted: 1/20/2004
Remediation Plans Submitted: 1/20/2004
Remediation Plans Submitted: 1/20/2004
Remediation Plans Submitted: 1/20/2004
Remediation Toda Submitted: 1/20/2004
Remediation Plans Submitted: 1/20/2004
Remediation Plans

Not reported Not reported Not reported Not reported Not reported Y. M. TUAN P.O. BOX 2292 LUST 33.9307627 / -1 Organization: Owner Contact: Responsible Party: RP Address: Lat/Long: Lat/Long: Local Agency Staff: Beneficial Use: Priority: Cleanup Fund Id: Suspended:

Not reported
FF AND GW MONITORING RPT; FREE PRODUCT WAS PRESENT IN UPGRADIENT
WELLS (MW-47.9) 2 OFFSITE WELLS (MW-16 & MW-17) INSTALLED IN 8/98;
12/800 GW MON WELL INSTALL LTR. RPT; 12/27/00 4TH QTR GW MON RPT
2000; 4/11/01 1ST QTR Assigned Name: Summary:

GOVERNMENT RECORDS SEARCHED / DATA CURRENCY TRACKING

To maintain currency of the following federal and state databases, EDR contacts the appropriate governmental agency on a monthly or quarterly basis, as required.

Number of Days to Update: Provides confirmation that EDR is reporting records that have been updated within 90 days from the date the government agency made the information available to the public.

FEDERAL RECORDS

NPL: National Priority List
National Priorities List (Superfund), The NPL is a subset of CERCLIS and identifies over 1,200 sites for priority
cleanup under the Superfund Program. NPL sites may encompass relatively large areas. As such, EDR provides polygon
coverage for over 1,000 NPL site boundaries produced by EPA's Environmental Photographic Interpretation Center
(EPIC) and regional EPA offices.

Date of Government Version: 03/31/2011 Date Data Arrived at EDR: 04/13/2011 Date Made Active in Reports: 06/14/2011 Number of Days to Update: 62

Source: EPA Telephone: N/A Last EDR Contact: 07/12/2011 Next Scheduled EDR Contact: 10/24/2011 Data Release Frequency: Quarterly

NPL Site Boundaries

EPA's Environmental Photographic Interpretation Center (EPIC) Telephone: 202-564-7333

EPA Region 1 Telephone 617-918-1143

EPA Region 6 Telephone: 214-655-6659 EPA Region 3 Telephone 215-814-5418 EPA Region 7 Telephone: 913-551-7247 EPA Region 4 Telephone 404-562-8033 EPA Region 8 Telephone: 303-312-6774 EPA Region 5 Telephone 312-886-6686 EPA Region 9 Telephone: 415-947-4246

EPA Region 10 Telephone 206-553-8665

Proposed NPL: Proposed National Priority List Sites
A site that has been proposed for listing on the National Priorities List through the issuance of a proposed rule
in the Federal Register. EPA then accepts public comments on the site, responds to the comments, and places on
the NPL those sites that continue to meet the requirements for listing.

| Date of Government Version: 03/31/2011 | Source: EPA | Telephone: NA | Telep

NPL LIENS: Federal Superfund Liens

LICHO. - THURSH SUPERFURD LIBRS
Federal Superfurd Liens. Under the authority granted the USEPA by CERCLA of 1980, the USEPA has the authority
to file liens against real property in order to recover remedial action expenditures or when the property owner
received notification of potential labelity. USEPA compiles a listing of filed notices of Superfund Liens.

CLIS: Comprehensive Environmental Response, Compensation, and Liability Information System CERCLIS contains data on potentially hazardous waste sites that have been reprehend to the USEPA by states, municipalities, private companies and private persons, pursuant to Section 103 of the Comprehensive Environmental Response, Compensation, and Liability Act (CERCLIA, CERCLIS contains sites which are either proposed to or on the National Priorities List (NPL) and stitus which are in the screening and assessment phase for possible inclusion on the NPL.

Date of Government Version: 02/25/2011 Date Data Arrived at EDR: 03/01/2011 Date Made Active in Reports: 05/02/2011 Number of Days to Update: 62 Source: EPA Telephone: 703-412-9810 Last EDR Contact: 06/14/2011 Next Scheduled EDR Contact: 09/12/2011 Data Release Frequency: Quarterly

LIENS 2: CERCLA Lien Information

A Faderal CERCLA (Superfund) lien can exist by operation of law at any site or property at which EPA has spent
Superfund monies. These monies are spent to investigate and address releases and threatened releases of contan
CERCLIS provides information as to the identity of these sites and properties.

Date of Government Version: 02/01/2011 Source: Environmental Protection Agency
Date Data Arrived at EIR: 02/04/2011 Telephone: 202-64-6023
Date Made Active in Reports: 05/02/2011
Number of Days to Update: 87

Number of Days to Update: 87

Data Release Frequency: Varies

CORRACTS: Corrective Action Report
CORRACTS identifies hazardous waste handlers with RCRA corrective action activity.

Date of Government Version: 03/09/2011 Date Data Arrived at EDR: 03/15/2011 Date Made Active in Reports: 06/14/2011 Number of Days to Update: 91 Source: EPA Source: EPA
Telephone: 800-424-9346
Last EDR Contact: 05/16/2011
Next Scheduled EDR Contact: 08/2
Data Release Frequency: Quarterly . ns/29/2011

ERNS. Emergency Response Notification System
Emergency Response Notification System. ERNS records and stores information on reported releases of oil and hazardous substainces.

Date of Government Version: 04/05/2011
Date Data Arrived at EDR: 04/05/2011
Date Made Active in Reports: 06/14/2011
Number of Days to Update: 70

Source: National Response Center, United States Coast Guard Telephone: 202-267-2180 Last EDR Contact: 07/05/2011 Next Scheduled EDR Contact: 10/17/2011 Data Release Frequency: Annually

HMIRS: Hazardous Materials Information Reportin Hazardous Materials Incident Report System.

g System HMIRS contains hazardous material spill incidents reported to DOT.

Date of Government Version: 12/31/2010 Date Data Arrived at EDR: 01/05/2011 Date Made Active in Reports: 02/25/2011 Number of Days to Update: 51

Source: U.S. Department of Transportation Telephone: 202-366-4555 Last EDR Contact: 07/05/2011 Next Scheduled EDR Contact: 10/17/2011 Data Release Frequency: Annually

DOT OPS: Incident and Accident Data
Department of Transporation, Office of Pipeline Safety Incident and Accident data

Date of Government Version: 01/12/2011 Date Data Arrived at EDR: 02/11/2011 Date Data Arrived at EDR: 02/11/2011 Date Made Active in Reports: 05/02/2011 Number of Days to Update: 80

Source: Department of Transporation, Office of Pipeline Safety Telephone: 202-366-4595 Last EDR Contact: 08/09/2011 Next Scheduled EDR Contact: 11/21/2011 Data Release Frequency: Varies

TC3139641.1s Page GR-2

GOVERNMENT RECORDS SEARCHED / DATA CURRENCY TRACKING

ODI: Open Dump Inventory
An open dump is defined as a disposal facility that does not comply with one or more of the Part 257 or Part 258
Subtitle O Enteins.

Date of Government Version: 06/30/1985 Date Data Arrived at EDR: 08/09/2004 Date Made Active in Reports: 09/17/2004 Number of Days to Update: 39

Source: Environmental Protection Agency Telephone: 800-424-9346 Last EDR Contact: 06/09/2004 Next Scheduled EDR Contact: N/A Data Release Frequency: No Update Planned

BRS: Blennial Reporting System
The Blennial Reporting System is a national system administered by the EPA that collects data on the generation
and management of hazardous waste. BRS captures detailed data from two groups: Large Quantity Generators (LQG)
and Treatment, Storage, and Disposal Facilities.

Date of Government Version: 12/31/2009 Date Data Arrived at EDR: 03/01/2011 Date Made Active in Reports: 05/02/2011 Number of Days to Update: 62 Source: EPA/NTIS Telephone: 800-424-9346 Last EDR Contact: 05/27/2011 Next Scheduled EDR Contact: 09/12/2011 Data Release Frequency: Biennially

STATE AND LOCAL RECORDS

HIST CAL-SITES: Calsites Database
The Calsites database contains potential or confirmed hazardous substance release properties. In 1996, California
EPA reevaluated and significantly reduced the number of sites in the Calsites database. No longer updated by the
state agency. It has been replaced by ENVIROSTOR.

Date of Government Version: 08/08/2005 Date Data Arrived at EDR: 08/03/2006 Date Made Active in Reports: 08/24/2006 Number of Days to Update: 21 Source: Department of Toxic Substance Control Telephone: 916-323-3400 Last EDR Contact: 02/23/2009 Next Scheduled EDR Contact: 05/25/2009 Data Release Frequency: No Update Planned

SCH: School Property Evaluation Program
This category contains proposed and existing school sites that are being evaluated by DTSC for possible hazardous materials contamination. In some cases, these properties may be listed in the CalSites category depending on the level of threat to public health and safety or the environment they pose.

Date of Government Version: 06/15/2011 Date Data Arrived at EDR: 06/16/2011 Date Made Active in Reports: 07/15/2011 Number of Days to Update: 29

Source: Department of Toxic Substances Control Telephone: 916-323-3400
Last EDR Contact: 08/09/2011
Next Scheduled EDR Contact: 11/21/2011
Data Release Frequency: Quarterly

TOXIC PITS: Toxic Pits Cleanup Act Sites
Toxic PITS Cleanup Act Sites. TOXIC PITS identifies sites suspected of containing hazardous substances where cleanup
has not yet been completed.

Date of Government Version: 07/01/1995 Date Data Arrived at EDR: 08/30/1995 Date Made Active in Reports: 09/26/1995 Number of Days to Update: 27 Source: State Water Resources Control Board Telephone: 916-227-4364

Last EDR Contact: 01/26/2009 Next Scheduled EDR Contact: 04/27, Data Release Frequency: No Update

WMUDS/SWAT: Waste Management Unit Database
Waste Management Unit Database System, WMUDS is used by the State Water Resources Control Board staff and the
Regional Water Cuality Control Boards for program tracking and inventory of waste management units. WMLDS is composed
of the following databases: Facility Information, Scheduled Inspections Information, Waste Management Unit Information, SWAT Program Information, SWAT Program Information, WWAT Report Summary Juliac Thatpler 15 (formerly Subchapter
15) Information, Chapter 15 Monitoring Parameters, TPCA Program Information, RCRA Program Information, Closure
Information, and Interested Parameters, TPCA Program Information, RCRA Program Information, Closure

TC3139641.1s Page GR-4

GOVERNMENT RECORDS SEARCHED / DATA CURRENCY TRACKING

BROWNFIELDS: A Listing of Brownfields Sites
Included in the listing are brownfields properties addresses by Cooperative Agreement Recipients and brownfields
properties addressed by Targeted Brownfields Assessments. Targeted Brownfields Assessments-EPA's Targeted Br
Assessments (TBA) program is designed to help states, tribes, and municipalities—especially those without EPA
Brownfields Assessment Demonstration Pilots—miniture the uncertainties of contamination often associated with
brownfields. Under the TBA program, EPA provides furning and/or technical assistance for environmental assessment
brownfields sites throughout the country. Targeted Brownfields Assessments supplement and work with other office
under EPA's Brownfields initiative to promote cleanup and redevelopment of brownfields. Cooperative Agreement
Encipients-States, political subdivisions, tertriories, and Indian threbs become Brownfields Cleanup Revolving
Loan Fund (BCRLF) cooperative agreement recipients when they enter into BCRLF cooperative agreements with
U.S. EPA. EPA selects BCRLF cooperative agreement recipients based on a proposal and application process. BCR
cooperative agreement recipients must use EPA funds provided through BCRLF cooperative agreement for specific
brownfields-related cleanup activities. brownfields-related cleanup activities.

Date of Government Version: 03/29/2011 Date Data Arrived at EDR: 03/29/2011 Date Made Active in Reports: 06/14/2011 Number of Days to Update: 77

Source: Environmental Protection Agency Telephone: 202-566-2777 Last EDR Contact: 06/27/2011 Next Scheduled EDR Contact: 10/10/2011 Data Release Frequency: Semi-Annually

FUDS: Formerly Used Defense Sites

The listing includes locations of Formerly Used Defense Sites properties where the US Army Corps of Engineers is actively working or will take necessary cleanup actions.

Date of Government Version: 12/31/2009 Date Data Arrived at EDR: 08/12/2010 Date Made Active in Reports: 12/02/2010 Number of Days to Update: 112

Source: U.S. Army Corps of Engineers Telephone: 202-528-4285 Last EDR Contact: 06/14/2011 Next Scheduled EDR Contact: 09/26/2011 Data Release Frequency: Varies

CONSENT: Superfund (CERCLA) Consent Decrees
Major legal settlements that establish responsibility and standards for cleanup at NPL (Supperiodically by United States District Courts after settlement by parties to litigation matters. esponsibility and standards for cleanup at NPL (Superfund) sites. Released

Date of Government Version: 12/31/2010
Date Data Arrived at EDR: 04/05/2011
Date Made Active in Reports: 06/14/2011
Number of Days to Update: 70 ter settlement by partment for laustice, Consent Decree Library Telephone: Varies Last EDR Contact: 07/01/2011
Next Scheduled EDR Contact: 10/17/2011
Data Release Frequency: Varies

UMTRA: Uranium Mill Tailings Site

NR-. Uranium one in italings sites

Uranium ore was mined by private companies for federal government use in national defense programs. When the mills shut down, large piles of the sand-like material (mill tailings) remain after uranium has been extracted from the ore. Levels of human exposure to radioactive materials from the piles are low, however, in some cases tailings were used as construction materials before the potential health hazards of the tailings were recognized.

Date of Government Version: 09/14/2010 Date Data Arrived at EDR: 10/21/2010
Date Data Arrived at EDR: 10/21/2010
Date Made Active in Reports: 01/28/2011
Number of Days to Update: 99

Source: Department of Energy Telephone: 505-845-0011 Last EDR Contact: 06/02/2011 Next Scheduled EDR Contact: 09/12/2011 Data Release Frequency: Varies

RIS REGION 9: Torres Martinez Reservation Illegal Dump Site Locations
A listing of illegal dump sites location on the Torres Martinez Indian Reservation located in eastern Riverside
County and northern Imperial County, California

Date of Government Version: 01/12/2009 Date Data Arrived at EDR: 05/07/2009 Date Made Active in Reports: 09/21/2009 Number of Days to Update: 137

Source: EPA, Region 9 Telephone: 415-947-4219 Last EDR Contact: 06/27/2011 Next Scheduled EDR Contact: 10/10/2011 Data Release Frequency: No Update Plan

GOVERNMENT RECORDS SEARCHED / DATA CURRENCY TRACKING

Date of Government Version: 04/01/2000 Date Data Arrived at EDR: 04/10/2000 Date Made Active in Reports: 05/10/2000 Number of Days to Update: 30

Source: State Water Resources Control Board Telephone: 916-227-4448 Last EDR Contact: 05/16/2011 Next Scheduled EDR Contact: 08/29/2011 Data Release Frequency: No Update Planned

TESE: "Cortese" Hazardous Waste & Substances Sites List

The sites for the list are designated by the State Water Resource Control Board (LUST), the Integrated Wastel Board (SWEAS), and the Department of Toxic Substances Control (Cal-Sites). This listing is no longer update by the state agency.

Date of Government Version: 07/01/2011 Date Data Arrived at EDR: 07/01/2011 Date Made Active in Reports: 07/15/2011 Number of Days to Update: 14 Source: CAL EPA/Office of Emergency Information Telephone: 916-323-3400 Last EDR Contact: 07/01/2011 Next Scheduled EDR Contact: 10/17/2011 Data Release Frequency: Quarterly

HIST CORTESE: Hazardous Waste & Substance Site List

The sites for the list are designated by the State Water Resource Control Board [LUST], the Integrated Waste Board [SWF/LS], and the Department of Toxic Substances Control [CALSITES].

Date of Government Version: 04/01/2001 Date Data Arrived at EDR: 01/22/2009 Date Made Active in Reports: 04/08/2009 Number of Days to Update: 76

Source: Department of Toxic Substances Control Telephone: 916-323-3400
Last EDR Contact: 0/1/22/2009
Next Scheduled EDR Contact: N/A
Data Release Frequency: No Update Planned

LUST: Geotracker's Leaking Underground Fuel Tank Report
Leaking Underground Storage Tank Incident Reports. LUST records contain an inventory of reported leaking underground
storage tank incidents. Not all states maintain these records, and the information stored varies by state. For
more information on a particular leaking underground storage tank sites, please contact the appropriate regulatory

Date of Government Version: 06/20/2011 Date Data Arrived at EDR: 06/21/2011 Date Made Active in Reports: 07/08/2011 Number of Days to Update: 17

Source: State Water Resources Control Board Telephone: see region list Last EDR Contact: 06/21/2011 Next Scheduled EDR Contact: 10/03/2011 Data Release Frequency: Quarterly

LUST REG 1: Active Toxic Site Investigation
Del Norle, Humboldt, Lake, Mendocino, Modoc, Siskiyou, Sonoma, Trinity counties. For more current information,
please refer to the State Water Resources Control Board's LUST database.

Date of Government Version: 02/01/2001 Date Data Arrived at EDR: 02/28/2001 Date Made Active in Reports: 03/29/2001 Number of Days to Update: 29

Into Bears a LUS I database. Source: Callfornia Regional Water Quality Control Board North Coast (1) Telephone: 707-570-3769 Last EDR Contact: 0801/2011 Next Scheduled EDR Contact: 11/14/2011 Data Release Frequency: No Update Planned

LUST REG 2: Fuel Leak List Leaking Underground S

nd Storage Tank locations, Alameda, Contra Costa, Marin, Napa, San Francisco, San Mateo, Santa Clara, Solano, Sonoma counties.

Date of Government Version: 09/30/2004 Date Data Arrived at EDR: 10/20/2004 Date Made Active in Reports: 11/19/2004 Number of Days to Update: 30

Source: California Regional Water Quality Control Board San Francisco Bay Region (2) Telephone: 510-622-2433 Last EDR Contact: 06/20/2011 Next Scheduled EDR Contact: 09/05/2011 Data Release Frequency: Quarterly

TC3139641.1s Page GR-5 TC3139641.1s Page GR-3

LUST REG 3: Leaking Underground Storage Tank Database
Leaking Underground Storage Tank locations. Monterey, San Benito, San Luis Obispo, Santa Barbara, Santa Cruz counties.

Date of Government Version: 05/19/2003 Date Data Arrived at EDR: 05/19/2003 Date Made Active in Reports: 06/02/2003 Number of Days to Update: 14

Source: California Regional Water Quality Control Board Central Coast Region (3) Telephone: 805-542-4786 Last EDR Contact: 0718/2011 Next Scheduled EDR Contact: 1031/2011 Data Release Frequency: No Update Planned

LUST REG 9: Leaking Underground Storage Tank Report
Orange, Riverside, San Diego counties. For more current information, please refer to the State Water Resources
Cornell Board's LUST database.

Date of Government Version: 03/01/2001 Date Data Arrived at EDR: 04/23/2001 Date Made Active in Reports: 05/21/2001 Number of Days to Update: 28

Source: California Regional Water Quality Control Board San Diego Region (9) Telephone: 858-637-5595 Last EDR Contact: 06/27/2011

Next Scheduled EDR Contact: 10/10/2011 Data Release Frequency: No Update Plant

LUST REG 5: Leaking Underground Storage Tank Database
Leaking Underground Storage Tank locations. Alameda, Alpine, Amador, Butte, Colusa, Contra Costa, Calveras, El
Dorado, Fresno, Glann, Kem, Kings, Lake, Lassen, Madera, Mariposa, Merced, Modoc, Napa, Nevada, Placer, Plumas,
Sacramento, San Joaquin, Shasta, Solano, Stanislaus, Sutter, Tehama, Tulare, Tuolumne, Yolo, Yuba counties.

Date of Government Version: 07/01/2008 Date Data Arrived at EDR: 07/22/2008 Date Made Active in Reports: 07/31/2008 Number of Days to Update: 9 Source: California Regional Water Quality Control Board Central Valley Region (5) Telephone: 916-464-4834. Last EDR Contact 0701/2011 Next Scheduled EDR Contact: 10/17/2011 Data Release Frequency: Quarterly

LUST REG 6L: Leaking Underground Storage Tank Case Listing For more current information, please refer to the State Water Resources Control Board's LUST database.

Date of Government Version: 09/09/2003 Date Data Arrived at EDR: 09/10/2003 Source: California Regional Water Quality Control Board Lahontan Region (6) Telephone: 530-542-5572 Last EDR Contact: 06/13/2011 Next Scheduled EDR Contact: 09/26/2011 Data Release Frequency: No Update Planned Date Made Active in Reports: 10/07/2003 Number of Days to Update: 27

LUST REG 6V: Leaking Underground Storage Ta Leaking Underground Storage Tank location

k Case Listing Inyo, Kern, Los Angeles, Mono, San Bernardino counties.

Date of Government Version: 06/07/2005 Date Data Arrived at EDR: 06/07/2005 Date Made Active in Reports: 06/29/2005 Number of Days to Update: 22

Tripo, team, cos raigeas, maior, can benaturo contess.

Source: California Regional Water Quality Control Board Victorville Branch Office (6)
Telephone: 760-241-7365
Telephone: 760-241-7365
Telephone: 760-241-7365
Telephone: 760-241-7365
Telephone: 760-262011
Next Scheduled EDR Contact: 09/26/2011
Data Release Frequency: No Update Planned

LUST REG 7: Leaking Underground Storage Tank Case Listing
Leaking Underground Storage Tank locations. Imperial, Riverside, San Diego, Santa Barbara counties.

Date of Government Version: 02/26/2004 Date Data Arrived at EDR: 02/26/2004 Date Made Active in Reports: 03/24/2004 Number of Days to Update: 27

Source: California Regional Water Quality Control Board Colorado River Basin Region (7) Telephone: 760-776-8943 Last EDR Contact: 8001/2011 Next Scheduled EDR Contact: 11/14/2011 Data Reliasas Frequency: No Update Planned

LUST REG 8: Leaking Underground Storage Tanks rd Santa Ana Region (8). For more current information, please refer California Regional Water Quality Control Board Santa Ana to the State Water Resources Control Board's LUST databa

TC3139641.1s Page GR-6

GOVERNMENT RECORDS SEARCHED / DATA CURRENCY TRACKING

Date of Government Version: 11/17/2004 Date Data Arrived at EDR: 11/18/2004 Date Made Active in Reports: 01/04/2005 Number of Days to Update: 47

rce: Region Water Quality Control Board Los Angeles Region (4) Telephone: 213-576-6600 Last EDR Contact: 07/01/2011 Next Scheduled EDR Contact: 10/17/2011 Data Release Frequency: Varies

SLIC REG 5: Spills, Leaks, Investigation & Cleanup Cost Recovery Listing

The SLIC (Spills, Leaks, Investigations and Cleanup) program is designed to protect and restore water quality from spills, leaks, and similar discharges.

Date of Government Version: 04/01/2005 Date Data Arrived at EDR: 04/05/2005 Date Made Active in Reports: 04/21/2005 Number of Days to Update: 16 Source: Regional Water Quality Control Board Central Valley Region (5) Telephone: 916-464-3291 Last EDR Contact: 06/13/2011 Next Scheduled EDR Contact: 08/26/2011 Data Release Frequency: Semi-Annually

SLIC REG 6V: Spills, Leaks, Investigation & Cleanup Cost Recovery Listing
The SLIC (Spills, Leaks, Investigations and Cleanup) program is designed to protect and restore water quality from spills, leaks, and similar discharges.

Date of Government Version: 05/24/2005 Date Data Arrived at EDR: 05/25/2005 Date Made Active in Reports: 06/16/2005 Number of Days to Update: 22 Source: Regional Water Quality Control Board, Victorville Branch Telephone: 619-241-6583 Last EDR Contact: 05/16/2011 Next Scheduler EDR Contact: 08/29/2011 Data Release Frequency: Semi-Annually

nup) program is designed to protect and restore water quality

Date of Government Version: 09/07/2004 Date Data Arrived at EDR: 09/07/2004 Date Made Active in Reports: 10/12/2004 Number of Days to Update: 35

Source: California Regional Water Quality Control Board, Lahontan Region Telephone: 530-542-5574
Last EDR Contact: 05/16/2011
Next Scheduled EDR Contact: 08/29/2011
Data Release Frequency: No Update Plant

SLIC REG 7: SLIC List

The SLIC [Split, Leaks, Investigations and Cleanup) program is designed to protect and restore water quality from splits, leaks, and similar discharges.

Date of Government Version: 11/24/2004 Date Data Arrived at EDR: 11/29/2004 Date Made Active in Reports: 01/04/2005 Number of Days to Update: 36 Source: California Regional Quality Control Board, Colorado River Basin Region Telephone: 760-346-7491 Last EDR Contact: 0801/2011 Next Scheduled EDR Contact: 1/1/14/2011 Data Release Frequency: No Update Planned

SLIC REG 8: Spills, Leaks, Investigation & Cleanup Cost Recovery Listing The SLIC (Spills, Leaks, Investigations and Cleanup) program is designed to protect and restore water qu from spills, leaks, and similar discharges.

Date of Government Version: 04/03/2008 Date Data Arrived at EDR: 04/03/2008 Date Made Active in Reports: 04/14/2008 Number of Days to Update: 11

Source: California Region Water Quality Control Board Santa Ana Region (8) Telephone: 951-782-3298 Last EDR Contact: 06/13/2011 Next Scheduled EDR Contact: 09/13/2011 Data Release Frequency: Semi-Annually

SLIC REG 9: Spills, Leaks, Investigation & Cleanup Cost Recovery Listing
The SLIC (Spills, Leaks, Investigations and Cleanup) program is designed to protect and restore water quality from spills, leaks, and similar discharges.

TC3139641.1s Page GR-8

GOVERNMENT RECORDS SEARCHED / DATA CURRENCY TRACKING

Date of Government Version: 02/14/2005 Date Data Arrived at EDR: 02/15/2005 Date Made Active in Reports: 03/28/2005 Number of Days to Update: 41

Source: California Regional Water Quality Control Board Santa Ana Region (8) Telephone: 909-782-4496 Last EDR Contact 07/18/2011 Next Scheduled EDR Contact: 10/31/2011 Next Scheduled EDR Contact: 10/31/2011 Data Release Frequency: Varies

LUST REG 4: Underground Storage Tank Leak List Los Angeles, Ventura counties. For more curre Board's LUST database.

ont information, please refer to the State Water Resources Control

Date of Government Version: 09/07/2004 Date Data Arrived at EDR: 09/07/2004 Date Made Active in Reports: 10/12/2004 Number of Days to Update: 35

Source: California Regional Water Quality Control Board Los Angeles Region (4) Telephone: 213-576-6710 Last EDR Contact: 06/06/2011 Next Scheduled EDR Contact: 09/19/2011 Data Release Frequency: No Update Plan

SLIC: Statewide SLIC Cases
The SLIC (Spills, Leaks, investigations and Cleanup) program is designed to protect and restore water quality from spills, leaks, and similar discharges.

Date of Government Version: 06/20/2011 Date Data Arrived at EDR: 06/21/2011 Date Made Active in Reports: 07/08/2011 Number of Days to Update: 17

Source: State Water Resources Control Board Source: State Water Resources Control B Telephone: 866-480-1028 Last EDR Contact: 06/21/2011 Next Scheduled EDR Contact: 10/03/2011 Data Release Frequency: Varies

SLIC REG 1: Active Toxic Site Investigations
The SLIC (Spills, Leaks, Investigations and Cleanup) program is designed to protect and restore water quality from spills, leaks, and similar discharges.

Date of Government Version: 04/03/2003 Date Data Arrived at EDR: 04/07/2003 Date Made Active in Reports: 04/25/2003 Number of Days to Update: 18

Source: California Regional Water Quality Control Board, North Coast Region (1) Telephone: 707-576-2220 Last EDR Contact: 08/01/2011
Next Scheduled EDR Contact: 11/14/2011
Data Release Frequency: No Update Plan

SLIC REG 2: Spills, Leaks, Investigation & Cleanup Cost Recovery Listing
The SLIC (Spills, Leaks, Investigations and Cleanup) program is designed to protect and restore water quality
from spills, leaks, and similar discharges.

Date of Government Version: 09/30/2004 Date Data Arrived at EDR: 10/20/2004 Date Made Active in Reports: 11/19/2004 Number of Days to Update: 30

Source: Regional Water Quality Control Board San Francisco Bay Region (2) Telephone: 510-286-0457 Last EDR Contact 106/20/2011 Next Scheduled EDR Contact-09/05/2011 Data Release Frequency: Quarterly'

SLIC REG 3: Spills, Leaks, Investigation & Cleanup Cost Recovery Listing

The SLIC (Spills, Leaks, Investigations and Cleanup) program is designed to protect and restore water quality from spills, leaks, and similar discharges.

Date of Government Version: 05/18/2006 Date Data Arrived at EDR: 05/18/2006 Date Made Active in Reports: 06/15/2006 Number of Days to Update: 28

Source: California Regional Water Quality Control Board Central Coast Region (3) Telephone: 805-549-3147 Last EDR Contact: 0/18/2011 Next Scheduled EDR Contact: 10/31/2011 Data Release Frequency: Semi-Annually

SLIC REG 4: Spills, Leaks, Investigation & Cleanup Cost Recovery Listing
The SLIC (Spills, Leaks, Investigations and Cleanup) program is designed to protect and restore water quality
from spills, leaks, and similar discharges.

GOVERNMENT RECORDS SEARCHED / DATA CURRENCY TRACKING

Date of Government Version: 09/10/2007
Date Data Arrived at EDR: 09/11/2007
Date Made Active in Reports: 09/28/2007
Number of Days to Update: 17

Source: California Regional Water Quality Control Board San Diego Region (9) Telephone: 858-467-2980 Last EDR Contact 08/08/2011 Next Scheduled EDR Contact: 11/21/2011 Data Release Frequency: Annually

CHMIRS: California Hazardous Material Incident Re California Hazardous Material Incident Reportii incidents (accidental releases or spills).

tem. CHMIRS contains information on reported hazardous material

Source: Office of Emergency Services Telephone: 916-845-8400 Last EDR Contact: 08/01/2011 Next Scheduled EDR Contact: 11/14/2011 Data Release Frequency: Varies Date of Government Version: 12/31/2010 Date Data Arrived at EDR: 05/03/2011 Date Made Active in Reports: 06/15/2011 Number of Days to Update: 43

MCS: Military Cleanup Sites Listing
The State Water Resources Control Board and nine Regional Water Quality Control Boards partner with the Department
of Defense (DOI) through the Defense and State Memorandum of Agreement (DSMOA) to oversee the investigation
and remediation of water quality issues at military facilities.

Source: State Water Resources Control Board Telephone: 866-480-1028 Last EDR Contact: 06/21/2011 Next Scheduled EDR Contact: 10/03/2011 Data Release Frequency: Quarterly Date of Government Version: 06/20/2011 Date Data Arrived at EDR: 06/21/2011 Date Made Active in Reports: 07/08/2011 Number of Days to Update: 17

VCP: Voluntary Cleanup Program Properties

Contains but threat level properties with either confirmed or unconfirmed releases and the project proponents have request that DTSC oversee investigation and/or cleanup activities and have agreed to provide coverage for DTSC's costs.

Date of Government Version: 06/15/2011 Date Data Arrived at EDR: 06/16/2011 Date Made Active in Reports: 07/15/2011 Number of Days to Update: 29

Source: Department of Toxic Substances Control Telephone: 916-323-3400
Last EDR Contact: 08/09/2011
Next Scheduled EDR Contact: 11/21/2011
Data Release Frequency: Quarterly

PONSE: State Response Sites Identifies confirmed release sites where DTSC is involved in remediation, either in a lead or oversight capacity These confirmed release sites are generally high-priority and high potential risk.

Date of Government Version: 06/15/2011 Date Data Arrived at EDR: 06/16/2011 Date Made Active in Reports: 07/15/2011 Number of Days to Update: 29

I is involved in remediation, either in a lead or oversig igh-priority and high potential risk. Source: Department of Toxic Substances Control Telephone: 916-323-3400 Last EDR Contact: 08/09/2011 Next Scheduled EDR Contact: 11/21/2011

ENVIROSTOR: EnviroStor Database

The Department of Toxic Substances Control's (DTSC's) Site Mitigation and Brownfields Reuse Program's (SMBRP's)

EnviroStor database identifies sites that have known contamination or sites for which there may be reasons to investigate

further. The database includes the following site types: Federal Superfund sites (National Priorities List (NPL)):

State Response, including Military Facilities and States Superfund. Youthardy Cleanup, and School sites. EnviroStor

provides similar information to the information that was available in CalSites, and provides additional site information,

including, but not limited to, identification of formerly-contaminated properties that have been released for

reuse, properties where environmental deed restrictions have been recorded to prevent inappropriate land uses,

and risk characterization information that is used to assess potential impacts to public health and the environment

at contaminated sites.

Date of Government Version: 06/15/2011 Date Data Arrived at EDR: 06/16/2011 Date Made Active in Reports: 07/15/2011 Number of Days to Update: 29

Source: Department of Toxic Substances Control Telephone: 916-323-3400 Last EDR Contact: 08/09/2011 Next Scheduled EDR Contact: 11/21/2011 Data Release Frequency: Quarterly

TRIBAL RECORDS

INDIAN LUST R4: Leaking Underground Storage Tanks on Indian Land LUSTs on Indian land in Florida, Mississippi and North Carolina.

Date of Government Version: 03/03/2011 Date Data Arrived at EDR: 03/18/2011 Date Made Active in Reports: 05/02/2011 Number of Days to Update: 45

Source: EPA Region 4
Telephone: 404-562-8677
Last EDR Contact: 08/01/2011
Next Scheduled EDR Contact: 11/14/2011
Data Release Frequency: Semi-Annually

INDIAN LUST R7: Leaking Underground Storage Tanks on Indian Land LUSTs on Indian land in Iowa, Kansas, and Nebraska

Date of Government Version: 11/04/2009 Date Data Arrived at EDR: 05/04/2010 Date Made Active in Reports: 07/07/2010 Number of Days to Update: 64

Telephone: 913-551-7003 Last EDR Contact: 08/02/2011 Next Scheduled EDR Contact: 11/14/2011 Data Release Frequency: Varies

INDIAN LUST R1: Leaking Underground Storage Tanks on Indian Land A listing of leaking underground storage tank locations on Indian Land

Date of Government Version: 03/07/2011
Date Data Arrived at EDR: 05/20/2011
Date Made Active in Reports: 06/14/2011 Number of Days to Update: 25

Source: EPA Region 1
Telephone: 617-918-1313
Last EDR Contact: 08/02/2011
Next Scheduled EDR Contact: 11/14/2011
Data Release Frequency: Varies

INDIAN LUST R8: Leaking Underground Storage Tanks on Indian Land

LUSTs on Indian land in Colorado, Montana, North Dakota, South Dakota, Utah and Wyoming.

Date of Government Version: 05/16/2011
Date Data Arrived at EDR: 05/17/2011
Date Made Active in Reports: 06/14/2011
Number of Days to Update: 28

North Dearoid, Solari Dearoid, Santa 1, 2001.
Source: EPA Region 8
Telephone: 303-312-6271
Last EDR Contact: 08/01/2011
Next Scheduled EDR Contact: 11/14/2011
Data Release Frequency: Quarterly

INDIAN LUST R9: Leaking Underground Storage Tanks on Indian Land LUSTs on Indian land in Arizona, California, New Mexico and Neva

Date of Government Version: 01/31/2011
Date Date Arrived at EDR: 02/01/2011
Date Made Active in Reports: 03/21/2011
Number of Days to Update: 48

Source: Environmental Protection Agency Telephone: 415-972-3372 Last EDR Contact: 08/01/2011 Next Scheduled EDR Contact: 11/14/2011 Data Release Frequency: Quarterl

INDIAN LUST R10: Leaking Underground Storage Tanks on Indian Land LUSTs on Indian land in Alaska, Idaho, Oregon and Washington.

Date of Government Version: 05/17/2011
Date Data Arrived at EDR: 05/19/2011
Date Made Active in Reports: 06/14/2011
Number of Days to Update: 26

Source: EPA Region 10 Telephone: 206-553-2857 Last EDR Contact: 08/01/2011 Next Scheduled EDR Contact: 11/14/2011 Data Release Frequency: Quarterly

TC3139641.1s Page GR-10

GOVERNMENT RECORDS SEARCHED / DATA CURRENCY TRACKING

Local Oversite Facilities

A listing of leaking underground storage tank sites located in San Francisco county.

Date of Government Version: 09/19/2008
Date Data Arrived at EDR: 09/19/2008
Date Made Active in Reports: 09/29/2008
Number of Days to Update: 10

Source: Department of Public Health San Francisco County Telephone: 415-252-3920 Last EDR Contact: 05/16/2011 Data Release Frequency: Quarterly

SAN MATEO COUNTY:

Fuel Leak List
A listing of leaking underground storage tank sites located in San Mateo county.

Source: San Mateo County Environmental Health Services Division

Date of Government Version: 06/20/2011 Date Data Arrived at EDR: 06/21/2011 Date Made Active in Reports: 07/15/2011 Number of Days to Update: 24 Telephone: 650-363-1921
Last EDR Contact: 06/20/2011
Next Scheduled EDR Contact: 09/05/2011
Data Release Frequency: Semi-Annually

LOP Listing
A listing of leaking underground storage tanks located in Santa Clara county.

Date of Government Version: 05/29/2009
Date Data Arrived at EDR: 06/01/2009
Date Data Arrived at EDR: 06/01/2009
Date Made Active in Reports: 06/15/2009
Number of Days to Update: 14
Next Scheduled EDR Contact: 09/19/2011 Data Release Frequency: Annually

SOLANO COUNTY:

Leaking Underground Storage Tanks
A listing of leaking underground storage tank sites located in Solano county

Date of Government Version: 66(98/2011 Source: Solano County) Department of Environmental Management Telephone: 707-784-6770 Date Date Airde Active in Reports: 07(98/2011 Sumber of Days to Update: 9 Next Scheduled EDR Contact: 06(20/20211 Data Kelease Frequency; Quarterly Data Kelease Frequency; Quarterly

Leaking Underground Storage Tank Sites
A listing of leaking underground storage tank sites located in Sonoma county

Date of Government Version: 04/05/2011
Date Data Arrived at EDR: 04/06/2011
Date Made Active in Reports: 05/12/2011 Number of Days to Update: 36

Source: Department of Health Services Telephone: 707-565-6565 Last EDR Contact: 07/05/2011 Next Scheduled EDR Contact: 10/17/2011 Data Release Frequency: Quarterly

VENTURA COUNTY:

TC3139641.1s Page GR-12

GOVERNMENT RECORDS SEARCHED / DATA CURRENCY TRACKING

Date of Government Version: 05/10/2011 Date Data Arrived at EDR: 05/11/2011 Date Made Active in Reports: 06/14/2011 Number of Days to Update: 34

Source: EPA Region 6
Telephone: 214-665-6597
Last EDR Contact: 08/01/2011
Next Scheduled EDR Contact: 11/14/2011
Data Release Frequency: Varies

INDIAN VCP R1: Voluntary Cleanup Priority Listing
A listing of voluntary cleanup priority sites located on Indian Land located in Region 1.

Date of Government Version: 02/25/2011 Date Data Arrived at EDR: 04/05/2011 Date Made Active in Reports: 06/14/2011 Number of Days to Update: 70

Source: EPA, Region 1 Source: EPA, Region 1 Telephone: 617-918-1102 Last EDR Contact: 07/05/2011 Next Scheduled EDR Contact: 10/17/2011 Data Release Frequency: Varies

INDIAN VCP R7: Voluntary Cleanup Priority Lisiting
A listing of voluntary cleanup priority sites located on Indian Land located in Region 7 Source: EPA, Region 7 Telephone: 913-551-7365

Date of Government Version: 03/20/2008 Date Data Arrived at EDR: 04/22/2008 Date Made Active in Reports: 05/19/2008 Number of Days to Update: 27

Telephone: 913-551-7365 Last EDR Contact: 04/20/2009 Next Scheduled EDR Contact: 07/20/2009 Data Release Frequency: Varies

COUNTY RECORDS

Sites With Reported Contamination

A listing of leaking underground storage tank sites located in Napa county.

A listing of leaking unoting/pours assistage usin, sees success in respectively.

Date of Government Version: 07/09/2008
Date Data Arrived at EDR: 07/09/2008
Date Data Arrived at EDR: 07/09/2008
Date Data Arrived in Reports: 07/31/2008
Number of Days to Update: 22

New York of Days to Update: 22

Data Release Frequency: No Update Planned

ORANGE COUNTY:

List of Underground Storage Tank Cleanups Orange County Underground Storage Tank Cleanups (LUST).

Offatge County Charles (1997)

Date of Government Version: 65(65(2011)

Date Data Arrived at EDR: 05(20)(2011)

Date Made Active in Reports: 06(15(2011)

Number of Days to Update: 26

Data Release Frequency: Quarterly

Data Release Frequency: Quarterly

RIVERSIDE COUNTY:
Listing of Underground Tank Cleanup Sites
Riverside County Underground Storage Tank Cleanup Sites (LUST).

Date of Government Version: 04/28/2011
Date Data Arrived at EDR: 04/28/2011
Date Made Active in Reports: 05/17/2011
Number of Days to Update: 19

Number of Days to Update: 19

Average Country C

SAN FRANCISCO COUNTY:

GOVERNMENT RECORDS SEARCHED / DATA CURRENCY TRACKING

Listing of Underground Tank Cleanup Sites
Ventura County Underground Storage Tank Cleanup Sites (LUST).

Date of Government Version: 05/29/2008

Date Data Arrived at EDR: 06/24/2008

Date Data Arrived at EDR: 06/24/2008

Date Made Active in Reports: 07/31/208

Number of Days to Update: 37

Bata Release Frequency. Quarterly

Data Release Frequency. Quarterly

Depending on the geographic area covered by this report, the data provided in these specially databases may or may not be complete. For example, the existence of wetlands information data in a specific report does not mean that all wetlands in the area covered by the report are included. Moreover, the absence of any reported wetlands information does not necessarily mean that wetlands do not exist in the area covered by the report.

Oli/Gas Pipelines: This data was obtained by EDR from the USGS in 1994. It is referred to by USGS as GeoData Digital Line Graphs from 1100,000-Scale Maps. It was extracted from the transportation category including some oil, but primarily gas pipelines.

Sensitive Receptors: There are individuals deemed sensitive receptors due to their fragile immune systems and special sensitivity to environmental discharges. These sensitive receptors typically include the elderly, the sick, and children. While the location of all sensitive receptors cannot be determined, EDR indicates those buildings and facilities - schools, daycares, hospitals, medical centers and nursing homes - where individuals who are sensitive receptors are likely to be located.

ARA Hospitals:
Source: American Hospital Association, Inc.
Talephone: 312-280-5991
The database includes a listing of hospitals based on the American Hospital Association's annual survey of hospitals.
Medical Centers: Provider of Services Listing
Source: Centers for Redecare & Medicaid Services
Source: Centers for Redecare & Medicaid Services
A listing of hospitals with Medicaire provider number, produced by Centers of Medicaire & Medicaid Services,
a federal agency within the U.S. Department of Health and Human Services.
Nursing Homes
Source: National Institutes of Health

a hose an agency mann are 0.5.

Nursing Homes

Source: National Institutes of Health

Telephone: 301-594-6248

Information on Medicare and Medicaid certified nursing homes in the United States.

Public Schools

Source: National Center for Education Statistics

Telephone: 202-592-7300

The National Center for Education Statistics 'primary database on elementary

and secondary public education in the United States. It is a comprehensive, arrural, national statistical

database of all public elementary and secondary schools and school districts, which contains data that are

commanhale across all states. comparable across all states.
rivate Schools

Source: National Center for Education Statistics
Telephone: 202-502-7300

I-sesprone: _ALS-QLZ-/3UU
The National Center for Education Statistics' primary database on private school locations in the United States.
Daycare Centers: Licensed Facilities
Source: Department of Social Services
Telephone: 916-657-4041

Flood Zone Data: This data, available in select counties across the country, was obtained by EDR in 2003 & 2011 from the Federal Emergency Management Agency (FEMA). Data depicts 100-year and 500-year flood zones as defined by FEMA.

NWI: National Wetlands Inventory. This data, available in select counties across the country, was obtained by EDR in 2002 and 2005 from the U.S. Fish and Wildlife Service.

STREET AND ADDRESS INFORMATION

2010 Tele Atlas North America, Inc. All rights reserved. This material is proprietary and the subject of copyright protection and other intellectual property rights owned by or licensed to Tele Atlas North America, Inc. The use of this material is subject

TC3139641.1s Page GR-14